# Consultation Draft Pilot Pentland Firth and Orkney Waters Marine Spatial Plan





# Pilot Pentland Firth and Orkney Waters Marine Spatial Plan

**Consultation Draft** 

Prepared by the Pilot Pentland Firth and Orkney Waters Working Group

marinescotland







© Crown copyright 2015



This publication is licensed under the terms of the Open Government Licence v3.0 except where otherwise stated. To view this licence, visit **nationalarchives. gov.uk/doc/open-government-licence/version/3** or write to the Information Policy Team, The National Archives, Kew, London TW9 4DU, or email: **psi@nationalarchives.gsi.gov.uk**.

Where we have identified any third party copyright information you will need to obtain permission from the copyright holders concerned.

This publication is available at www.gov.scot

Any enquiries regarding this publication should be sent to us at The Scottish Government St Andrew's House Edinburgh EH1 3DG

ISBN: 978-1-78544-133-2

Published by The Scottish Government, June 2015


Produced for The Scottish Government by APS Group Scotland, 21 Tennant Street, Edinburgh EH6 5NA DPPAS45226 (06/15)

# **Executive Summary**

A working group consisting of Marine Scotland, Orkney Islands Council and Highland Council have developed this pilot Pentland Firth and Orkney Waters Marine Spatial Plan. The Plan sets out an integrated planning policy framework to guide marine development, activities and management decisions, whilst ensuring the quality of the marine environment is protected. The marine environment is used for a wide variety of different purposes and this Plan aims to set out a coherent strategic vision, objectives and policies to further the achievement of sustainable development. This will include the protection and, where appropriate, enhancement of the marine environment within the Plan area. As a non-statutory Plan, it will complement and support existing ambitions and responsibilities rather than replace them.

The working group have undertaken this pilot to put in place a planning policy framework in advance of statutory regional marine planning. It is anticipated that this Marine Spatial Plan will establish a useful basis for the preparation of the two separate regional marine plans for Orkney and the North Coast Scottish Marine Regions. Through the process of producing this pilot Marine Spatial Plan for Pentland Firth and Orkney Waters, there have been many lessons learned. These will inform the preparation of future regional marine plans and the governance arrangements that could underpin Marine Planning Partnerships.

The status of the pilot Plan is that it will be used by the Marine Scotland Licensing Operations Team (MS-LOT) as a material consideration in the determination of marine licensing and section 36 consent applications within the Pentland Firth and Orkney Waters area (subject to approval by Scottish Ministers). There is potential for the final pilot Marine Spatial Plan to be adopted as planning policy advice or as supplementary guidance to the Orkney Local Development Plan and the Highland-wide Local Development Plan, as revised.



# **Table of Contents**

SECTION 1:	Introduction and Plan Vision	01
SECTION 2:	How to use the Plan	19
SECTION 3:	Legislative and Policy Context	30
SECTION 4:	General Policies	36
General Policy 1A:	Sustainable development	41
General Policy 1B:	Supporting sustainable social and economic benefits	46
General Policy 1C:	Safeguarding the marine ecosystem	50
General Policy 2:	The well-being, quality of life and amenity of coastal communities	53
General Policy 3:	Climate change	56
General Policy 4A:	Nature conservation designations	60
General Policy 4B:	Protected species	67
General Policy 4C:	Wider biodiversity	72
General Policy 4D:	Landscape and seascape	76
General Policy 4E:	Geodiversity	82
General Policy 5A:	Water environment	87
General Policy 5B:	Coastal processes and flooding	93
General Policy 6:	Historic environment	98
General Policy 7:	Integrating coastal and marine development	109
General Policy 8A:	Noise	114
General Policy 8B:	Waste and marine litter	119
General Policy 9:	Invasive non-native species	123
SECTION 5:	Sectoral Policies	127
Sectoral Policy 1:	Commercial fisheries	132
Sectoral Policy 2:	Aquaculture	141
Sectoral Policy 3:	Oil and gas	147
Sectoral Policy 4:	Renewable energy generation	153
Sectoral Policy 5:	Recreation, sport, leisure and tourism	160
Sectoral Policy 6:	Marine transport	167
Sectoral Policy 7:	Ports and harbours	171

# **Table of Contents**

Sectoral Policy 8:	Pipelines, electricity and telecommunications infrastructure	177
Sectoral Policy 9:	Marine aggregates	185
Sectoral Policy 10:	Defence	189
GLOSSARY		193
ANNEX 1:	List of Stakeholders	199
ANNEX 2:	Legislation, Policy and Plans	203

# **Section 1: Introduction and Plan Vision**

### **Purpose of this Marine Spatial Plan**

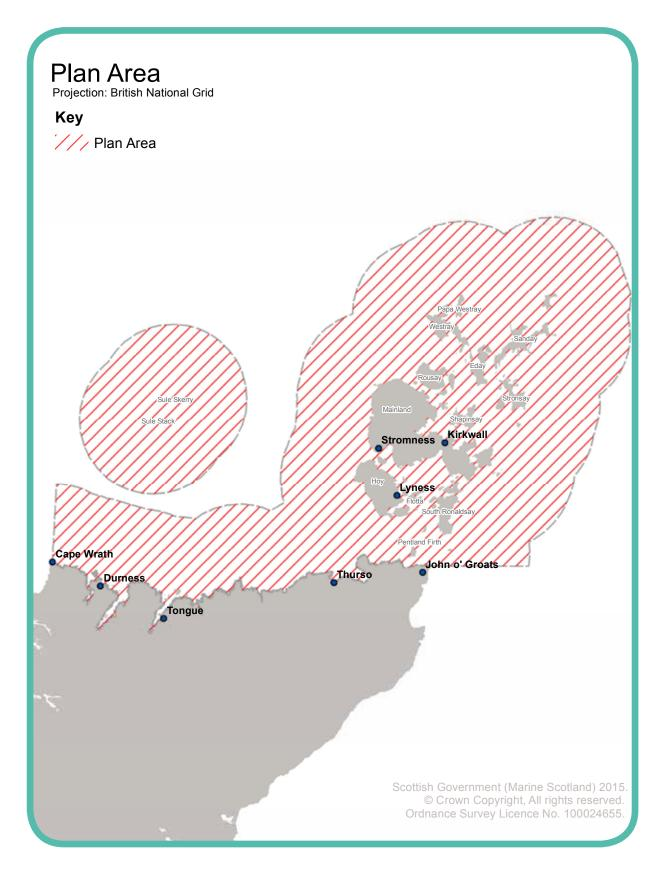
- 1 We are in an era of great change with regard to the use of the marine environment with many emerging opportunities to support the sustainable management of resources and sustainable economic growth. The pilot Pentland Firth and Orkney Waters Marine Spatial Plan (PFOW MSP) sets out an integrated planning policy framework to guide marine development, activities and management decisions, whilst ensuring the quality of the marine environment is protected.
- 2 It is essential that marine resources are appropriately managed if we are to realise the enormous potential for our seas to provide sustainable resources, jobs and wider economic benefits. Many activities such as commercial fishing, renewable energy, tourism, recreation, aquaculture, shipping, and oil and gas all contribute towards this diverse marine-based economy and these need to be properly managed to ensure these benefits are lasting and sustainable. This Marine Spatial Plan aims to balance the needs of these economic sectors and local communities, whilst protecting the environment on which they depend.
- 3 The main purposes of the pilot Plan are:
- to establish a coherent strategic vision, objectives and policies to further the achievement of sustainable development including the protection and, where appropriate, enhancement of the health of the Plan area
- to inform and guide the regulation, management and use of the area to which the Plan applies
- to provide reliable and robust information to support the Plan policies
- to guide the location of all marine uses and activities and ensure they occur in the most suitable and least sensitive areas
- to minimise conflicts of interest and encourage compatible uses
- to provide clarity and direction to users of the marine environment as to how it will be managed and regulated and the framework within which decisions will be taken
- to set out sustainable development objectives that respect environmental limits to ensure healthy and productive seas in the future
- to develop a policy framework that supports integrated marine and terrestrial planning and development

### The purpose of the pilot Marine Spatial Plan process

- 4 The marine spatial planning pilot in the Pentland Firth and Orkney Waters aims to put in place a planning policy framework in advance of statutory regional marine planning to support sustainable decision making on marine use and management. It is anticipated that this Marine Spatial Plan will establish a useful basis for the preparation of the two separate regional marine plans for Orkney and the North Coast Scottish Marine Regions. Through the process of producing this pilot Marine Spatial Plan for Pentland Firth and Orkney Waters, there have been many lessons learned. These will inform the preparation of future regional marine plans and the governance arrangements that could underpin Marine Planning Partnerships. The pilot has enabled the working group (see paragraph 26) to consider effective ways to:
- consult relevant stakeholders and communities to develop a strategic vision, objectives and plan policies
- where possible, streamline the processes for input from stakeholders to minimise unnecessary burden
- document the process of developing a pilot Marine Spatial Plan so that it can then be utilised by future marine spatial planners, i.e. to develop regional marine plans across Scotland
- consider appropriate governance arrangements and identify lessons learned to effectively deliver marine plans at the regional level. Governance arrangements for the pilot Plan are set out in the Pentland Firth and Orkney Waters Marine Spatial Plan Governance Paper
- 5 Following the preparation of the pilot Marine Spatial Plan, the working group plan to review the process, document the outcomes and disseminate the knowledge gained to inform other marine planning initiatives.

### Geographical coverage of this Marine Spatial Plan

6 The geographical extent of this Marine Spatial Plan comprises the territorial waters from mean high water springs out to 12 nautical miles. The Plan area includes the intertidal coastline of Orkney, Sule Skerry and Sule Stack, Stroma and the north coast of mainland Scotland from Duncansby Head along the Caithness and Sutherland coast to Cape Wrath (Map 1). This area encompasses the full extent of the Orkney and North Coast Scottish Marine Regions.



Map 1: Geographic coverage of the pilot Pentland Firth and Orkney Waters Marine Spatial Plan. The area combines the Scottish Marine Regions of Orkney and the North Coast.

### Spatial approach to the coastal zone

- 7 A coastal zone has not been geographically identified within this Marine Spatial Plan. For Orkney, the Orkney Local Development Plan (Adopted April 2014)¹ identifies a coastal zone. The revised Caithness and Sutherland Local Development Plan proposes to include elements on marine and coastal planning to ensure an integrated approach though it is not intended that the coastal zone will be identified.
- 8 Marine and terrestrial environmental assets, sensitivities and/or constraints (e.g. nature conservation designations, listed buildings, scheduled ancient monuments) have been spatially identified within this Plan. To avoid duplication, and to avoid plans becoming outdated and inconsistent with each other, as a general principle other terrestrial planning constraints, assets and receptors identified in neighbouring local development plan proposals maps, or in supplementary guidance, have not been mapped within this Plan. For example, coastal land use allocations (e.g. housing, business and industrial land) have not been spatially identified within this Plan. For these land allocations, reference to the relevant local development plan, associated supplementary guidance or development brief has been provided.
- 9 The location of existing coastal infrastructure (e.g. ports, harbours, slipways and coastal defences) has been identified in this Plan.

### Vision, guiding principles, aims and objectives

An overarching vision, set of guiding principles, aims and objectives establish the context for the preparation of the policies with this Plan. The Planning Issues and Options Consultation Paper<sup>2</sup> published in 2013, provided an opportunity for stakeholders to put forward their vision for the Plan area and to provide input into the development of the Plan's guiding principles, aims and objectives. The working group, in collaboration with the advisory group, have developed the following framework taking cognisance of stakeholder views and the wider legislative and policy context including the UK Marine Policy Statement<sup>3</sup> and the National Marine Plan<sup>4</sup>.

Orkney Local Development Plan (Adopted – April 2014) http://www.orkney.gov.uk/Service-Directory/O/ Orkney-Local-Development-Plan.htm

<sup>2</sup> Pilot Pentland Firth and Orkney Waters Marine Spatial Plan – Planning Issues and Options Consultation Paper http://www.gov.scot/Publications/2013/06/9672

<sup>3</sup> UK Marine Policy Statement https://www.gov.uk/government/publications/uk-marine-policy-statement

<sup>4</sup> Scotland's National Marine Plan http://www.gov.scot/Topics/marine/seamanagement/national

### Vision

Pentland Firth and Orkney Waters will be a clean, healthy, safe, attractive and productive marine and coastal environment that is rich in biodiversity and managed sustainably to support thriving and resilient local communities.

### **Guiding Principles**

- Sustainable development
- An ecosystems approach to the management of human activities, climate change adaptation and mitigation
- Multiple use of marine space, supporting coexistence of marine development and activities
- · Partnership working and stakeholder involvement

### Aims

To ensure sustainable use and management of the marine environment by providing a strategic planned approach that supports:

- sustainable licensing, consenting and management decisions in relation to development and activities in the Pentland Firth and Orkney Waters area
- marine developers in early identification of localities of most and least constraint
- environmental protection and, where appropriate, enhancement measures, to satisfy statutory requirements and policy commitments, and to provide identifiable socio-economic benefits for local communities and wider stakeholders

### **Objectives**

- 1. Support long-term productivity in the marine environment that provides benefits and prosperity for local communities and wider stakeholders.
- 2. Support the transition to a low carbon economy.
- Encourage a sustainable coexistence and synergies between existing and new marine activities and developments, to the mutual benefit of multiple stakeholders.
- 4. Provide reliable information on existing and proposed marine activities.
- 5. Promote best practice to manage and make use of natural resources within sustainable limits.
- 6. Within an ecosystem approach, protect and enhance the biological, chemical and physical functioning of the marine and coastal environment, the scenic quality and coastal character.
- 7. Promote an ecosystem based approach to the management of human activities to support the achievement of Good Environmental Status of marine and coastal waters under Marine Strategy Framework Directive.
- 8. Support the cultural and social wellbeing of local communities including the maintenance and enhancement of quality of life, and visual amenity in coastal areas.
- 9. Support management of the marine environment, marine development and infrastructure that mitigates and is resilient to the effects of climate change.
- 10. Support sustainable management of the coastal zone and inshore waters, including minimising and mitigation of cumulative impacts from marine developments.
- 11. Identify marine planning and/or governance related issues to inform the future regional marine planning process.
- 12. Pilot the development of an integrated marine planning policy framework for the future North Coast and Orkney Scottish Marine Regions.
- 13. Assist Plan users to navigate the complex legislative and policy framework more easily and effectively.
- Provide a clear strategic direction and greater certainty for prospective developers, investors and local communities in the Pentland Firth and Orkney Waters area.

### **Spatial Diagram**

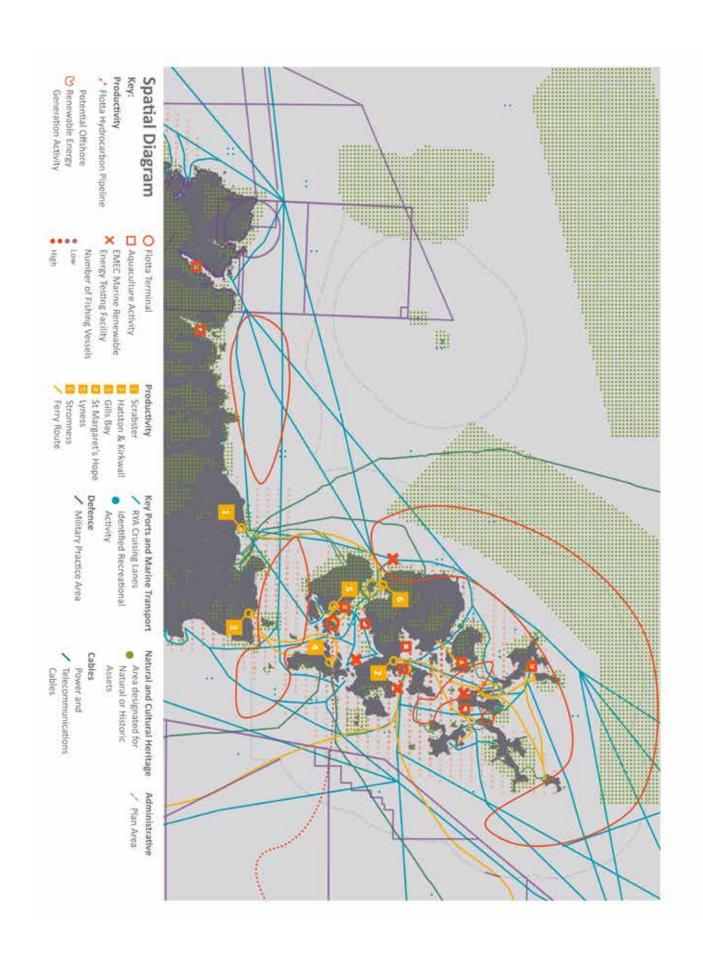
11 The spatial diagram (see next page) presents an indicative overview of key marine activities, infrastructure, natural and historic environment assets within the PFOW area. It should be noted that the spatial diagram is designed to give an overall impression of the complex patterns of use in the Plan area. The detailed data that underpins the spatial diagram is displayed in the general and sectoral policy maps in the Plan. The diagram shows that the use of the Plan area is highly complex with most areas being used by multiple users and for multiple uses. For accurate versions of these datasets please see National Marine Plan Interactive or the map accompanying the relevant policy within the Plan. Marine aggregates data is not displayed on this diagram as there is currently no commercial marine aggregate extraction activity in the Plan area and its inclusion on the diagram would have significantly reduced legibility.

### The PFOW marine environment

- 12 The waters of the Pentland Firth and around Orkney are rich in biodiversity, supporting a wide range of valuable and important habitats and species, many of which are considered rare and/or vulnerable. In addition to forming key elements of the quality of biodiversity in the PFOW and Scotland's seas, these species and habitats also provide essential environmental, social and economic benefits.
- The value of many marine and coastal habitats such as submerged reefs, maerl beds, sandbanks, salt marshes and dune systems is recognised through their designation at the European (e.g. EC Habitats Directive (92/42/EEC<sup>5</sup>) Special Areas of Conservation (SACs)) and national levels (e.g. Sites of Special Scientific Interest (SSSI). There are four SACs in Orkney (Sanday, Loch of Stenness, Stromness Heaths and coast, and Hoy) and three SACs on the north Caithness and Sutherland coast (Strathy coast, Invernaver, and Caithness and Sutherland Peatlands). These are designated for the protection of marine and coastal habitats, with 29 sites having coastal or marine biodiversity interests in Orkney and along the north Caithness and Sutherland coast receiving protection as Sites of Special Scientific Interest (SSSI). Furthermore, three Marine Protected Areas (MPAs) were designated in the PFOW in 2014 with biodiversity interests; North-west Orkney for sandeels; Wyre and Rousay Sounds for kelp and seaweed communities on sublittoral sediment and maerl beds; and Papa Westray for black guillemots.
- 14 Outwith these designations, some 27 seabed habitats are considered to be Priority Marine Features (PMF), including many that are considered to be characteristic of Scotland's marine environment<sup>6</sup>. These features, ranging from kelp beds and flame shell beds in coastal areas, to coldwater reefs and offshore deep sea muds in deeper seas, are considered to be of conservation importance.

<sup>5</sup> The Habitats Directive http://ec.europa.eu/environment/nature/legislation/habitatsdirective/index\_en.htm

<sup>6</sup> SNH (2014) Priority Marine Features in Scotland's Seas [online] available at: http://www.snh.gov.uk/protecting-scotlands-nature/priority-marine-features/priority-marine-features/



- The Pentland Firth and Orkney Waters are internationally renowned for their importance to many species ranging from seabirds and wintering waterfowl to a variety of marine mammals (e.g. cetaceans, seals) and other marine fauna (e.g. fish, elasmobranchs, etc.). The Caithness and Orkney coastlines are recognised for their importance in supporting extensive colonies of migratory and breeding seabirds such as Atlantic puffins, black-legged kittiwakes, Arctic skuas, Arctic terns, razorbills, northern fulmars, common guillemots, storm petrels, northern divers, Slavonian grebes and greater black-backed gulls. The importance of the Plan area for many bird species and populations is further reflected by the designation of 12 Special Protection Areas (SPAs) in coastal areas in Orkney and along the north Caithness and Sutherland coast.
- In addition to birdlife, the waters of the Plan area also support a wide range of fish species and marine mammals. The River Borgie and River Thurso SACs have been identified in recognition of the Atlantic salmon populations they support. Additionally, the PFOW are internationally recognised for their importance for seal populations in particular, demonstrated by the designation of a harbour seal conservation area surrounding Orkney, the presence of two SACs within Orkney Waters for breeding seal colonies (i.e. Faray and Holm of Faray for grey seals, and Sanday for harbour seals). Additionally, 19 cetacean species have been recorded in the PFOW since 1980, and of these, six species occur regularly (i.e. harbour porpoise, minke whale, white-beaked dolphin, Risso's dolphin, killer whale and bottlenose dolphin)<sup>7</sup>. Several, such as bottlenose dolphins and harbour seals, are also listed under Annex II of the Habitats Directive.
- 17 Marine habitats and species depend on a clean and healthy water environment and, in turn, water quality plays a crucial role for many industries including aquaculture, fishing and water recreation. The primary mechanism for monitoring and managing the quality of Scotland's waters is the Water Framework Directive (WFD)<sup>8</sup>. The PFOW area is largely classified as 'good' status under the WFD, the eastern portion of the Pentland Firth from Duncansby head southwards are of 'high' status. Several transitional waters in the PFOW, such as the Loch of Stenness, Long Ayre and Loch of Ayre in Orkney, amongst others, are also classified as being of 'high' status. The Marine Strategy Framework Directive (MSFD)<sup>9</sup> aims to ensure that priority is given to achieving or maintaining Good Environmental Status (GES) in the marine environment through adherence to targets, for which 'descriptors' of GES have been established.
- 18 A review of the Environmental Baseline for the Pentland Firth Orkney Waters area has been prepared to inform the preparation of the Marine Spatial Plan, and this is presented as part of the Sustainability Appraisal. The Sustainability Appraisal outlines the findings of a Strategic Environmental Assessment (SEA) and Socio-Economic Assessment on the draft Marine Spatial Plan and its policies. The Appraisal also presents the findings of work undertaken to meet obligations under the European Commission (EC) Habitats Regulations.

<sup>7</sup> SNH (2012) SNH Commissioned Report 419: Abundance and behaviour of cetaceans and basking sharks in the Pentland Firth and Orkney Waters [online] Available at: http://www.snh.gov.uk/publications-data-and-research/publications/search-the-catalogue/publication-detail/?id=1875

<sup>8</sup> The Water Framework Directive http://ec.europa.eu/environment/water-framework/index en.html

<sup>9</sup> The Marine Strategy Framework Directive http://ec.europa.eu/environment/marine/eu-coast-and-marine-policy/marine-strategy-framework-directive/index\_en.htm

### Social and economic activity

19 The Pentland Firth and Orkney Waters area supports a diverse marine economy including commercial fisheries, marine renewables, aquaculture, oil and gas, ferries, shipping, tourism and heritage. A Socio-Economic Baseline Review of the Pentland Firth and Orkney Waters area has been prepared to inform the preparation of this Marine Spatial Plan and is presented as part of the Sustainability Appraisal.

### **Pressures and impacts**

20 The use of coastal and marine resources within the Plan area has the potential to result in direct and cumulative effects on the environment and human activities. The Strategic Environmental Assessment (SEA) carried out in parallel with this Plan identifies the key environmental pressures to be addressed. In terms of pressures on human activities, while many activities are likely to be compatible, there is potential for displacement of some marine users due to increased competition for space. The following pressures identified in the SEA highlight some the key issues which the Plan policies aim to tackle:

### **Biodiversity**

- Potential for adverse effects on marine and coastal habitats and species from increased development in marine and/or coastal areas (e.g. disturbance, barrier effects, damage to, or loss of, habitats, pollution)
- Potential for cumulative or in-combination effects on biodiversity interests from increased use of coastal and marine environments (e.g. disturbance, barrier effects, damage to, or loss of, habitats)

### Climatic factors

- Climate change impacts on coastal areas are expected to include sea level change, exacerbating the effects of extreme waves and storm surges
- Climate change impacts on marine ecosystems can include changing ocean acidity, salinity, rising sea temperatures and rising sea levels
- Scotland has set targets and implemented actions for reducing greenhouse gas emissions across many sectors, including those for renewable energy generation, with the potential for increased spatial pressure on coastal and marine areas
- Climate change adaptation is likely to be required in response to the predicted effects on the coastal and marine environment, particularly in the minimisation of impacts and the potential loss of vulnerable species and habitats

### Population and human health

- Potential loss of amenity value of settlements, key routes and landscapes.
   Disturbance during construction works (e.g. noise)
- Potential for increased accident risk associated with greater use of the marine environment and installation of infrastructure (e.g. collisions)
- Potential for secondary effects on human health through impacts on water quality

### Landscape and seascape

- Sensitivity of coastal landscapes and communities to landscape and visual impacts from coastal and marine development as a result of their high landscape and seascape quality, natural character and wildness
- Potential for cumulative impacts from often incremental and increased onshore and offshore development on landscape/seascape character and scenic value
- Pressures on landscape/seascape in coastal areas from coastal erosion due to the expected effects of climate change and inappropriate development

### **Cultural heritage and historic environment**

- Inappropriate development has the potential to affect the setting of historic assets located in both coastal and marine areas
- Construction or infrastructure installation works have the potential for both direct and indirect impacts to historic assets located in coastal areas or on the seabed, either as direct damage to historic features or through seabed disturbance, or secondary effects such as changes to coastal processes and sediment dynamics

### Soil, marine geodiversity and coastal processes

Pressures from coastal erosion due to both natural effects, offshore or coastal development, and the expected effects of climate change have been widely identified

### **Material assets**

- Increased use of coastal and marine resources within the PFOW and the potential for cumulative effects from these activities
- While many activities are likely to be compatible, there may be the potential for displacement of some marine users from increased activity or the placement of infrastructure in marine or coastal areas

### Water

- Potential for contamination of the water environment from marine or coastal activities such as the use of anti-fouling paint, pollution from oil spillage and sewage, construction activities
- Potential for pollution of coastal waters resulting from activities on land, particularly agricultural activities and storm water runoff
- Potential for secondary impacts to coastal and marine industries such as inshore fisheries, tourism and aquaculture, amongst others
- Potential for secondary impacts to coastal and marine biodiversity, including impacts of marine litter and other marine activities

### Integration of marine and terrestrial planning

- 21 Marine plan boundaries extend up to mean high water springs and local development plan boundaries (i.e. terrestrial planning) extend to mean low water Springs, with the exception of marine aquaculture. There is therefore an overlap in the intertidal area. This overlap is intended to assist the integration of, and consistency between, both planning regimes.
- It is essential that strategic planning for marine and terrestrial areas is carried out in a consistent and integrated way. Marine and land use policies and guidance need to be consistent and mutually supportive, particularly when making provision for resources, development and infrastructure that encompass the land sea divide, e.g. for ports and harbours, grid connections and natural heritage designations. To achieve integration at the national level, local development plans should be consistent with the UK Marine Policy Statement and the marine plans for that area. Equally, marine plans should be consistent with local development plans and with national objectives for land use planning set out in Scottish Planning Policy<sup>10</sup> and the National Planning Framework<sup>11</sup>. This pilot Marine Spatial Plan has taken account of the requirements of the national planning policy framework.
- 23 At the regional level, the role of the Highland and Orkney Islands planning authorities in the preparation of this Plan has facilitated integration and consistency with the respective local development plans, particularly addressing a joined-up approach to development in the coastal zone. Representation from the Orkney Harbour Authority and Scrabster Harbour Trust on the advisory group has sought to facilitate an integrated approach to policies for ports and harbours. For further information about the relationship of this Marine Spatial Plan to the relevant local development plans refer to Section 3 *Legislative and Policy Context*.
- 24 Further guidance is available in the Draft Planning Circular *Planning Scotland's Seas: The relationship between the statutory land use planning system and marine planning and licensing*<sup>12</sup>. General Policy 7: *Integrating coastal and marine development* sets out guidance relating to development with marine and land based components.

### Governance arrangements for preparing the Plan

This pilot marine planning process has tested governance mechanisms to consider how Marine Planning Partnerships might operate in the future. The pilot Pentland Firth and Orkney Waters Marine Spatial Plan Governance Paper prepared in 2012 set out the governance arrangements for preparing the Plan which included the role of the working group, the advisory group and the linkages with decision making processes within the 'parent' organisations.

<sup>10</sup> Scottish Planning Policy http://www.gov.scot/Topics/Built-Environment/planning/Policy

<sup>11</sup> National Planning Framework 3 http://www.gov.scot/Topics/Built-Environment/planning/NPF3-SPP-Review/NPF3

<sup>12</sup> Draft Planning Circular http://www.gov.scot/Publications/2013/07/6666

### The working group

26 The preparation of the pilot Marine Spatial Plan has been led by Marine Scotland as part of a working group including Highland Council and Orkney Islands Council. Between 2008 and May 2012 the Marine Spatial Plan process was managed by Marine Scotland. The working group was created in May 2012, establishing a partnership approach to the delivery of the Plan between Marine Scotland and the local Councils. This approach enabled the pilot Marine Spatial Plan to be prepared in way that balances local and national issues, and has enabled more effective engagement with local stakeholders. This partnership arrangement between Marine Scotland and the local planning authorities has been a successful mechanism for developing marine planning policies that integrate with local land use planning policy.

### The advisory group

- To provide additional guidance, an advisory group was set up in January 2013. The advisory group has overseen the work of the working group and provided expertise and guidance on its outputs. The advisory group was established to ensure that the essential statutory requirements are addressed within the pilot Marine Spatial Plan and to provide high-level technical input across a broad range of expertise. The members of the advisory group were drawn from organisations with knowledge of the protection and enhancement of the Pentland Firth and Orkney Waters area and from those whose members use the area for commercial and recreational purposes.
- 28 The advisory group members are:
- Orkney Harbour Authority
- Scrabster Harbour Trust
- Scottish Natural Heritage
- Historic Scotland
- Scottish Environment Protection Agency
- Highland and Islands Enterprise
- Royal Yachting Association Scotland
- 29 The advisory group was not intended to represent every single interest in the Pentland Firth and Orkney Waters area. Specific sectoral, recreational and community interests, for example, were addressed through engagement and consultation with those stakeholders, including on a one-to-one basis as required.

### Stakeholder engagement and consultation

30 Input from a wide range of stakeholders is critical to the success of a Marine Spatial Plan. To this end, the Plan preparation process has been publicised at the various key development stages to seek engagement from a broad range of stakeholders.

31 The interests of local communities, the various commercial sectors, community and interest groups have been taken into account through focused discussions, stakeholder engagement events and consultation. The list of organisations and individuals that have been engaged in the making of this Plan are provided in Annex 1. The compilation of the stakeholder database commenced at the very beginning of the Plan-making process and was updated as new stakeholders came forward through each stage of the Plan's development.

### The Plan preparation process

32 The preparation process has followed, as closely as possible, the key steps set out in the Marine (Scotland) Act 2010 Schedule 1<sup>13</sup> for the preparation of a regional marine plan (see Table 1 and Figure 1). However, as this is not a statutory regional marine plan, the plan-making process could not follow all of these steps (e.g. undertaking an independent investigation) though many lessons have been learnt for the preparation of future regional marine plans by broadly adhering to the statutory plan-making process.

<sup>13</sup> Marine (Scotland) Act 2010 http://www.gov.scot/Topics/marine/seamanagement/marineact

Stage 2: Research (Ongoing) See website for full list of stage Stage 2 research 2 studies: Stage 1: Pentland Firth and Orkney Waters Marine Spatial Plan Framework and Regional Identification of information required to underpin the Plan Stage 3: Developing the Plan (2012-2015) **Final Pilot Pentland Firth and Orkney Waters** Recommendations on addressing knowledge gaps **Planning Issues and Options Consultation Consultation Analysis and Reports** Locational Guidance (2011) Marine Spatial Plan Plan Scheme **Draft Plan** Paper **Sustainability Appraisal** Socio-economic Baseline Strategic Environmental **Environmental Report Habitats Regulations Habitats Regulations Draft Environmental** Appraisal record **Post Adoption** (2013-2016) **Assessment** Statement **Appraisal** Scoping Report Review consultation throughout = Current Stage Local communities Public, private and Consultation voluntary sector **Advisory group** Working group stakeholders process with:

Figure 1: Illustration of the plan-making process. The table overleaf provides an explanation of the key stages.

### Table 1: Stages undertaken to develop this pilot Marine Spatial Plan.

# Stage 1: The Pentland Firth and Orkney Waters Marine Spatial Plan Framework (2011)

This document set out a high-level framework for the preparation of the pilot Marine Spatial Plan. It established a three-stage process to develop the pilot Marine Spatial Plan. Stage 1 was the framework itself and included a baseline review of existing relevant information, identification of gaps in that information and recommendations on how those gaps should be addressed.

### Stage 2: Research studies (ongoing)

Various research studies to support the policies in the Plan were undertaken to fill data gaps and ran in parallel with Stage 3 (see Figure 1). These studies can be viewed at the Scottish Government Pentland Firth and Orkney Waters webpage<sup>14</sup>.

Many of the Stage 2 studies commissioned were based on the original PFOW defined area that did not include the full north Sutherland coast. It is therefore recognised that subsequent regional marine plans may have to attempt to fill these data gaps.

### **Stage 3: Preparing the Marine Spatial Plan**

The following stages were undertaken and documents prepared and consulted on as appropriate:

**The Plan Scheme**<sup>15</sup> **2012:** this sets out the key stages for the preparation of this pilot Plan, the schedule for stakeholder engagement, consultation and identified the key stakeholders. The document performed the function of a Statement of Public Participation as detailed in the Marine (Scotland) Act 2010.

The Planning Issues and Options Consultation Paper<sup>16</sup> enabled early stakeholder engagement in the Plan preparation process. It performed a similar function to a 'Main Issues Report' used in the local development plan process. It set out the key issues and challenges facing the Pentland Firth and Orkney Waters area for consultation, based on an analysis of the characteristics of the area, the framework document and the available Stage 2 studies. It was considered important to undertake the Planning Issues and Options (PIOP) stage for the following key reasons:

- to facilitate early engagement so that stakeholders could help define the scope, objectives and policies of the Plan before a draft was deposited for consultation
- to test whether the working group had identified all the matters that should be addressed

<sup>14</sup> Pilot Pentland Firth and Orkney Marine Spatial Plan Stage 2 Studies http://www.gov.scot/Topics/ marine/ seamanagement/regional/pentlandorkney/two

<sup>15</sup> Pilot Pentland Firth and Orkney Waters Marine Spatial Plan – Plan Scheme 2012 http://www.gov.scot/ Publications/2012/11/4241

<sup>16</sup> Pilot Pentland Firth and Orkney Waters Marine Spatial Plan – Planning Issues and Options Consultation Paper http://www.gov.scot/Publications/2013/06/9672

 to explain the broad options for developing the Plan policies and seek views as to which of those options should be reflected in the draft pilot Pentland Firth and Orkney Waters Marine Spatial Plan

Stakeholder workshops, public drop-in sessions and individual meetings with stakeholders took place in July 2013 to discuss the document. The responses to this consultation are presented in the Consultation Analysis<sup>17</sup> and the Consultation Report<sup>18</sup>.

An Interactions Matrix used in the PIOP process to highlight potential interactions between development, activities and the environment, was a useful tool in identifying various sectoral and cross-cutting themes. However, as many activities are likely to have both positive and negative effects, however minor, it was clear that repeating the matrix in the draft Plan would not add anything of significant value and has therefore been omitted from the draft Plan.

### **Draft Pilot Pentland Firth and Orkney Waters Marine Spatial Plan**

This draft Plan has therefore been prepared from the information gathered at the previous stages, in consultation with a diverse range of stakeholders and taking the action points from the Consultation Report into account.

A Sustainability Appraisal (SA) was undertaken alongside the preparation of the draft Plan to consider the potential for social, economic and environmental effects of both the Plan and its reasonable alternatives. The SA included a Strategic Environmental Assessment (SEA) required under Directive 2001/42/EC and the Environmental Assessment (Scotland) Act 2005 (the 2005 Act), a Socio-economic Assessment and work undertaken to meet obligations under the EC Habitats Regulations. The Socio-economic Assessment component was informed by the Socio-economic Baseline detailed in an accompanying report. The Sustainability Appraisal process was undertaken alongside the Plan's development from an early stage in the process, building upon the work undertaken for the development of the Draft SEA Environmental Report for the PIOP. Together, the Draft Environmental Report and the Sustainability Appraisal have enabled decision-making in this process to be informed by relevant environmental and socio-economic information, and assisted in the development and refinement of the policies contained within the draft Plan whilst also ensuring that the relevant information has been included in the accompanying Regional Locational Guidance.

<sup>17</sup> Pilot Pentland Firth and Orkney Waters Marine Spatial Plan – Planning Issues and Options Consultation Paper – Consultation Analysis http://www.gov.scot/Publications/2013/12/6618

<sup>18</sup> Pilot Pentland Firth and Orkney Waters Marine Spatial Plan – Planning Issues and Options Consultation Paper – Consultation Report http://www.gov.scot/Publications/2014/04/5576

## Section 2: How to use the Plan

### Introduction

The pilot PFOW Marine Spatial Plan aims to guide regulators, developers, planners and marine users when making decisions that affect the coastal and marine environment and the diverse activities that take place within the Plan area. This section provides guidance on how the Plan can be used in decision-making by public authorities. Further guidance is provided to support government agencies when providing advice on licensing and consenting related matters, e.g. marine licensing advice, scoping opinions for environmental impact assessments. Guidance is also provided to support the use of the Plan by wider stakeholders including developers, local communities and non-governmental organisations.

### Status of the Plan

- 34 It is intended that the final pilot Marine Spatial Plan will be used by the Marine Scotland Licensing Operations Team (MS-LOT) as a material consideration in the determination of marine licensing and section 36 consent applications within the Pentland Firth and Orkney Waters area (subject to approval by Scottish Ministers).
- 35 There is potential for the final pilot Marine Spatial Plan to be adopted as planning policy advice or as supplementary guidance to the Orkney Local Development Plan and the Highland-wide Local Development Plan, as revised.
- 36 It is anticipated that other regulators will pay due regard to the final pilot Marine Spatial Plan when making authorisation and enforcement decisions relating to marine and coastal management, development and activities within the Plan area. As this is a non-statutory pilot Marine Spatial Plan, decisions regarding the status and use of this Marine Spatial Plan will rest with the relevant regulators.

### The limitations of the Plan

37 The pilot Plan will not provide decisions on proposed development and management. The Plan sets out the strategic vision, objectives, policies and relevant data to guide the relevant consenting bodies when making decisions on individual development proposals. It is intended that the pilot Plan will become one of a number of material considerations in the determination of consent applications. As the pilot Plan is non-statutory, marine planning decisions will not have to be made in accordance with the pilot Marine Spatial Plan as prescribed in the Marine (Scotland) Act 2010; rather it would be a key guidance document. As this pilot Plan is being developed during a period of evolving national policy and guidance, with new evidence becoming available continually, it should be viewed as part of an ongoing marine planning process.

### The spatial approach to the Plan

38 The general consensus expressed by stakeholders during the Planning Issues and Options consultation was that given the current state of knowledge of environmental impacts, technology development and marine activities/use, zoning of activities is not a realistic prospect in the short to medium term. The principle of supporting co-existence and compatibility between marine users was considered the preferred approach. For this reason, this Marine Spatial Plan does not identify areas for exclusive use for specific developments and/or activities. The Plan spatially identifies where existing activities are taking place and the location of natural, historic, economic and community resources. This approach aims to identify potential constraints, sensitivities and opportunities for future development and activities, to reduce potential conflict and support co-existence of multiple uses.

### Use of the policy framework and definition of policy terms

- 39 To implement the Plan's overall vision, aims and objectives, the Plan's policy framework consists of a suite of General Policies and Sectoral Polices. The General Policies are, in principle, applicable to all development and activities. The relevance of the General Policies to any given development and/or activity will vary depending on the particular circumstances including type, scale, location and any potential impacts. The Sectoral Policies are designed to support the sustainable development and management of specific sectors. It should be noted that all the policies in the Plan are afforded equal weight in decision-making and should be read in conjunction with each other. Furthermore, the Sectoral and General Policies should be considered alongside the relevant legislation, policies and plans set out in Section 3 and Annex 2.
- The General and Sectoral Policies were identified through a process of stakeholder engagement undertaken as part of the Planning Issues and Options consultation stage.
- To provide clarity and consistency on the terminology used within the General and Sectoral Policies the following definitions are provided:
- **Development(s)** are defined as a use or construction that requires a specific form of statutory consent from a competent authority to utilise a defined area. This can include new developments or alterations, extensions or changes in material use to existing developments that require a statutory consent.
- **Activities** are defined as a current or future use that is covered by a public right of use (e.g. navigation, rights of access) and/or does not require a specific statutory consent from a competent authority to utilise a defined area. The term activities also includes any other legitimate use that is not specifically addressed by a public right, e.g. recreational activities such as surfing, open water swimming etc.
- Marine users refers to the broad range of legitimate users of the marine environment for purposes such as, but not limited to, recreation, fishing, shipping, passenger transport and other economic activities.

# How to use the Plan's Spatial Information and National Marine Plan Interactive

- The Marine Spatial Plan policies are supported by relevant spatial information presented in associated maps within the each of the policy sections. Further to this, the Plan's spatial information can be accessed on National Marine Plan Interactive (NMPi)<sup>19</sup> allowing users to overlay data to build up a more sophisticated picture of marine development, infrastructure, activities and resources.
- Data layers contained within the Plan can be found in the 'North Coast and Orkney' section of the data layers control. The data contained within this folder are archived copies of the maps included in the Plan. As such these data will not be updated and represent the use of the Plan area at the time of publication.
- 44 A webpage will be produced that organises each of the data layers included in the Plan into the relevant policies. This will aid in locating specific data layers. For more information on how to use National Marine Plan interactive please use the in-system help menu.

### Implementing the Plan

45 One of the key mechanisms for delivering the vision, objectives and policies of this Plan will be the decisions made by a range of public authorities relating to the management and development in the PFOW marine area. The Plan aims to promote consistent decision-making via the implementation of the General and Sectoral Policies to achieve sustainable development and management. The following text sets out a summary of the main licensing and consenting requirements that developers need to consider. This is not intended to be an exhaustive list of the licensing and consenting requirements for all developments and activities.

### Licensing and consents

### Marine Licence

- The Marine (Scotland) Act 2010 and the UK Marine and Coastal Access Act 2009<sup>20</sup> provides the statutory framework for marine management. The Marine (Scotland) Act 2010 legislates for marine planning and licensing and conservation activities in Scottish territorial waters (0-12 nautical miles). The UK Act provides executive devolution to Scottish Ministers for marine planning, licensing and conservation powers in the offshore region (12-200 nautical miles).
- 47 The provisions of the Acts and executive devolution of some reserved functions mean that Marine Scotland is the appropriate authority for licensing most developments and activities in Scotland's marine environment. Exceptions include most activities relating to oil and gas, defence and shipping, which remain reserved by the UK Government and aquaculture development which is determined by local planning authorities.

<sup>19</sup> http://marinescotland.atkinsgeospatial.com/nmpi/?region=NC

<sup>20</sup> UK Marine and Coastal Access Act 2009 www.legislation.gov.uk/ukpga/2009/23/contents

- 48 The Acts introduced a streamlined marine licensing system with accompanying enforcement powers. The marine licence supersedes the former Food and Environmental Protection Act 1985<sup>21</sup> (FEPA) licence and Coast Protection Act 1949<sup>22</sup> (CPA) consents and makes Scottish Ministers responsible for issuing new marine licences in the Scottish inshore and offshore waters.
- 49 A marine licence from Scottish Ministers is required if any person intends to do any of the following from a vehicle, vessel and other structure in Scottish Waters (from mean high water springs out to 12 nautical miles under the Marine (Scotland) Act 2010 and 12-200 nautical miles through devolved powers from the Marine and Coastal Access Act 2009):
- deposit any substance or object in the sea or on or under the seabed
- construct, alter or improve works on or over the sea or on or under the seabed
- remove substances or objects from the seabed
- dredging (including plough, agitation, side-casting and water injection dredging)
- 50 Certain activities are specifically exempted from licensing by Order, for example maintenance of ports and harbours (if carried out for, or on behalf of, a Harbour Authority within the area of the existing works) and coastal defences (for, or on behalf of, a local authority), as are certain activities required for safety and in emergency situations. Fishing is also exempt from marine licensing as it has its own regime.
- 51 For aguaculture development, planning is under the control of the Town and Country Planning regime (see below). Marine farms for fish and shellfish require a marine licence for navigational purposes if they involve the creation, alteration or maintenance of artificial reefs or, if their installation causes, or is likely to cause. obstruction to danger of navigation. Marine Scotland considers that all fish and shellfish farms have the potential to cause navigational obstruction and so all fish and shellfish farms should be covered by a valid marine licence. Discharge of chemotherapeutant from wellboats also requires a marine licence.

### Marine Licence – Public Pre-Application Consultation (PAC)

The Marine Licensing (Pre-application Consultation) (Scotland) Regulations 2013<sup>23</sup> came into force on 6 April 2014. The Regulations require applicants for certain activities in the Scottish Inshore Region to carry out a public pre-application consultation. Applications affected will include those activities covered by the Marine (Scotland) Act 2010 with the potential to have significant impacts upon the environment, local communities and other legitimate uses of the sea. The purpose of these new requirements is to allow local communities, environmental groups and other interested parties to comment upon proposed marine developments at an early stage, before an application is submitted to MS-LOT.

<sup>21</sup> Food and Environmental Protection Act 1985 www.legislation.gov.uk/ukpga/1985/48

<sup>22</sup> Coast Protection Act 1949 www.legislation.gov.uk/ukpga/Geo6/12-13-14/74

<sup>23</sup> Marine Licensing (Pre-application Consultation) (Scotland) Regulations 2013 www.legislation.gov.uk/ ssi/2013/286/regulation/5/made

- 53 The prescribed classes of activities affected are:
- submarine cables over 1853 metres (approx. 1 nautical mile) in length and where the intertidal boundary is crossed
- reclaiming land, where the area exceeds 10,000 square metres
- any bridge, causeway or walkway, including pontoons, over 50 metres in length
- construction works or alterations (other than for a renewable energy structure or fish farms) (does not apply) exceeding 1000 square metres
- renewable energy structure, or alteration or improvement, where the total area in which the structure is to be located exceeds 10,000 square metres
- On the submission of suitable supporting evidence, a prospective applicant for a marine licence may request a 'pre-application consultation statement' from MS-LOT, confirming whether the marine licensable activity in question is subject to the public pre-application consultation procedure. MS-LOT will provide a pre-application statement within three weeks of receiving the required information. Further information is provided in the Marine Scotland Guidance on Marine Licensable Activities subject to Pre-Application Consultation<sup>24</sup>.

### Section 36 Consent (s36)

- 55 Section 36 consent under the Electricity Act 1989<sup>25</sup> is administered by MS-LOT on behalf of Scottish Ministers. Section 36 consent is required to construct, extend or operate generating stations above 1MW capacity inshore (from 0-12 nautical miles) and above 50MW offshore (12-200 nautical miles). Applicants are required to obtain the consent of Scottish Ministers which, as with marine licences, can be granted with conditions to ensure full compliance with all relevant legislation. Section 35 of the Marine (Scotland) Act 2010 Act allows for section 36 electricity consents and marine licences to be considered together. Marine developments with a capacity of 1MW or less do not require section 36 consent, in these cases, a marine licence is required from MS-LOT.
- Planning permission will, in most cases, be required for certain onshore development associated with marine electricity generation (e.g. substations, control buildings, compounds), which are above mean low water springs. A statutory provision in the Growth and Infrastructure Act 2013<sup>26</sup>, amending s57 of the Town and Country Planning (Scotland) Act 1997<sup>27</sup>, allows Scottish Ministers to direct that planning permission is deemed to be granted for the ancillary onshore components and related onshore infrastructure for a marine based electricity generating station consented under section 36. This allows for a single application process consented by Marine Scotland. Developers can still choose whether to make a separate

<sup>24</sup> Marine Scotland Guidance on Marine Licensable Activities subject to Pre-Application Consultation www.gov.scot/Topics/marine/Licensing/marine/guidance/preappconsult

<sup>25</sup> Electricity Act 1989 www.legislation.gov.uk/ukpga/1989/29/contents

<sup>26</sup> Growth and Infrastructure Act 2013 www.legislation.gov.uk/ukpga/2013/27/contents/enacted

<sup>27</sup> Town and Country Planning (Scotland) Act 1997 http://www.legislation.gov.uk/ukpga/1997/8/contents

planning application for onshore components of a development and should seek early pre-application consultation with MS-LOT and the planning authority to consider the appropriate consenting process.

Reserved matters such as defence and oil and gas exploration are licensed by the Department of Energy and Climate Change (DECC) on behalf of the Secretary of State and DECC should be consulted when requiring a marine licence for any of these reserved activities.

### Department for Energy and Climate Change (DECC) - Decommissioning

- Sections 105 to 114 of the Energy Act 2004<sup>28</sup> introduced a statutory decommissioning scheme for offshore renewable energy installations in English, Welsh and Scottish territorial waters and in the Renewable Energy Zone. Under the statutory scheme, the Secretary of State for Energy and Climate Change may require those persons with an interest in such installations to produce a fully-costed decommissioning programme. This should detail how they intend to remove the installation when it comes to the end of its useful life and how the costs of doing so will be funded.
- Responsibility for decommissioning remains with the UK Government and is administered by the Department for Energy and Climate Change (DECC) and must be agreed by the Secretary of State. Liaison with DECC should be via MS-LOT in the first instance. Applicants should bear in mind that all information presented in the Decommissioning Programme will be made publicly available. If applicants feel that the financial section of the programme is likely to be of high commercial sensitivity, they should discuss this issue directly with DECC.
- 60 DECC is keen to assist developers and offer feedback on proposed decommissioning programmes. Developers should ensure that they have fully read and followed the DECC Guidelines<sup>29</sup> for decommissioning before approaching them to discuss their proposals in greater detail.

<sup>28</sup> Energy Act 2004 http://www.legislation.gov.uk/ukpga/2004/20/contents

<sup>29</sup> DECC Guidance Decommissioning offshore renewable energy installations https://www.gov.uk/government/publications/decommissioning-offshore-renewable-energy-installations

### European Protected Species Licence (EPS)

- 61 European Protected Species Licences are issued by MS-LOT. Scottish Natural Heritage (SNH) are the licensing authority for marine activities with a research or education purpose and are the licensing authority for otters in all circumstances. The Conservation (Natural Habitats, &c.) Regulations 1994<sup>30</sup> (as amended by The Nature Conservation (Scotland) Act 2004<sup>31</sup>) implement the species protection requirements of the EU Habitats Directive<sup>32</sup> on land and inshore waters to 12 nautical miles. Certain species are listed in Annex IV of the Habitats Directive as species of European interest and in need of strict protection. The protective measures required are outlined in Articles 12 to 16 of the Directive and are transposed into Scottish law through the following:
- Regulation 39 (1) and (2) and 43 of the Conservation (Natural Habitats, &c.)
   Regulations 1994 (as amended): (Scottish inshore waters within 12 nautical miles)
- Regulation 39 (1) and 43 of the Offshore Marine Conservation (Natural Habitats, &c.) Regulations 2007 applies (Offshore Marine Regulations)
- The Wildlife and Natural Environment (Scotland) Act (2011) (WANE)
- Applicants are required to satisfy European Protected Species licensing tests, for further information refer to the Scottish Natural Heritage guidance<sup>33</sup>. Licences are usually granted subject to conditions and licence holders are responsible for ensuring compliance with conditions. Failure to comply with conditions is an offence.

### Works Licence

The Orkney County Council Act 1974, as amended, provides powers to Orkney Islands Council to issue licences for works within the Orkney Harbour Area. A works licence is required to construct, place, maintain, alter, renew or extend any works on, under or over tidal waters or tidal lands below mean high water springs. A licence is also required under the Act to dredge any part of the Harbour Area. Aquaculture developments do not require a works licence. It is recommended that any developers considering undertaking works in the Orkney Harbour Area should consult the Orkney Islands Council Development Management team at an early stage in the development process. The Harbour Area is presented in Map 21.

<sup>30</sup> The Conservation (Natural Habitats, &c.) Regulations 1994 http://www.legislation.gov.uk/uksi/1994/2716/ contents/made

<sup>31</sup> The Nature Conservation (Scotland) Act 2004 http://www.legislation.gov.uk/asp/2004/6/contents

<sup>32</sup> EU Habitats Directive http://ec.europa.eu/environment/nature/legislation/habitatsdirective/index en.htm

<sup>33</sup> Scottish Natural Heritage European Protected Species guidance: http://www.snh.gov.uk/protecting-scotlands-nature/species-licensing/european-species-licensing

### Planning permission (The coastal zone and aquaculture)

- Development that is located landward from mean low water springs may require planning permission under the Town and Country Planning (Scotland) Act 1997, as amended by the Planning etc. (Scotland) Act 2006. Orkney Islands Council and Highland Council are the planning authorities for the coastal areas within the area of this Marine Spatial Plan. Developers should consult the local planning authority to determine whether planning consent is required for any element of a planned development. Orkney Islands Council is the planning authority for Orkney and Highland Council are the planning authority for Caithness and Sutherland.
- Planning applications will be determined in accordance with the relevant adopted local development plan, including any adopted supplementary guidance. It is therefore recommended that developers, and other relevant stakeholders, should consider the appropriate local development plan to inform project development and the preparation of any planning applications.
- Alterations to existing sites (excluding seaweed cultivation at the time of writing). It should also be noted that aquaculture developments are afforded certain Permitted Development rights under the Town and Country Planning (General Permitted Development) (Fish Farming) (Scotland) Amendment Order 2012. Aquaculture planning applications in Orkney will be considered in accordance with the Orkney Local Development Plan Policy SD8 and the Aquaculture Supplementary Guidance. In Caithness and Sutherland applications will be considered in accordance with Policy 50 of the Highland-wide Local Development Plan, which is currently under review, along with Supplementary Guidance for aquaculture that is presently being developed. Sectoral Policy 2: Aquaculture provides non-statutory guidance relating to aquaculture development and signposts to the relevant policies within the respective local development plans.
- Oevelopment classed as 'national' under the National Planning Framework or 'major' under the Town and Country Planning (Hierarchy of Development) (Scotland) Regulations 2009 will require formal pre-application consultation. The Scottish Government Circular<sup>34</sup> 5/2009 Hierarchy of Developments provides useful guidance regarding the requirements of the regulations.

<sup>34</sup> Scottish Government Circular 5/2009 Hierarchy of Developments: http://www.gov.scot/ Publications/2009/07/0 3153122/0

### Water Environment (Controlled Activities) (Scotland) Regulations (CAR)

Within the marine environment, the CAR authorisation is primarily concerned with controlling the discharge of pollutants, including from fin fish aquaculture developments and water abstraction. Detailed guidance on the level of authorisation required for an activity, which is dependent on the risk to the environment, is available in the CAR Practical Guide<sup>35</sup> on the Scottish Environment Protection Agency's (SEPA) website. Developers are advised to consult with SEPA (the licensing authority) to identify if a CAR licence is necessary, and to determine the extent of the information required by SEPA to fully assess any licence application.

### DECC Oil and gas consents

Within the Plan area (out to 12 nautical miles) DECC is responsible for environmental impact assessment and habitat and species issues in relation to the Petroleum Act functions. However, DECC's environmental regulations relating to emissions and discharges do not apply in internal or controlled (0-3 nautical miles) waters and competence in relation to pollution matters in these areas rests with the Scottish Government.

### Environmental Impact Assessment

- 70 Environmental Impact Assessment (EIA) is a process that aims to protect the environment by ensuring that the appropriate consenting authority has full knowledge of the environmental effects of a proposed development. It then takes these into account in the decision-making process. The appropriate consenting authorities for all marine developments from mean high water springs to 12 nautical miles are likely to be the local planning authority, MS-LOT on behalf of the Scottish Government, or DECC on behalf of the Secretary of State for reserved matters.
- 71 European Directive (2011/92/EU which codified version 85/337/EEC as amended by 97/11/EC, 2003/35/EC and 2009/31/EC) requires an EIA to be completed in support of an application for development of certain types of project, as listed in Schedules 1 and 2 of the Directive. EIA is mandatory for Schedule 1 projects and Schedule 1 developments have to undergo screening to determine whether an EIA is required. Screening for an EIA refers to the process by which a project is reviewed to determine if a statutory EIA is required for a specific project or development.

<sup>35</sup> The Water Environment (Controlled Activities) (Scotland) Regulations 2011 (as amended) – A Practical Guide http://www.sepa.org.uk/water/water\_regulation.aspx

- 72 The European EIA Directive has been transposed into various regulations relating to development type and location. These include:
- The Electricity Works (Environmental Impact Assessment) (Scotland) Regulations 2000 (as amended) which apply to applications made under Section 36 and 37 of the Electricity Act<sup>36</sup>
- The Town and Country Planning (Environmental Impact Assessment) (Scotland) Regulations 2011 which apply to terrestrial developments that require planning permission<sup>37</sup>
- The Marine Works (Environmental Impact Assessment) 2007 (as amended) which apply to marine licensing<sup>38</sup>
- If an EIA is required, a scoping exercise should be undertaken to determine the issues and impacts to be assessed, the data required, the assessment methodologies to be applied and how this information should be documented in the Environmental Statement. A Scoping Report should be submitted to the appropriate consenting authority by the applicant and the authority will respond by producing a formal Scoping Opinion following consultation with statutory and non-statutory consultees.
- 74 EIAs are required to assess cumulative effects as well as any direct and indirect effects resulting from a proposed development or activity. The assessment of cumulative effects should consider any existing and proposed project in the public domain which may interact to result in cumulative impacts and those environmental receptors that may be impacted by cumulative effects. The European Commission (EC) has produced guidance on how cumulative impacts can be assessed<sup>39</sup>. For further guidance relating to EIA requirements for developments that have marine and terrestrial components refer to General Policy 7A: *Integrating coastal and marine development* and the supporting text to this policy.

### Habitats Regulations Appraisal

75 The Conservation (Natural Habitats, &c.) Regulations 1994 (as amended) require competent authorities to assess certain plans or projects which may affect Natura sites (Special Areas of Conservation and Special Protection Areas). Any development proposal, which requires planning permission or other consent, is considered a 'project' requiring consideration under the Habitats Regulations via a Habitats Regulations Appraisal (HRA). Where there is potential for significant effect on the qualifying interests (species and/or habitats) of a Natura site alone or in-combination, irrespective of distance of the proposal from that site, the development proposals must be subject to an Appropriate Assessment under the provisions of

<sup>36</sup> Electricity Works (Environmental Impact Assessment) (Scotland) Regulations 2000 http://www.hmso.gov.uk/legislation/scotland/ssi2000/20000320.htm

<sup>37</sup> Town and Country Planning (Environmental Impact Assessment)(Scotland) Regulations 2011 http://www.legislation.gov.uk/ssi/2011/139/contents/made

<sup>38</sup> Marine Works (Environmental Impact Assessment) 2007 (as amended) http://www.legislation.gov.uk/uksi/2007/1518/contents/made?view=plain

<sup>39</sup> EC Guidelines for the Assessment of Indirect and Cumulative Impacts as well as Impact Interactions http:// ec.europa.eu/environment/eia/eia-support.htm

the Habitats Regulations. Permission for the proposal can only be granted by the relevant planning or licensing authority where it can be shown, beyond reasonable scientific doubt, that the proposal will not adversely affect the integrity of the site. Where a proposal does not satisfy this test, it can only proceed if there are no alternative solutions and imperative reasons of over-riding public interest for proceeding. Compensatory measures must also be put in place by Scottish Ministers to secure the continued coherence of the Natura network.

- The assessment of effects on integrity is made against the conservation objectives for the European sites, which are available on SNH<sup>40</sup> and Joint Nature Conservation Committee (JNCC)<sup>41</sup> websites. The onus is on demonstrating the absence of such effect so the question which an Appropriate Assessment must satisfy is 'can it be ascertained that the proposal will not adversely affect the integrity of the site?'.
- 77 Developers will undertake and fully document the HRA process and produce an 'Information for Appropriate Assessment' report for MS-LOT. MS-LOT will review the supplied documentation in consultation with SNH and JNCC and make the necessary judgement.

### Crown Estate Seabed Lease

- In Scotland, about half of the foreshore and most of the seabed out to 12 nautical miles are presumed to belong to the Crown with management of this resource being the responsibility of the Crown Estate<sup>42</sup> Commissioners. As proprietor, the Crown may grant titles or leases of parts of the foreshore and seabed within its jurisdiction. It is likely that a seabed lease will therefore be required for most marine developments and it is advised that prospective developers consult with the Crown Estate.
- As part of the Smith Commission Agreement, responsibility for the management of the Crown Estate's economic assets in Scotland, and the revenue generated from these assets will be transferred to the Scottish Parliament. This is an ongoing process and up-to-date information regarding this can be found on the Smith Commission<sup>43</sup> website.

### Monitoring and review process

- Monitoring the effectiveness of any plan is an essential part of the planning process. In the case of this pilot Marine Spatial Plan, the pilot process will be reviewed to identify lessons learned that can inform the process of future statutory regional marine planning. It is not intended that a detailed monitoring programme will be put in place for this pilot Plan as it is likely that the regional marine planning process will commence immediately following the pilot.
- At this point in time, there is an inherent degree of uncertainty surrounding the potential impacts of the Plan policies, particularly as many are likely to be influenced by a range of site and project specific factors. In addition, with the limited availability of baseline data and absence of specific measurable targets there are many challenges that need to be addressed. The review of the pilot planning process will aim to highlight these challenges and present key principles for how monitoring and review can be carried out in the future.

<sup>40</sup> Scottish Natural Heritage - Site Link http://gateway.snh.gov.uk/sitelink/

<sup>41</sup> Joint Nature Conservation Committee - UK Protected Sites http://jncc.defra.gov.uk/page-4

<sup>42</sup> The Crown Estate: http://www.thecrownestate.co.uk/our-business/in-scotland/

<sup>43</sup> The Smith Commission https://www.smith-commission.scot/

# **Section 3: Legislative and Policy Context**

#### Introduction

- 82 This Marine Spatial Plan been prepared within the context of the relevant legislation, policy and plans developed at the international, European, national, regional and local level; the key regulatory and policy documents are summarised at Annex 2. Annex 2 does not provide an exhaustive list of all relevant legislation, policies and plans; it simply aims to identify the main legislation, policies and plans of relevance. The Strategic Environmental Assessment Appendix 1: Analysis of key environmental objectives contains an overview of relevant data sources and an analysis of key environmental objectives considered relevant to the Plan.
- 83 This section of the Marine Spatial Plan describes the strategic policy context for marine planning that has directly influenced the vision, aims and objectives of the Plan. Figure 2 illustrates the relationship between this Marine Spatial Plan, relevant legislation and the various strategic plans being developed for the marine area around Scotland.
- This Marine Spatial Plan has been developed in conformity with the National Marine Plan, National Planning Framework 3 and Scottish Planning Policy. To achieve this, the Plan has been prepared alongside the emerging National Marine Plan. Future regional marine plans will be expected to adhere to the objectives of the National Marine Plan.

#### International context

85 This Marine Spatial Plan has been prepared within the context of the international regulatory and policy framework for marine planning and management. This includes UN Convention on the Law of the Sea (UNCLOS) which provides the international regulatory framework for the use of the world's seas and oceans. The Plan also pays due regard to the requirements of various EU Directives including the Marine Strategy Framework Directive, Marine Spatial Planning Directive, Water Framework Directive, Habitats Directive, Birds Directive, and the EU Common Fisheries Policy governing commercial fishing rights and obligations.

# **UK Marine Policy Statement**

The UK Marine Policy Statement (MPS) was published jointly by all the UK Administrations in March 2011. It sets a vision for the whole UK marine area and provides a framework for preparing marine plans, including economic, social and environmental considerations which need to be taken into account and strategic policy objectives for key marine sectors. The Marine Policy Statement sets out a presumption in favour of sustainable development in the marine planning area. The Scottish National Marine Plan and any subsequent Scottish regional marine plans must accord with the Statement.

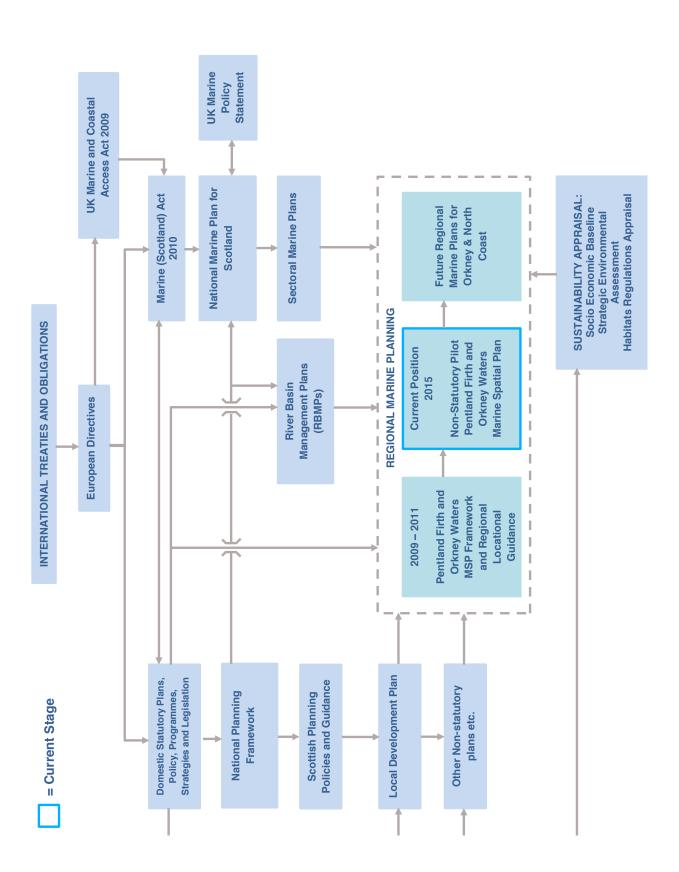


Figure 2: The context of the pilot Pentland Firth and Orkney Waters Marine Spatial Plan in relation to other legislation.

- 87 The Marine Policy Statement has been prepared and adopted for the purposes of section 44 of the Marine and Coastal Access Act 2009, which requires all public authorities taking authorisation or enforcement decisions that affect or might affect the UK marine area to do so in accordance with the Marine Policy Statement unless relevant considerations indicate otherwise. It also requires that Marine Plans must be in conformity with any Marine Policy Statement in effect in the marine plan area, unless relevant considerations indicate otherwise.
- 88 The Marine Policy Statement facilitates and supports the formulation of Marine Plans, ensuring that marine resources are used in a sustainable way in line with the high-level marine objectives and thereby:
- promote sustainable economic development
- enable the UK's move towards a low-carbon economy, in order to mitigate the causes of climate change and ocean acidification and adapt to their effects
- ensure a sustainable marine environment which promotes healthy, functioning marine ecosystems and protects marine habitats, species and our heritage assets
- contribute to the societal benefits of the marine area, including the sustainable use of marine resources to address local social and economic issues

#### Scotland's National Marine Plan

89 The Marine (Scotland) Act 2010 requires Scottish Ministers to prepare and adopt a National Marine Plan for Scottish inshore waters. In addition, the Marine and Coastal Access Act 2009 requires Scottish Ministers to seek to ensure that a marine plan is in place in the offshore region when a Marine Policy Statement is in effect. In response to these statutory requirements, the National Marine Plan sets out strategic policies for the sustainable use of Scotland's marine resources out to 200 nautical miles and conforms with the overarching direction provided by the Marine Policy Statement. A marine plan for Scottish inshore waters and a marine plan covering Scottish offshore waters is published in one document, referred to as the 'National Marine Plan', however, it is recognised that the National Marine Plan is still comprised of two plans made under two separate pieces of legislation. The National Marine Plan, Scottish Planning Policy and National Planning Framework 3 have been developed in a consistent manner to provide an integrated policy framework across land and sea.

# **Scottish Planning Policy**

90 Scottish Planning Policy (SPP) is the Scottish Government policy on how nationally important land use planning matters should be addressed across the country. SPP is a statement of Scottish Ministers' priorities, and carries significant weight in the preparation of development plans and is a material consideration in planning decisions. SPP supports an integrated approach to coastal planning to ensure that development plans and regional marine plans are complementary. Government bodies with responsibility for marine and terrestrial planning will need to ensure integration with policies and activities arising from the National Marine Plan, Marine Planning Partnerships, regional marine plans, and Integrated Coastal Zone Management.

# **National Planning Framework 3**

- 91 Published in June 2014, National Planning Framework 3 (NPF3), provides a statutory framework for Scotland's long-term spatial development priorities for the next 20 to 30 years. Statutory development plans must have regard to the NPF, and Scottish Ministers expect planning decisions to support its delivery.
- 92 Orkney, Pentland Firth and North Caithness is identified as an area of coordinated action in NPF3; a location of particular significance to the delivery of the Scottish Government's low carbon strategy. NPF3 states that the area is an internationally renowned historic and natural environment, with significant future prospects for growth and innovation. There are unparalleled opportunities for marine renewable energy development, generating significant new business and employment opportunities for the surrounding coastal and island communities. This emerging pilot Marine Spatial Plan, together with land use planning, is identified in NPF3 as a key mechanism to support delivery of offshore renewables and to help ensure that infrastructure and onshore facilities are provided in a co-ordinated way.
- 93 NPF3 identifies 14 national developments that are needed to help to deliver the spatial strategy. The following three national developments are located within or directly adjacent to the PFOW MSP area:
- an Enhanced High Voltage Energy Transmission Network Mainland Scotland to Orkney
- a Digital Fibre Network Caithness, Sutherland and Orkney
- a National Long Distance Cycling and Walking Network
- 94 Hatston, Lyness and Scrabster Enterprise Areas are a particular priority for action in NPF3. Furthermore, Scapa Flow is identified as a key port and deep-water asset with plans for a transhipment container hub within Scapa Flow supported. This Marine Spatial Plan aims to support the national developments and priorities identified in NPF3.

## **Regional Marine Plans and Marine Regions**

95 Marine planning will be implemented at a local level within Scottish Marine Regions, sea areas extending from mean high water springs out to 12 nautical miles. Within these regions, regional marine plans will be developed by Marine Planning Partnerships to take account of local circumstances and engage local stakeholders. They will be developed in accordance with the National Marine Plan and Marine Policy Statement to ensure they are consistent with national objectives and priorities. The Scottish Marine Regions Order 2015 sets out the boundaries for 11 Scottish Marine Regions including Orkney and North Coast which are located within the area of this Marine Spatial Plan.

## **River Basin Management Plans**

The production and implementation of river basin management plans are a requirement of the Water Framework Directive. The river basin management plan for the Scotland river basin district sets out objectives for how Scotland's wetlands, rivers, lochs, transitional waters (estuaries), coastal waters (out to three nautical miles) and groundwater will be protected and improved to achieve good ecological status/potential. The policies within this Marine Spatial Plan will play a part in ensuring River Basin Management Plans objectives are met by supporting the maintenance and, where possible, the enhancement of the ecological status of water bodies in the Plan area.

# **Orkney Local Development Plan**

97 The Orkney Local Development Plan – Main Issues Report 2015, scheduled to be published in spring 2015, will set out the options for a revised Development in the Coastal Zone policy. One of the main issues report options is for this Marine Spatial Plan to be identified as Supplementary Guidance within the Development in Coastal Zone policy or as non-statutory Supplementary Planning Guidance. Either of these approaches would ensure that the Marine Spatial Plan could guide relevant land use planning decisions within the coastal zone and support integration between land use and marine planning.

# Highland-wide Local Development Plan and the Caithness and Sutherland Local Development Plan

The Highland-wide Local Development Plan 2012 and its supporting guidance are under review to ensure they reflect evolving national policy. It is likely therefore that the current Policy 49: Coastal Development will be amended and updated to consider the integration of marine and land use planning.

99 Highland Council has also recently begun preparation of the new Caithness and Sutherland Local Development Plan. To support this, a Main Issues Report went out to consultation from November 2014-January 2015. This document sets out the proposals on managing the marine and coastal environment in recognition of the key role of marine planning in the area. It includes an option to identify the Marine Spatial Plan as Supplementary Guidance to the Highland-wide Local Development Plan. For the time being, the Caithness Local Plan (2002) and the Sutherland Local Plan (2010) remain 'As continued in force (2012)'.

## **Further information**

Refer to Annex 2 – *Legislation, Policy and Plans* for web links.

# **Section 4: General Policies**

#### Introduction

- 100 A general policy is one that is potentially relevant to the determination of an authorisation or enforcement decision for development or activities by any sector. These types of policies are often referred to as cross-cutting policies as the issues they address usually apply to many inter-related issues. For example, virtually all development has the potential to have impacts on habitats and species. Having a suite of general policies helps ensure the Plan is contributing to both high-level government targets and helps meet our commitment to local sustainable development as outlined in our objectives.
- The cross-cutting general policy themes provide a consistent framework to ensure the Plan delivers sustainable development through the identification of policies that deliver environmental benefits alongside the needs of each sector.
- 102 Proposed developments and activities must comply with legal requirements and should adhere to all of the general policies, be cognisant of all the sectoral policies and consider the likely cumulative impacts. In all cases, marine safety is paramount. The associated text for each policy includes relevant supporting information that should be taken into account.

# How they will be applied

103 These polices will be applied proportionately to all development and activities under consideration. See Section 2 How to use the Plan for more information on the planning and licensing process.

# **Policy format**

- 104 To aid understanding of the Plan, all of the policies will be set out using the following format:
- 105 A summary of how each of the general policies contributes to meeting the objectives of the Plan is included at the start of the section (Table 2).
- 106 An analysis of the likely socio-economic and environmental effects of each of the general policies can be found in the accompanying Sustainability Appraisal. The Sustainability Appraisal also explores the likelihood of cumulative effects associated with the collective group of general and sectoral policies, including consideration of the wider policy and regulatory context. These findings should be read in conjunction with this Marine Spatial Plan.

- **107** Background and Context: in this section, a brief summary of the underlying reasons for the policy is set out.
- 108 Key legislation and policy guidance: the main legislative and policy drivers are provided, this is intentionally not an exhaustive list. It is acknowledged there are likely to be many supplementary and inter-linked policies and documents. Where legislation covers several policies, it will usually only be listed once in the most relevant policy to reduce repetition, therefore an element of cross-referencing will be required. A more comprehensive list is provided in Annex 2.
- **109** Current status: in this section, the baseline condition of the policy topic is outlined. Where appropriate, further information may be found for most of these general policies in the Sustainability Appraisal.
- **110 Pressures:** the issues leading to significant pressures on the policy topic are outlined. In some cases, these pressures may be applicable to a number of the policies, therefore an element of repetition is unavoidable.
- 111 Policy: this is the policy that will guide development and activities.
- **112 Justification:** this outlines both the key legislative drivers and, where appropriate, the feedback from the consultation on the Planning Issues and Options Consultation paper that informed the drafting of the Plan.
- **113 Supporting spatial information:** where data are readily available, links to the underlying spatial data are provided. In most cases, these data layers will be hosted on Marine Scotland's National Marine Planning interactive (NMPi), therefore reference to it will not be repeated in each policy. NMPi is regularly updated so it should be consulted to ensure the most up-to-date information is used. This will ensure that the latest information is accessible as new research becomes available.
- **114 Future considerations:** some of the likely significant issues that may be encountered during the life of the Plan and any subsequent regional marine plans are summarised.
- **115** Further information: provides information on the key documents referenced in the policy and sources of additional information.
- **116 Information boxes:** throughout the Plan, information boxes are provided. These include supporting information, clarification of terms or legislation or provide examples related to the policy.

Table 2: The contribution of each of the General Policies to the Plan objectives.

# Key:

Direct contribution
Indirect contribution
No clear contribution

Objective	Sustainable development	Supporting sustainable social and economic benefits	Safeguarding the marine ecosystem	The well-being, quality of life and amenity of coastal communities	Climate change	Nature conservation designations	Protected species	Wider biodiversity	Landscape and seascape	Geodiversity	Water environment	Coastal processes and flooding	Historic environment	Integrating coastal and marine development	Noise	Waste and marine litter	Invasive non-native species
Support long-term productivity in the marine environment that provides benefits and prosperity for local communities and wider stakeholders.																	
Support the transition to a low carbon economy.																	
Encourage a sustainable coexistence and synergies between existing and new marine activities and developments, to the mutual benefit of multiple stakeholders.																	
Provide reliable information on existing and proposed marine activities.																	
Promote best practice to manage and make use of natural resources within sustainable limits.																	

Objective	Sustainable development	Supporting sustainable social and economic benefits	Safeguarding the marine ecosystem	The well-being, quality of life and amenity of coastal communities	Climate change	Nature conservation designations	Protected species	Wider biodiversity	Landscape and seascape	Geodiversity	Water environment	Coastal processes and flooding	Historic environment	Integrating coastal and marine development	Noise	Waste and marine litter	Invasive non-native species
Within an ecosystem approach, protect and enhance the biological, chemical and physical functioning of the marine and coastal environment, the scenic quality and coastal character.																	
Promote an ecosystem based approach to the management of human activities to support the achievement of Good Environmental Status of marine and coastal waters under Marine Strategy Framework Directive.																	
Support the cultural and social well-being of local communities including the maintenance and enhancement of quality of life, and visual amenity in coastal areas.																	
Support management of the marine environment, marine development and infrastructure that mitigates and is resilient to the effects of climate change.																	
Support sustainable management of the coastal zone and inshore waters, including minimising and mitigation of cumulative impacts from marine developments.																	

		Г	Γ	Γ	Ι	ı	Г			l		Ι	ı	ı	Г	ı	
Objective	Sustainable development	Supporting sustainable social and economic benefits	Safeguarding the marine ecosystem	The well-being, quality of life and amenity of coastal communities	Climate change	Nature conservation designations	Protected species	Wider biodiversity	Landscape and seascape	Geodiversity	Water environment	Coastal processes and flooding	Historic environment	Integrating coastal and marine development	Noise	Waste and marine litter	Invasive non-native species
Identify marine planning and/or governance related issues to inform the future regional marine planning process.																	
Pilot the development of an integrated marine planning policy framework for the future North Coast and Orkney Scottish Marine Regions.																	
Assist Plan users to navigate the complex legislative and policy framework more easily and effectively.																	
Provide a clear strategic direction and greater certainty for prospective developers, investors and local communities in the Pentland Firth and Orkney Waters area.																	

### **GENERAL POLICY 1A: SUSTAINABLE DEVELOPMENT**

## **Background and context**

117 Sustainable development is integral to the Scottish Government's overall purpose and the broad purposes of the marine and land use planning system. Achieving sustainable management, development and use is the central purpose of this Marine Spatial Plan. It is envisaged that through a balanced consideration of social, economic and environmental factors, sustainable development can be achieved for a diverse range of economic sectors in Pentland Firth and Orkney Waters.

# Information Box 1 What is sustainable development?

The goal of sustainable development is to enable all people throughout the world to satisfy their basic needs and enjoy a better quality of life without compromising the quality of life of future generations.

The Scottish Government has, as its overall purpose, to focus government and public services on creating a more successful country, with opportunities for all of Scotland to flourish, through increasing sustainable economic growth.

Sustainable economic growth means building a dynamic and growing economy that will provide prosperity and opportunities for all, while respecting the limits of our environment in order to ensure that future generations can enjoy a better quality of life.

UK Government and Devolved Administrations high-level marine objectives<sup>1</sup> are articulated in the context of the five sustainable development principles which set out the outcomes sought by these governments. It is intended that actions and regulatory structures will support the delivery of these outcomes to achieve sustainability.

The five guiding principles of sustainable development are:

- achieving a sustainable economy
- ensuring a strong, healthy and just society
- living within environmental limits
- promoting good governance
- using sound science responsibly

# Key legislation and policy guidance

118 Under the Marine and Coastal Access Act 2009<sup>2</sup> and the Marine (Scotland) Act 2010<sup>3</sup>, marine plans must set out policies for, and in connection with, the sustainable development of the area to which the Plan applies.

#### Current status

Delivering sustainable economic development by supporting Scotland's transformation to a low carbon economy is central to Scottish Government objectives. These objectives are coupled with the drive to reduce greenhouse gas emissions and the harmful effects of climate change. In the context of the Pentland Firth and Orkney, the sustainable development of the marine renewable energy industry forms part of this wider vision and is one of the key drivers for change within the Plan area.

#### **Pressures**

120 To achieve sustainable development, the needs of many established marine and coastal users, such as commercial fisheries and recreation, need to be assessed and, in turn, appropriately addressed through development consent and management decisions. This Plan aims to ensure that valued environmental, cultural and economic resources are safeguarded and, where appropriate, enhanced through this development and management decision-making process.

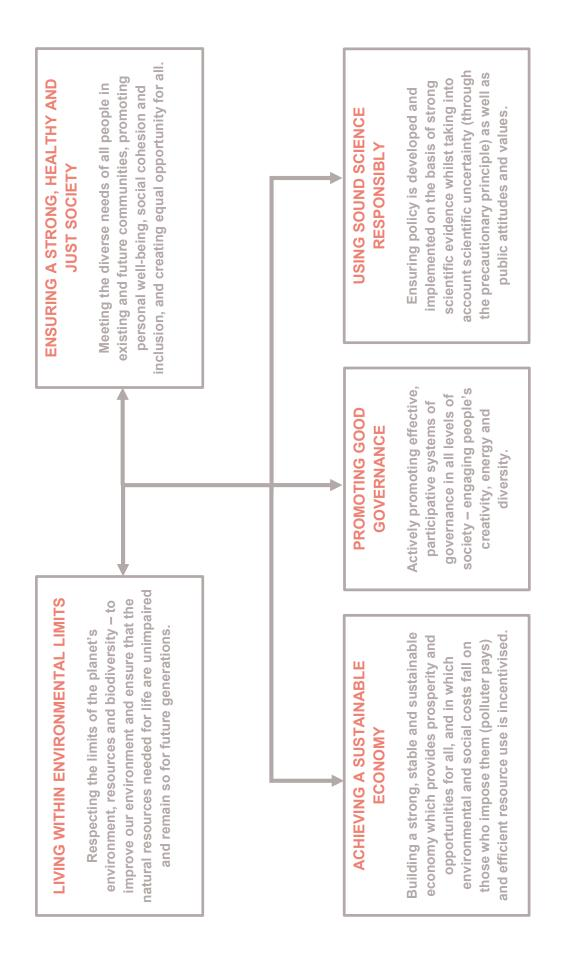


Figure 3: Principles for Sustainable Development (adapted from Scotland's Sustainable Development Strategy, 2005)

# **General Policy 1A: Sustainable development**

Development and/or activities will be supported by this Plan when it can be demonstrated that:

- it will not have significant adverse direct or cumulative social, environmental or economic effects
- it will maintain and, where possible, enhance, existing built, natural and culture heritage resources
- it will make efficient use of marine space, maximise opportunities for co-existence between marine users and, where appropriate, support the multiple use of marine space
- it will not create an unacceptable burden on existing infrastructure and services that cannot be resolved

Public authorities should adhere to the following sustainable development principles in the determination of any authorisation or enforcement decision:

- maximise opportunities for lasting social, environmental and economic benefits balancing these considerations through the consenting process
- maximise the efficient use of existing infrastructure and services (e.g. port and harbour infrastructure)
- support the efficient use of marine space and co-existence between marine users

#### **Justification**

The achievement of sustainable development is the central aim of this Marine Spatial Plan and the UK and Scottish Governments. General Policy 1A: Sustainable development has been developed as an overarching policy to ensure that sustainable development principles underpin developer decisions when planning and implementing projects and the authorisation and enforcement decisions made by public authorities. The policy also aims to guide marine users to carrying out their activities taking cognisance of sustainable development principles.

# **Supporting spatial information**

See Spatial Diagram for further detail.

#### **Future considerations**

Monitoring the effectiveness of General Policy 1A: Sustainable development will provide a useful measure of the overall effectiveness of this Marine Spatial Plan. Further work is required to establish baseline data and a benchmark against which the monitoring of specific targets and indicators can be delivered. The development of an appropriate monitoring framework will need to be considered as part of the future statutory regional marine planning process.

#### **Further information**

<sup>1</sup>UK Government and Devolved Administrations high-level marine objectives https://www.gov.uk/government/publications/our-seas-a-shared-resource-high-levelmarine-objectives

#### <sup>2</sup> Marine and Coastal Access Act 2009

http://www.gov.scot/Topics/marine/seamanagement/marineact/ukbill

#### 3 Marine (Scotland) Act 2010

http://www.gov.scot/Topics/marine/seamanagement/marineact

### The Government Economic Strategy 2011

http://www.gov.scot/Publications/2011/09/13091128/0

#### **European Union Sustainable Development Strategy**

http://europa.eu/legislation\_summaries/environment/sustainable\_development/ 128117 en.htm

#### Choosing our future: Scotland's sustainable development strategy

http://www.gov.scot/Publications/2005/12/1493902/39032

#### **UK Marine Policy Statement**

https://www.gov.uk/government/publications/uk-marine-policy-statement

#### Scotland's National Marine Plan

http://www.gov.scot/Topics/marine/seamanagement/national

#### **National Planning Framework 3**

http://www.gov.scot/Topics/Built-Environment/planning/NPF3-SPP-Review/ NPF3

#### Scottish Planning Policy

http://www.gov.scot/Topics/Built-Environment/planning/Policy

# GENERAL POLICY 1B: SUPPORTING SUSTAINABLE SOCIAL AND ECONOMIC BENEFITS

## Background and context

- Marine planning has an important role in enabling economic opportunities to be realised, supporting the achievement of national economic aspirations for growth. Marine licensing decisions for development and activities should support opportunities to increase employment and productivity to benefit the local and national economy. As well as providing jobs and income for local people, the growth of marine sectors should add value through the production of goods and services maximising opportunities for local supply chains.
- 124 A key challenge for marine planning is to balance the aspirations and requirements of traditional marine industries (e.g. commercial fishing, shipping and marine transport) and the emerging growth sectors such as marine renewable energy and aquaculture. This challenge includes considering the complex spatial requirements of each sector within a three-dimensional environment including the water surface, the water column and the seabed. It also brings into play a wider range of interactions between these sectors with potential positive and negative social, economic and environmental effects. Marine licensing decisions will implement the policy framework in this Plan aiming to balance these complex considerations, maximise benefits and support potential synergies between sectors.

# **Information Box 2** What is meant by synergies?

In this Plan, the term synergies refers to the interaction or cooperation between two or more developments and/or activities to achieve combined mutual benefits.

For example, an offshore wind farm co-locating with an aquaculture development to share infrastructure, development costs and make more efficient use of marine space.

125 The growth of the marine renewable energy sector has the potential to have a transformational effect on the local economy and the surrounding coastal communities. The existing marine industries operating within the Pentland Firth and Orkney Waters area make a vital social and economic contribution towards productivity and employment and their ongoing importance is supported by the policies in this Plan. The scale of the wind, wave and tidal energy resource provides an opportunity for economic development that could transform the economic structure of the area. This Plan aims to support the growth of the renewable energy sector to bring forward social, economic and environmental benefits in a way that co-exists with existing economic activities.

# Key legislation and policy guidance

In 2011 the European Commission adopted a Communication on Blue Growth¹ showing how Europe's coasts, seas and oceans have the potential to be a major source of new jobs and growth that can contribute to the Europe 2020 strategy². The EU Blue Growth Strategy³ identifies sectors that have high potential for sustainable jobs and growth including aquaculture, coastal tourism, marine biotechnology, ocean energy and seabed mining. Marine spatial planning is an essential component of the strategy supporting greater knowledge, legal certainty and security in the blue economy.

127 The Government Economic Strategy⁴ gives clear priority to accelerating economic recovery, with a range of measures to tackle unemployment and promote employability. It focuses actions on six Strategic Priorities which will drive sustainable economic growth and develop a more resilient and adaptable economy.

#### **Current status**

128 The current socio-economic characteristics of Orkney, Caithness and Sutherland are set out in the Socio-Economic Baseline Review<sup>5</sup> of the Pentland Firth Orkney Waters Area which is summarised in the Sustainability Appraisal that supports this Plan.

#### **Pressures**

Island and peripheral mainland communities are particularly vulnerable to the effects of significant social and economic change which can result from the growth of major new industries. In the PFOW area, the growth of the renewable energy and aquaculture sector, for example, could have significant impacts on infrastructure and services. These impacts can be particularly acute in remote islands and other remote areas were new developments can create additional pressures on local harbours, schools, housing and ferry services. Major structural change in the local economy can also place significant pressure on the operation of existing industries in terms of the available workforce, spatial requirements and use of local infrastructure.

## General Policy 1B: Supporting sustainable social and economic benefits

Development and/or activities will be supported by this Plan when the proposal can demonstrate:

- sustainable employment benefits
- that opportunities to support local supply chains and create skilled employment in local communities have been maximised
- that any adverse social, economic and operational effects on existing activities have been avoided, or where avoidance is not possible, adverse effects have been appropriately mitigated
- that opportunities to support synergistic benefits between development and activities have been maximised

Developers should undertake early engagement with the local authority, and any other relevant bodies, if there are likely to be significant impacts on local infrastructure or services.

#### **Justification**

130 The delivery of sustainable social and economic benefits as an integral component of future development is central to both national and local planning policy. To achieve these objectives, social and economic change needs to be sustainably managed to maximise benefits for local communities and support local infrastructure and services. As many local businesses and jobs rely on marine industries it is important that existing jobs are safeguarded and opportunities for growth are maximised.

# Supporting spatial information

131 This policy is not supported by specific spatial information.

#### **Future considerations**

132 The delivery of social and economic benefits through marine development will need to be monitored as part of future marine planning activities in Pentland Firth and Orkney Waters.

#### **Further information**

<sup>1</sup>EC Communication COM (2014) 254 – Innovation in the Blue Economy: realising the potential of our seas and oceans for jobs and growth http://ec.europa.eu/ maritimeaffairs/policy/blue\_growth/

## <sup>2</sup> EC Europe 2020

http://ec.europa.eu/europe2020/index\_en.htm

#### <sup>3</sup> EU Blue Growth

http://ec.europa.eu/maritimeaffairs/policy/blue growth/

- <sup>4</sup>The Government Economic Strategy www.gov.scot/Topics/Built-Environment/ planning/Policy
- <sup>5</sup> Pilot Pentland Firth and Orkney Waters Socio-Economic Baseline Review http://www.gov.scot/Topics/marine/seamanagement/regional/activity/pentlandorkney

## **GENERAL POLICY 1C: SAFEGUARDING THE MARINE ECOSYSTEM**

# Background and context

- 133 The natural marine ecosystems of Orkney and the North Caithness and Sutherland coasts are of significant intrinsic value, which must be preserved for future generations. They form part of much larger marine ecosystems in a dynamic 3D environment, providing a variety of vital ecosystem services such as nutrient recycling, waste assimilation and food provision.
- The area is rich in features, habitats and species that collectively support diverse biological communities. Species survive in a wide range of habitats from wide, sandy beaches, towering cliffs and colourful rock-pools to extreme tidal races, muddy seabed and shifting water columns. This natural heritage is a recognised world-class resource, which contributes to, and enhances, the quality of life enjoyed in the region. This Marine Spatial Plan makes a contribution to safeguarding these ecosystem resources and sustainably managing the use of the natural assets now and for future generations.

## Key legislation and policy guidance

135 By adopting an ecosystems approach, integrated management of this diverse marine environment should promote conservation and sustainable use of these resources in an equitable way. This methodology will help to build resilience and contribute to ensuring 'Good Environmental Status' of our marine waters, as required by the Marine Strategy Framework Directive<sup>1</sup> (see box). In addition, this strategy will also help meet the demands of the Water Framework Directive<sup>2</sup>, whilst General policies 4A-4C deal with specific habitats and species protection.

# **Information Box 3 Marine Strategy Framework Directive**

Fundamental aims of the MSFD are to:

- ensure that priority should be given to achieving or maintaining Good Environmental Status (GES) in the EU Community's marine environment
- continue its protection and preservation
- prevent subsequent deterioration

This will be done through adherence to targets, for which 'descriptors' of GES have been established. The PFOW Marine Spatial Plan will therefore make a contribution to implementing the Directive.

136 The Marine Nature Conservation Strategy provides guidance on developing a network of marine conservation areas at a national level (see General Policy 4A: Nature conservation designations). Scotland's Marine Atlas<sup>3</sup> provides a wealth of background information on the health and diversity of the PFOW areas seas.

### **Current status**

Most of the environment in the PFOW area is of relatively high quality, as evidenced by the clean and safe seas assessment in the Marine Atlas. There are, however, a number of concerns regarding the health and biodiversity of the area, particularly in relation to some fish, bird, marine mammal and non-native species. Base line environmental data is discussed in detail within General policies 4A-E and in the accompanying Environmental Report.

#### **Pressures**

138 The pressures on the marine ecosystems are many and complex. Climate change is a significant issue which is likely to become increasingly relevant and noticeable over the next few decades. Related issues include ocean acidification and changing marine food webs, whilst related sea-level rise increases flooding risk.

In addition, there are many development pressures competing for use of the natural environment's resources and ecosystem services, as outlined within this Marine Spatial Plan.

# **General Policy 1C: Safeguarding the marine ecosystem**

The integrity of coastal and marine ecosystems should be safeguarded. The Plan will support proposed development and activities when they:

- contribute towards the MSFD objectives to promote enhancement or improvement of the environmental status of the marine environment
- demonstrate how any significant disturbance and degradation of coastal and marine ecosystems has been avoided or appropriately mitigated

#### Justification

139 A high-quality marine ecosystem is a fundamental requirement for both its intrinsic value and as a basis for sustainable development. Fisheries and coastal/ marine tourism depend on well-functioning marine ecosystems. The quality of life of local communities is greatly enhanced by the existence of healthy seas.

# Supporting spatial information

140 See maps for General Policies 4A-4C.

#### **Future considerations**

Subsequent regional marine plans will provide continued support for safeguarding the marine ecosystem.

142 Effects of climate change such as sea-level rise, increase of invasive non-native species and changing food webs may lead to significant changes in the natural environment, with associated social and economic impacts.

#### **Further information**

# <sup>1</sup> Marine Strategy Framework Directive

http://www.msfd.eu/

#### <sup>2</sup> Water Framework Directive

http://www.gov.scot/Topics/Environment/Water/15561/WFD

#### <sup>3</sup> Scotland's Marine Atlas

http://www.gov.scot/Topics/marine/science/atlas

#### **Scottish Natural Heritage**

http://www.snh.gov.uk/

### The Ecosystem Approach to Marine Management

http://www.msfd.eu/knowseas/library/PB2.pdf

# GENERAL POLICY 2: THE WELL-BEING, QUALITY OF LIFE AND AMENITY OF COASTAL COMMUNITIES

## **Background and context**

- Orkney and the Caithness and Sutherland coast are attractive places to live and work, with a unique environment that provides a high quality of life for their communities. The natural environment, cultural heritage and traditions and high level of general amenity all contribute to the well-being of local people.
- 144 Through the ages, these places have inspired creativity and innovation as people have changed and adapted to make a living from their environmental resources and create a unique way of life. Island and peripheral communities have benefited from a general culture of cooperation and solidarity. That culture can enable local communities to be progressive; embracing new social and economic opportunities whilst safeguarding the environment and wider quality of life.
- In 2013 the Scottish Government formed the Island Areas Ministerial Working Group together with the Our Islands Our Future Council leaders in Orkney, Shetland and Western Isles. This initiative considers how a future Scottish Government could recognise and address the needs of remote island areas. The Empowering Scotland's Island Communities prospectus<sup>1</sup> sets out a range of proposals based on three underpinning objectives:
- promoting islands' voice
- harnessing island resources
- · enhancing islands well-being
- 146 For further background information, the Office of National Statistics<sup>2</sup> is developing new measures of national well-being with an aim to provide a fuller picture of how society is doing by supplementing existing economic, social and environmental measures.

#### **Information Box 4**

Well-being – The state of being comfortable, healthy or happy.<sup>1</sup>

Quality of life – The standard of health, comfort, and happiness experienced by an individual or group.<sup>2</sup>

Amenity – A positive element or elements that contribute to the overall character or enjoyment of an area.<sup>3</sup>

<sup>&</sup>lt;sup>1</sup> Oxford Dictionaries http://www.oxforddictionaries.com/definition/english/well-being

<sup>&</sup>lt;sup>2</sup> Oxford Dictionaries http://www.oxforddictionaries.com/definition/english/quality-of-life

<sup>&</sup>lt;sup>3</sup> Planning Portal http://www.planningportal.gov.uk/general/glossaryandlinks/glossary/a

## Key legislation and policy guidance

147 Supporting individual well-being is a well-established principle within policy for health and social care but is less established within policy for the planning system. That said, planning has played a long-established role in improving people's quality of life and well-being by creating places that are enjoyable to live in, work in and visit. The environmental protection and safeguarding of amenity afforded by the land use and marine planning system means that related policy and decision-making is well placed to impact profoundly on the well-being, quality of life and amenity of local communities.

#### **Current status**

148 Caithness, Sutherland and Orkney residents enjoy a high quality of life as compared to the UK average. Marine and land use planning policy aims to safeguard the local environment and the area's amenity value. Additionally, the Highland Council has developed a Community Benefit Policy³ to support the well-being of local communities. Within that policy, it recognises that in the short to medium term, off-shore renewable energy developments may be of a research and experimental nature. This means that community benefit may only become available as these developments become commercially viable. Similarly, Orkney Islands Council has approved community benefit principles to support future community benefits from the marine renewable energy industry. It is recognised that community benefit can be provided by other sectors, for example aquaculture, and opportunities to secure appropriate community benefits are being taken forward with the relevant industry representatives.

#### **Pressures**

149 The growth of economic activity with the PFOW area has the potential to create many benefits for local communities and, on the other hand, exert a range of social, environmental and economic pressures. The landscape and seascape, historic assets, natural habitats, water quality and tranquillity experienced in the PFOW area all make a significant contribution to local people's quality of life. These features are vulnerable to potential direct and cumulative impacts from future development including renewable energy, ports and harbours, aquaculture and other infrastructure.

# General Policy 2: The well-being, quality of life and amenity of coastal communities

Development and/or activities will be supported by this Plan when it can be demonstrated that:

- significant adverse effects on the well-being, quality of life and amenity of local communities have been avoided, and where appropriate, mitigation measures to address any adverse effects have been incorporated as part of the development and activity proposals and agreed with the consenting authority
- local stakeholders, relevant Community Councils and interested community groups have been engaged at an early stage in the development process when assessing any potential impacts on the well-being, quality of life and amenity of local communities

#### **Justification**

communities has been developed in response to the Planning Issues and Options consultation and wider stakeholder engagement as part of the preparation of this Marine Spatial Plan. These engagement methods highlighted that the existing high quality of life and well-being of local communities needs to be safeguarded. The aim of this policy is to provide an opportunity for a fuller assessment of new development and activities supplementing existing economic, social and environmental measures with this Plan.

# Supporting spatial information

151 The spatial information supporting the General and Sectoral policies within the Plan are relevant when considering the well-being, quality of life and amenity of coastal communities.

#### **Future considerations**

152 Further research is required to better understand the factors that contribute towards the well-being, quality of life and amenity of coastal communities within the Plan area.

#### **Further information**

- <sup>1</sup> Empowering Scotland's Island Communities http://www.gov.scot/Publications/2014/06/2708
- <sup>2</sup> Measuring National Well-being Office of National Statistics http://www.ons.gov.uk/ons/guide-method/user-guidance/well-being/index.html
- <sup>3</sup> Highland Council Community Benefit Policy http://www.highland.gov.uk/downloads/file/4542/community\_benefit\_policy

#### **GENERAL POLICY 3: CLIMATE CHANGE**

## Background and context

153 Climate change is a global issue. The marine environment plays a major role in mitigating its effects by carbon capture, whereby marine life, especially algal communities, absorb carbon which is then stored on the seabed. However, warmer temperatures, rising sea levels and changing weather patterns will increasingly affect our marine environment and, in turn, our society in important ways. Its effects in Scotland include impacts on native marine plants and animals, increased flooding and erosion rates and changing weather patterns. These effects are likely to increase in the mid to longer term as actions taken now to reduce greenhouse gases may take years to have a positive effect.

# **Information Box 5** Climate change

Increases of greenhouse gases such as methane (CH4) and carbon dioxide (CO2) from human activities have resulted in rapid changes to our climate, particularly over the last 50 years. These changes include rising sea temperatures which, in turn, have led to changes in species' normal habitat ranges, leading to changes in marine food webs. For example, Atlantic white-sided dolphins are moving northward out of UK waters whilst short-beaked common dolphins are moving in to the areas vacated1.

On an economic level, changes in commercially available fish and shellfish species could have significant impacts, requiring changes in fishing practices.

Changing shipping routes caused by a reduction in Arctic sea ice could see an increase in maritime traffic around the PFOW area as tankers make use of shorter global routes.

# Key legislation and policy guidance

154 Mitigating and adapting to climate change are key strategic objectives of the National Marine Plan, as determined by the Marine (Scotland) Act 2010. The Scottish Government's targets to generate the equivalent of 100% of Scotland's electricity demand from renewable sources makes a significant contribution to climate change targets as a supporting commitment under the Climate Change (Scotland) Act 20092. In addition, the Scottish Climate Change Adaptation Programme<sup>3</sup>, Framework<sup>4</sup> and Mitigation Policy provide a range of guidance to support the Act. The PFOW area, which this pilot Plan supports, therefore has a significant role to play in realising these national targets.

#### **Current status**

The PFOW area is at the forefront of wave and tidal energy development. These developments will make an important contribution to decarbonisation and climate change targets. This Plan highlights potential synergies between this new sector and the existing, more established sectors and activities, therefore allowing maximum opportunities to reduce climate change impacts. These established sectors also undertake adaptation measures to reduce both costs and climate change impacts. Examples include more efficient fuel use for shipping, safeguarding designated saltmarshes, seagrass beds and kelp forests that act as long-term carbon sinks and coastal peat-land protection measures. The current national and regional approaches to marine spatial planning also make a contribution to adapting to climate change pressures, a key objective of the National Marine Plan.

#### **Pressures**

The pressures of climate change are complex and some may require years to fully detect. Already, climate change may have contributed to changes in plankton communities, fish stocks and seabird populations. It has been predicted that climate change may lead to the thinning of shellfish shells due to increased acidity and affect the viability of some species, to the benefit of others. An increase in winter storms and sea-level rise could speed up coastal erosion, affecting communities, infrastructure and key cultural heritage sites or result in higher levels of flooding and harbour damage or impact the wave and tidal devices.

# **General Policy 3: Climate change**

The Plan will support development proposals that demonstrate:

- the mitigation measures taken to adapt to effects of climate change
- how they may impact upon climate change adaptation measures elsewhere
- how resilience has been built into the project over its lifetime

All proposals for development must minimise, as far as practicable, emissions of greenhouse gases and clearly demonstrate mitigation measures taken.

# **Information Box 6** Adaptation measures

Adaptation involves efforts to limit human vulnerability to climate change impacts through various measures, while not necessarily dealing with the underlying cause of those impacts. For example, the designation of Marine Protected Areas that safeguard saltmarshes, seagrass beds and kelp forests protects and enhances these long-term carbon sinks.

## Mitigation measures example

Mitigation involves reducing the magnitude of climate change by emissions and other carbon reductions and offsetting the effects of greenhouse gas emissions. A significant example in the PFOW area is the development of the wave and tidal energy projects as discussed in Sectoral Policy 4: Renewable energy.

#### **Justification**

- 157 Combatting the effects of climate change is a global issue. At a national level, there are legal requirements to ensure measures are taken to help reduce the effects of climate change, as outlined in the Climate Change (Scotland) Act 2009. This is supported by a key objective of the National Marine Plan.
- 158 By providing a Plan that ensures all development, considers its implications for climate change, but also allows flexibility by providing a wide suite of environmental issues for consideration, the Plan has tried to provide an adaptable framework for tackling the issues raised by climate change.

# Supporting spatial information

This policy is not supported by specific spatial information.

#### **Future considerations**

- 160 Effects of climate change such as sea-level rise, increase of invasive non-native species and algal blooms, along with changing food webs, may lead to significant changes in the natural environment, with associated positive and negative social and economic impacts.
- Climate change may increasingly affect coastal heritage assets and may impact on both the assets themselves and the related important tourism links. This could be of particular concern in Orkney.
- 162 Climate change will be a consideration in any subsequent regional marine plans, as per the Scottish Climate Change Adaptation Programme.

#### **Further information**

- <sup>1</sup> Marine Climate Change Impacts Partnership Annual Report Card http://www.mccip.org.uk/annual-report-card/2013/regional-snapshots.aspx
- <sup>2</sup> Climate Change (Scotland) Act 2009 http://www.legislation.gov.uk/asp/2009/12/contents
- <sup>3</sup> Climate Ready Scotland: Scottish Climate Change Adaptation Programme (2014)

http://www.gov.scot/Publications/2014/05/4669/downloads

4 Scotland's Climate Change Adaption Framework http://www.gov.scot/Topics/Environment/climatechange/scotlands-action/ adaptation/ AdaptationFramework

Rennie, A.F. & Hansom, J.D. (2011) Sea level trend reversal: Land uplift outpaced by sea level rise on Scotland's coast. *Geomorphology*, 125, 193-202

## **GENERAL POLICY 4A: NATURE CONSERVATION DESIGNATIONS**

## Background and context

The Pentland Firth and Orkney area hosts a diverse range of habitats and species that exist alongside geological features, coastal landscapes and seascapes. Furthermore, important sectors in the economy including, but not limited to, fisheries, renewable energy, aquaculture, tourism and recreation are dependent on these natural resources and associated ecosystems to thrive.

# Key legislation and policy guidance

- 164 Statutory international and national nature conservation designations represent the best examples of Scotland's habitats, plants and animals, rocks, fossils and landforms. Their protection and management will help to ensure that they remain in good health for all to enjoy.
- 165 The Habitats Directive (Council Directive 92/43/EEC on the conservation of natural habitats and of wild fauna and flora) was adopted in 1992. Along with the Birds Directive (see General Policy 4B: *Protected species*), they are the drivers for designation of areas known as 'Natura sites' or Special Areas of Conservation (SAC) and Special Protection Areas (SPA) respectively. This legislation covers not just the requirements for protected European (Natura) sites, but also for European Protected Species, as well as other aspects of the Directive. The Habitats Directive was translated into law in Great Britain by the Conservation (Natural Habitats, &c.) Regulations 1994, usually called 'the Habitats Regulations'. Ramsar sites are designated as internationally important wetlands. All Ramsar sites in Scotland are also either SPAs or SACs.
- 166 Sites of Special Scientific Interest (SSSI) are protected under the Nature Conservation (Scotland) Act 2004 and are those areas of land and water to the seaward limits of local authority areas considered to best represent our natural heritage. Many SSSIs are also Natura sites.

# **Information Box 7 Nature Conservation Marine Protected Areas**

The Strategy for Marine Nature Conservation in Scotland's Seas (2011) explains the approach being taken to develop a coherent network of nature conservation Marine Protected Areas. These will protect biodiversity and geodiversity but may still allow multiple uses of low-impact activities that do no damage to the ecological integrity of the sites.

Three PFOW MPAs, all located in Orkney: NW Orkney; Papa Westray and Wyre; and Rousay Sounds, were designated in summer 2014.

- 167 Seventeen nature conservation Marine Protected Areas (MPAs) have been designated under the Marine (Scotland) Act 2010 for sites in Scottish territorial waters. A further 13 have been designated in offshore waters under the Marine and Coastal Access Act 2009. These MPAs aim to protect a range of biodiversity or geodiversity features in their current state for the future, or to allow them to recover to the state in which they should be in order to remain healthy and productive. Marine Scotland has developed a draft management handbook¹ for nature conservation MPAs, which provides information on how management measures for these sites will be assessed and undertaken.
- 168 To complement statutory designations, local nature conservation designations identify important habitats and species in the local context<sup>2</sup> and aim to promote appropriate protection and management within these areas.

#### **Current status**

- There are numerous Natura sites and other designated sites with the PFOW area, with other sites under consideration. These have been assessed in the accompanying Sustainability Appraisal. In summary, much of the Caithness coast and many Orkney Islands are designated Special Protection Areas (SPA) to conserve their bird life. In addition, work is ongoing to complete the SPA network at sea to meet the needs of seabirds and waterfowl. A draft suite of marine Special Protection Areas (dSPAs), including two sites within the Plan area, has been developed for consideration by the Scottish Government. Formal consultation on those dSPAs confirmed for progression by Scottish Ministers is anticipated in 2015. Proposed SPAs taken forward for public consultation will be given policy protection from that point. For the avoidance of doubt, reference to the dSPAs in this draft Plan does not give dSPAs any formal policy protection status.
- 170 General Policy 4A: *Nature conservation designations* below sets out the nature conservation designations that will be taken in account in the assessment of development proposals that require authorisation or enforcement decisions by a public authority. The policy explains how proposals will be assessed, the required assessment processes and the factors that will be taken into account in the determination of relevant consent applications. This demonstrates that whilst additional mitigation or information may be required, designated sites may be able to accommodate some sustainable development or activities.
- 171 Designated sites outwith the PFOW boundary may need to be considered by developers where the impact of relevant pressures overlaps with the site or, in the case of Natura sites, there is connectivity with the qualifying mobile species. Data on all marine designated sites are available on NMPi.

#### **Pressures**

172 The pressures on designated sites are similar to those discussed in General Policy 1C: Safeguarding the marine ecosystem (e.g. climate change, sea-level rise, competition for space and/or resources) but due to the higher level of protection granted to them, they require a more robust application of safeguards. For example, in relation to Natura sites, most major developments are likely to be subject to a Habitats Regulations Appraisal (HRA) and therefore may require an accompanying Appropriate Assessment if a Likely Significant Effect is identified during the assessment process. Scottish Natural Heritage will be consulted to advise the competent authority on the HRA.

# **General Policy 4A: Nature conservation designations**

The Plan will support development and activities where due regard is given to the importance of international, national and locally designated nature conservation sites.

#### Internationally designated sites

Development likely to have a significant effect on a site designated or proposed to be designated as a SPA, SAC (collectively known as Natura 2000 sites) or a Ramsar site, alone or in combination and not directly connected with, or necessary to the conservation management of that site, must be subject to an Appropriate Assessment in order to assess the implications for the site's conservation objectives.

The development will only be permitted in circumstances where the assessment ascertains that:

- it would not adversely affect the objectives of the designation or the integrity of the site; or
- there is no alternative solution; and
- there are imperative reasons of over-riding public interest, including those of a social or economic nature.

#### Nationally designated sites

Development that affects a Nature Conservation Marine Protected Area (NC MPA) will only be permitted where it can be demonstrated to the satisfaction of the relevant public authority that the proposal will not significantly hinder the achievement of the conservation objectives of the NC MPA. Where there is no alternative that would have a lesser impact on the conservation objectives of the NC MPA and the public benefit outweighs the environmental impact, the applicant will arrange for measures of equivalent environmental benefit to offset the anticipated damage.

Development that affects a SSSI or GCR site will only be permitted where (for SSSIs) the objectives of designation and overall integrity of the area, or (for GCR sites) the reasons for selection, will not be compromised, or where significant adverse effects on the qualities for which the area has been designated/selected are clearly outweighed by social, environmental or economic benefits of national importance.

Continued on next page

General Policy 4A: Nature conservation designations continued

## Locally designated sites

Development that affects a Local Nature Conservation Site (LNCS) or Local Nature Reserve (LNR) will only be permitted where can be demonstrated to the satisfaction of the consenting authority that any significant adverse impact on the integrity of the site, or the qualities for which it has been designated, have been appropriately addressed or mitigated or any such impact is clearly outweighed by social, environmental or economic benefits and there is no satisfactory alternative.

In addition, in all cases where development affecting a nature conservation sites can be consented, satisfactory mitigation measures will be required to minimise any potential adverse impacts during the construction, lifetime and decommissioning of the development.

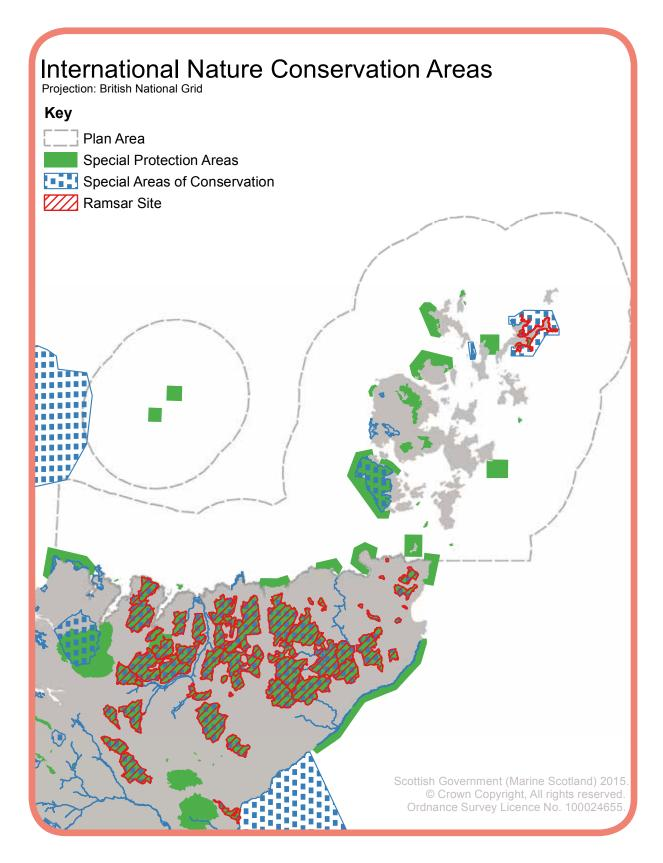
Where the impact of a development on an international, national or local natural heritage resource are uncertain, but there are good scientific grounds that significant irreversible damage could occur, the precautionary principle will apply.

#### **Justification**

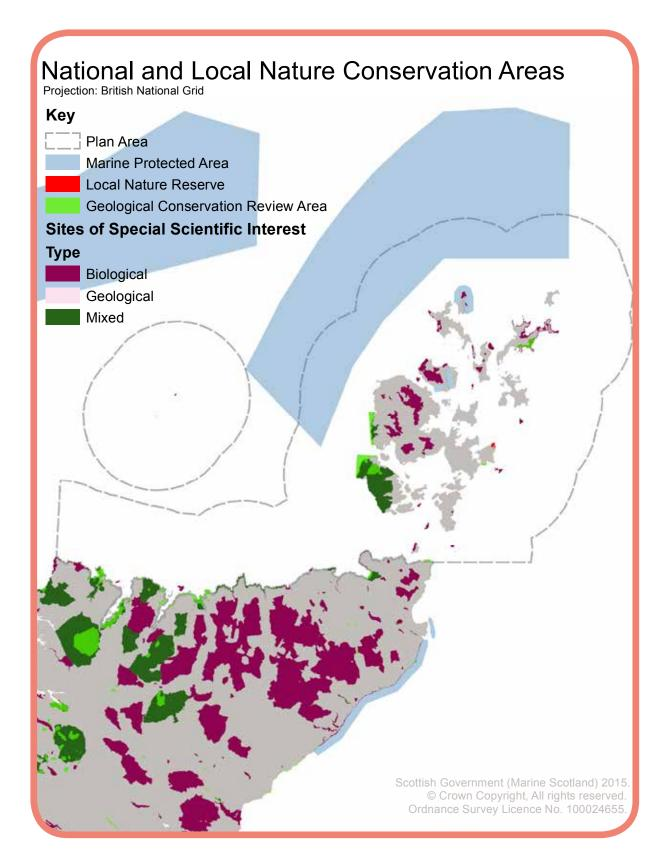
173 There is a statutory requirement to protect designated sites from inappropriate development.

## **Supporting spatial information**

174 The supporting spatial information identifies the location of the nature conservation designations within the Plan area. Nature conservation designations that straddle the Plan's terrestrial boundary (mean high water springs) are also identified.



Map 2: Nature conservation areas established under international legislation in the PFOW area including Special Protection Area, Special Area of Conservation and Ramsar sites.



Map 3: Nature conservation areas established under national and local legislation in the PFOW area including Marine Protected Areas, Sites of Special Scientific Interest (including Geological Conservation Review Areas) and Local Nature Reserves.

#### **Future considerations**

175 The continued protection of designated sites should help ensure that the natural assets they contain are safeguarded for the future. As new research and information becomes available, the subsequent regional marine plans can be updated.

#### **Further information**

#### <sup>1</sup> Draft MPA Management Handbook

http://www.gov.scot/Topics/marine/marine-environment/mpanetwork/ engagement/ ManagementHandbook

#### <sup>2</sup> Orkney Natural Heritage Supplementary Guidance

http://www.orkney.gov.uk/Files/Planning/Development-and-Marine-Planning/Related-Planning-to-2014/Natural Heritage SG.pdf

#### A Strategy for Marine Nature Conservation in Scotland's Seas (2011)

http://www.gov.scot/Topics/marine/marine-environment/Conservationstrategy/ marineconstrategy

#### **Scottish Natural Heritage: Protected Areas**

http://www.snh.gov.uk/protecting-scotlands-nature/protected-areas/

#### Scottish Natural Heritage: Sitelink

http://gateway.snh.gov.uk/sitelink/

#### **Orkney Local Development Plan**

http://www.orkney.gov.uk/Service-Directory/O/Orkney-Local-Development-Plan.htm

#### Caithness and Sutherland Local Development Plan

http://www.highland.gov.uk/info/178/local and statutory\_development\_plans/283/ caithness and sutherland local development plan

# Orkney Islands Council policy principles on new national or international environmental, natural heritage or marine related designations

http://www.orkney.gov.uk/Council/C/general-meeting---3-march-2015.htm (Click on the minute of the 3 March 2015 General Meeting of the Council in the Related Downloads column, policy principles are presented at Item 8.2.1).

#### **GENERAL POLICY 4B: PROTECTED SPECIES**

### **Background and context**

176 While some species are protected within or through association with designated sites (see General Policy 4A: *Nature conservation designations*), other species are protected wherever they occur, with different levels of protection afforded depending on the legislative mechanism. The potential for impacts upon a legally-protected species is an important consideration, requiring steps to establish their presence, assess impacts and apply any appropriate mitigation and or licensing.

# Key legislation and policy guidance

177 Some marine species, including many seabirds, have protection under the Wildlife and Countryside Act 1981¹ and the EU Birds Directive², whilst other endangered species are classed as European Protected Species. Of particular relevance in the PFOW, all cetacean species, marine turtles and otters are given protection under the Conservation (Natural Habitats, &c.) Regulations 1994³ (as amended) as European Protected Species. As these are mobile species, particular care is required when any development may impact on their migratory routes or key feeding or calving areas, as the animals are unlikely to be present all year round. Depending on the activity, a licence is required from either Marine Scotland or SNH, if the animals are likely to be injured or disturbed.

# Information Box 8 Seal haul-out areas

Seal haul-outs are locations on land where seals come ashore to rest, moult or breed. These areas, designated under the Marine (Scotland) Act, protect seals from harassment and are in addition to any SACs designated for seals. There are a number of such sites, especially around Orkney, that would require careful consideration from any development.

- 178 The Marine (Scotland) Act 2010 makes specific provision for the conservation of seals. However, to protect the health and welfare of farmed fish, Scottish Ministers may grant a licence authorising the killing or taking of seals.
- 179 The Wildlife and Natural Environment Act (WANE) 2011<sup>4</sup>, among other things, amends the provisions for basking sharks under the Wildlife and Countryside Act by providing for a licensing requirement. It also affords greater protection to wild birds, creates a new regime for regulating invasive and non-native species (see General Policy 9: *Invasive non-native species*) and makes changes to the protected species licensing. Although under domestic rather than European legislation, the requirements are very similar to those for European Protected Species. In addition, the Sharks, Skates and Rays (Prohibition of fishing, landing, and transhipment) Order 2012<sup>5</sup>, offers protection to these species, which is relevant to recreational anglers as well as commercial fishing.

#### **Current status**

Data from the Marine Atlas shows the overall status of protected species in the north Scotland coast is not positive, with concerns regarding most mapped species. Whilst the distribution of some protected species may be reasonably well understood, there may be a lack of knowledge on, for example, species ecology or behaviour. The main issues are assessed in the Strategic Environmental Assessment and discussed in the accompanying Sustainability Appraisal.

### **Pressures**

181 The pressures on protected species include changes in their environment due to climate change and fishing and disturbance from increasing development of marine areas. Some species will be particularly vulnerable to competition from invasive non-native species (see General Policy 9: *Invasive non-native species*), which may lead to competition for food resources or habitat.

## **General Policy 4B: Protected species**

The Plan will not support development or activities that would likely have an adverse effect on a European Protected Species unless the relevant consenting or planning authority is satisfied:

- there is no satisfactory alternative;
- the development is required for preserving public health or public safety or there are other imperative reasons of overriding public interest; and
- the development would not be detrimental to the maintenance of the population of a European Protected Species concerned at a favourable conservation status in its natural range.

Where the impacts of a development or activities on an internationally or nationally protected species are uncertain, but there are good scientific grounds that significant irreversible damage could occur, the precautionary principle will apply.

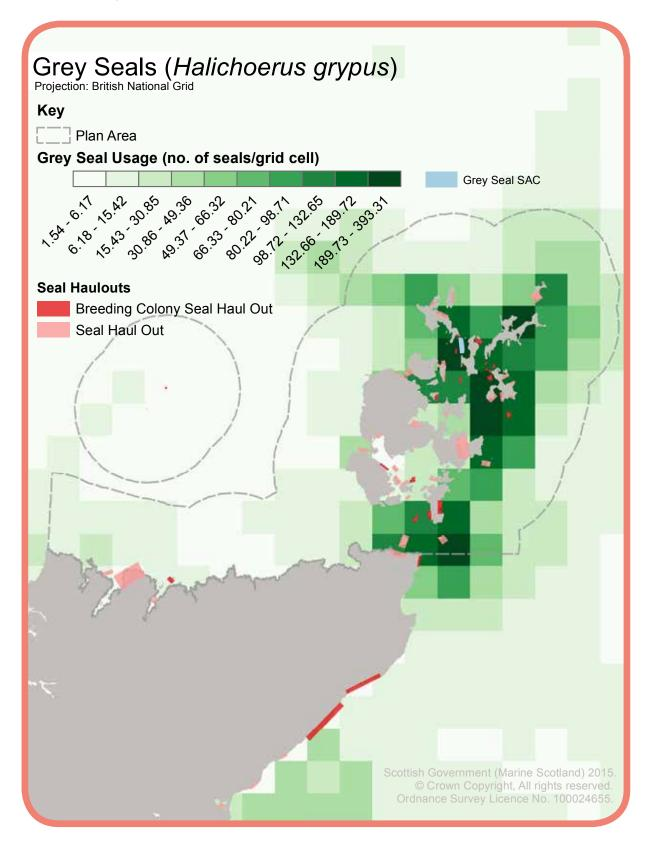
Development and activities will only be permitted where they comply with any licence granted by the appropriate authority required for the purpose of species protection.

Development likely to have an adverse effect on other species protected under current wildlife legislation, individually and/or cumulatively will only be permitted if those effects can be mitigated to the satisfaction of the relevant consenting or planning authority, or if they are satisfied that legislative requirements to proceed can be met.

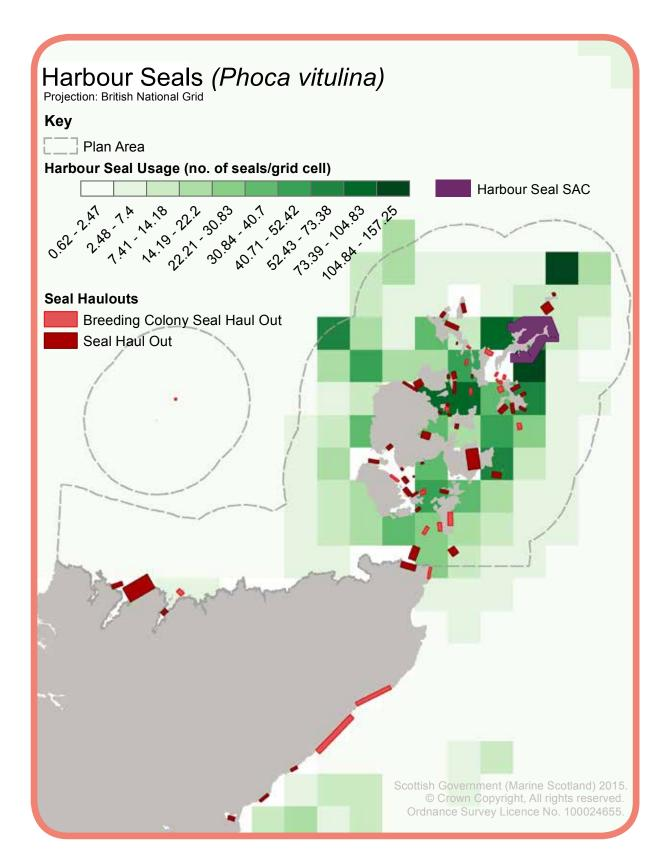
#### **Justification**

182 There is a statutory requirement to protect protected species from inappropriate development.

# **Supporting spatial information**



Map 4: Grey seal 'usage' and haul-out sites. Grey seal 'usage' has been calculated by scaling the patterns recorded by electronically-tagged seals to the population level. Population levels have been calculated by aerial survey at seal haul-out sites. Data calculated by the Sea Mammal Research Unit.



Map 5: Harbour seal 'usage' and haul-out sites. Harbour seal 'usage' has been calculated by scaling the patterns recorded by electronically-tagged seals to the population level. Population levels have been calculated by aerial survey at seal haul-out sites. Data calculated by the Sea Mammal Research Unit.

#### **Future considerations**

183 Subsequent regional marine plans will provide continued support for protected species. The evolving MPA process should show in due course how effectively protection measures are working.

#### **Further information**

### <sup>1</sup> Wildlife and Countryside Act 1981

http://www.legislation.gov.uk/ukpga/1981/69/contents

#### <sup>2</sup> EU Birds Directive

http://eur-lex.europa.eu/legal-content/EN/TXT/?uri=CELEX:32009L0147

#### 3 The Conservation (Natural Habitats &c.) Regulations 1994

http://www.legislation.gov.uk/uksi/1994/2716/contents/made

## <sup>4</sup> The Wildlife and Natural Environment Act (WANE) 2011

http://www.legislation.gov.uk/asp/2011/6/contents

# <sup>5</sup> The Sharks, Skates and Rays (Prohibition of fishing, landing and transhipment) Order 2012

http://www.legislation.gov.uk/ssi/2012/63/contents/made

#### **Marine Strategy Framework Directive**

http://www.msfd.eu/

#### **Protected Species**

http://www.snh.gov.uk/protecting-scotlands-nature/protected-species/

#### **Marine Protected Areas**

http://www.gov.scot/Topics/marine/marine-environment/mpanetwork

#### **National Biodiversity Network**

http://www.nbn.org.uk/

#### Seal haul-out maps

http://www.gov.scot/Topics/marine/marine-environment/species/19887/20814/ maps

#### **GENERAL POLICY 4C: WIDER BIODIVERSITY**

## Background and context

- 184 Biodiversity includes all living things and their habitats. Whilst some species and habitats have specific protection, as discussed in the policies above, the rest of biodiversity forms the bulk of the ecological interests in the PFOW area. This local biodiversity is important as it underpins the distinctive characteristics of the region.
- The various broad habitat types support specific communities of species. For example, a sandy beach will support an array of marine worms and crustaceans whilst the marine water column will have a diverse mix of plankton, crabs and fish, amongst other species. Many of these species are interdependent on each other in complex food webs and habitat requirements at different stages of their life-cycle development.

# **Information Box 9 Priority Marine Feature example: Serpulid worm** (Serpula vermiculari)

This animal is both a protected species and habitat due its ability to form aggregations. The Serpulid worm is a beautiful marine tubeworm with a showy crown of feathery tentacles, bright red, pink and orange, contrasting with its hard white tubes. Individual worms have an almost worldwide distribution, including the PFOW, but in a few places, hundreds of them grow together forming bush like structures or 'reefs'.

General Policies 4A Nature conservation designations and 4B Protected species addressed designated sites and protected species, respectively. The Priority Marine Features (PMF) list<sup>1</sup>, adopted by Scottish Ministers in summer 2014, is relevant to these in that subsets of the PMF list are also either protected features of Marine Protected Areas, and/or legally protected species (e.g. cetaceans). In other circumstances, and of relevance to this policy, PMFs should be considered as 'wider biodiversity' of recognised importance. Other biodiversity interests may also be regionally or locally relevant, and a general biodiversity duty applies to all public bodies (overleaf), but the PMF list provides a focus for conservation efforts across Scottish waters.

# Key legislation and policy guidance

- Wildlife and Countryside Act 1981 (as amended)<sup>2</sup> protects many species in Scotland. In addition, elements of wider biodiversity have some statutory protection under what is generally termed the 'Biodiversity Duty' of the Nature Conservation (Scotland) Act 2004<sup>3</sup>. This places a duty on every public body and office-holder to "further the conservation of biodiversity so far as is consistent with the proper exercise of those functions". This duty is supported by the Scotlish Biodiversity Strategy (2004)<sup>4</sup> and the subsequent 2020 Challenge for Scotland's Biodiversity (2013)<sup>5</sup>, both of which contain marine chapters.
- The UK Biodiversity Action Plan<sup>6</sup> list identifies species and habitats that are conservation priorities in the UK. The Scottish Biodiversity List<sup>7</sup> is a list of animals, plants and habitats that Scottish Ministers consider to be of principal importance for biodiversity conservation in Scotland. The purpose of the list is to help public bodies carry out their Biodiversity Duty by identifying the species and habitats which are the highest priority for biodiversity conservation in Scotland. The formation of the Scottish Priority Marine Features list has considered these and other lists (e.g. IUCN red list) to identify habitats and species considered to be particular marine nature conservation priorities in Scottish waters.
- 189 At a more local level, Orkney, Caithness and Sutherland each have Local Biodiversity Action Plans that support actions to protect the marine or coastal environment.

# Information Box 10 Wild salmonids

#### Salmon (Salmo salar)

An objective of the National Marine Plan is to maintain healthy salmon (and diadromous fish) stocks. This, therefore, requires effective management of both marine and freshwaters, i.e. an integrated approach. In the freshwater environment, some rivers are designated as a Special Area of Conservation (SAC) to protect salmon in the freshwater part of their life-cycle. To complement this, salmon are now designated as a Priority Marine Feature for the marine part of their life-cycle.

#### Trout (Salmo trutta)

The sea trout is a brown trout that migrates to the sea for a part of its life cycle, returning to freshwater burns to spawn. During its sea phase, it tends to transit close to the shore. Sea trout is a Priority Species in the UK Biodiversity Action Plan list, the Scottish Biodiversity List and is a Priority Marine Feature.

#### Current status

190 Some areas of the PFOW coastal and marine habitats are relatively undisturbed, offering refuge to a variety of species. Data on the status of species not covered by international or national designations are harder to determine as survey coverage is often poor or infrequent. However, some groups of animals such as seabirds are relatively well studied and new developments, such as marine renewable energy proposals, are required to undertake various surveys prior to commencement.

#### **Pressures**

The pressures on wider biodiversity are not always easy to define as many of the species and habitats have no formal monitoring mechanism. However, it is likely that they will be similar to those of General Policy 4B: *Protected species* above, e.g. climate change, fishing.

# **General Policy 4C: Wider biodiversity**

The Plan will not support development and activities that result in a significant adverse effect on the status of Priority Marine Features.

Where development or activities are likely to have an adverse impact on species of regional or local importance to biodiversity, proposals should demonstrate:

- the public benefits at a local level clearly outweigh the value of the habitat for biodiversity conservation;
- the development or activity will be sited and designed to minimise adverse impacts on environmental quality, ecological status or viability; and
- any impact will be suitably mitigated.

#### **Justification**

192 This policy gives protection to habitats and species even when they are not associated with specifically-designated nature conservation sites. It promotes enhancement measures for local biodiversity and ecosystem function. It therefore ensures the Plan contributes to meeting the Biodiversity Duty as required under the Nature Conservation (Scotland) Act 2004.

# Supporting spatial information

This policy is not supported by specific spatial information.

#### **Future considerations**

194 Subsequent regional marine plans will be able to provide more detailed information on local biodiversity as ongoing research data becomes available.

#### **Further information**

#### <sup>1</sup> Priority Marine Features

http://www.snh.gov.uk/protecting-scotlands-nature/priority-marine-features/priority-marine-features/

#### <sup>2</sup> Wildlife and Countryside Act 1981 (as amended in Scotland)

http://www.snh.gov.uk/protecting-scotlands-nature/protected-species/legal-framework/wca-1981/

# 3 Nature Conservation (Scotland) Act 2004

http://www.legislation.gov.uk/asp/2004/6/contents

#### <sup>4</sup> Scottish Biodiversity Strategy

http://gov.scot/Publications/2004/05/19366/37250

#### <sup>5</sup> 2020 Challenge for Scotland's Biodiversity

http://www.gov.scot/Publications/2013/06/5538/downloads#res425276

#### <sup>6</sup> The UK Biodiversity Action Plan

http://jncc.defra.gov.uk/ukbap

#### <sup>7</sup> Scottish Biodiversity List

http://www.gov.scot/Topics/Environment/Wildlife-Habitats/16118/Biodiversitylist/SBL

#### **Orkney Local Biodiversity Action Plan**

http://www.orkney.gov.uk/Service-Directory/L/Local-Biodiversity-Plan.htm

#### Caithness Local Biodiversity Action Plan

http://www.caithnessbiodiversity.org.uk/

### **Sutherland Local Biodiversity Action Plan**

http://www.sutherlandpartnership.org.uk/Sutherland-Partnership-Biodiversity-Group-g.asp

#### **GENERAL POLICY 4D: LANDSCAPE AND SEASCAPE**

### **Background and context**

195 The Plan area features a wide range of landscapes and seascapes, which are fundamental elements of people's enjoyment of the coastal and marine environment. The quality of this coastal landscape has been recognised by national and local designations. The National Scenic Area (NSA) in Orkney (Hoy and West Mainland) and along the north coast of Scotland (Kyle of Tongue) both recognise the outstanding scenic and landscape value of the area as a national resource to be protected and managed. In both areas the value of the coastal character is intrinsic to many of the Special Qualities of the NSA. Specifically in Orkney, the unique coastal character contributes to the Location Specific Qualities of the setting to Stromness. On a local level, Highland Council has five Special Landscape Areas in the PFOW area.

# Key legislation and policy guidance

The recently completed wildness mapping by Scottish Natural Heritage (SNH) has identified a series of Wild Land Areas (WLA)1, which display consistently strong physical and perceptual attributes of wildness. The high sensitivity of this important resource is established through Scottish Planning Policy and thus afforded protection at a national level. Wild Land Area 41 Hoy (WLA) centres on the central upland area of Hoy comprising Knap of Trowieglen and Withl Gill, extending west to incorporate the dramatic cliff coastline extending south between Rackwick and Little Rackwick. Along the north coast landscapes of Scotland, of the four WLAs that are defined in varying proximity to the coast: WLA 37 Foinaven – Ben Hee and WLA 40 Cape Wrath both have a coastal component. Citations with detailed descriptions and sensitivities for each WLA are currently being drafted by SNH.

The Scottish Government is committed to implementing the principles of the European Landscape Convention, which applies an 'all landscapes approach' and although it does not specifically define seascape this should be taken as meaning 'landscapes with views of the coast or sea and the adjacent marine environment with cultural, historical and archaeological links to each other'.

#### Current status

198 For the PFOW area the landscape and coastal character are assessed at a regional scale within the Orkney landscape character assessment (1988)<sup>2</sup> and Caithness and Sutherland landscape character assessment (1998)<sup>3</sup> reports. These studies identify a series of landscape character types and island character areas, providing descriptions with a consideration of pressures for change and management guidance. This characterisation work can be used as an initial baseline to inform judgements on the capacity for the existing landscape and seascape to accommodate new development proposals which should be assessed for every proposed development. It should be noted that landscape and seascape can be perceived from the sea as well as from the land, e.g. from ferries, fishing boats, cruise liners and recreational vessels.

199 Established professional methodologies exist for the assessment of coastal character, landscape/seascape and visual impact assessment, and assessment of impact on national resources including the NSAs and WLAs.

#### **Pressures**

- Development or use of the marine environment is not precluded but should take account of the effects on landscape, seascape and visual impacts, all of which will vary according to the type of activity, its location and its setting and any established sensitivities.
- 201 Landscape and seascape can be sensitive to inappropriate development and consenting authorities should ensure the potential effect, including the cumulative effect, of developments are considered when deciding planning applications, works licences and marine licences. Landscape and seascapes are protected and managed from incremental change and development that are inappropriate in both the type and siting of the development as well as aspect of scale and design.

# **General Policy 4D: Landscape and seascape**

The siting and design of any proposed development should demonstrate how the proposal takes into account visual impact and existing character and quality of landscape and seascape.

Development and activities that affect National Scenic Areas (NSAs), Wild Land Areas (WLAs), National Parks, World Heritage Sites and Special Landscape Areas (SLAs) should only be permitted where:

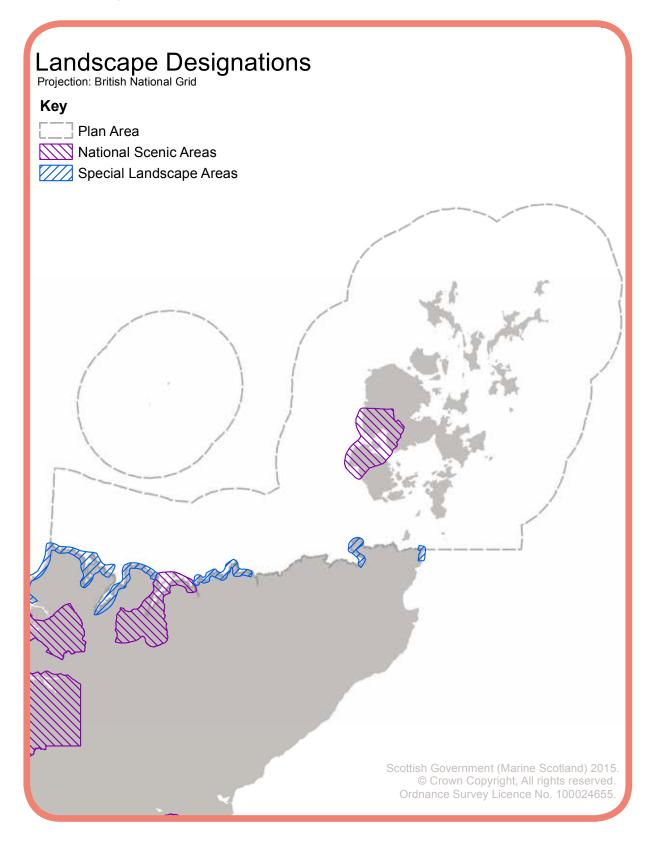
- they will not adversely affect the integrity of the area or its special qualities for which it has been designated; or
- any significant adverse effects are clearly outweighed by social, environmental or economic benefits of national importance for NSAs and local importance for SLAs.

Where a development could impact on qualities of coastal wildness, largely undeveloped coast, areas subject to significant constraints or largely unspoiled and isolated areas of coast, Scottish Planning Policy should be considered when planning and for decision-making.

### **Justification**

202 Landscape and seascape change is inescapable. The recognition of this often highly sensitive and valuable resource is translated into this policy, which aims to maintain and enhance the distinctive character in Orkney and the north Caithness and Sutherland coast, whilst facilitating positive change. Different landscapes and seascapes will have differing capacities to accommodate new development and the siting and design of development should be informed by local landscape and coastal character. Some of the most sensitive areas may have little or no capacity to accept new development and should be protected from inappropriate development. Careful planning and design should encourage innovative positive development, whilst avoiding or minimising adverse effects.

# **Supporting spatial information**



Map 6: Protected areas designated for their special landscape value.

#### **Future considerations**

203 Consideration will need to be given to managing potential landscape/ seascape and visual impacts of commercial development of marine renewables and associated onshore infrastructure, such as sub-stations, both in terms of the scale and magnitude of change. Cumulative impacts, both within similar developments and between different types of development and those arising across the land/sea boundary (for example multiple sub-station developments associated with offshore renewables, onshore renewables and grid infrastructure upgrades) will need to be managed. Effective communication between different consenting authorities and organisations will be key to this. The impact of design in managing landscape/ seascape and visual impacts and associated potential conflicts between sectors should also be taken into account.

203 There will be ongoing lessons learned as new industries such as marine renewables develop and it is important that marine planning takes into account the ongoing professional development of methodologies for coastal and seascape characterisation and assessment. Of most direct relevance to this pilot Plan it should be noted that SNH's draft Coastal Character Assessment Methodology is about to go out for consultation.

#### **Further information**

#### <sup>1</sup> SNH Wild Land Area Map

http://www.snh.gov.uk/protecting-scotlands-nature/looking-after-landscapes/ landscape-policy-and-guidance/wild-land/mapping/

- <sup>2</sup> Land Use Consultants 1988. Orkney landscape character assessment. Scottish Natural Heritage Review No. 100.
- <sup>3</sup> Stanton, C. 1998 Caithness and Sutherland landscape character assessment. Scottish Natural heritage review No. 103.

# **Local Development Plans and Supplementary Guidance**

#### **Highland:**

http://www.highland.gov.uk/info/178/local\_and\_statutory\_development\_plans/199/ highland-wide local development plan

http://www.orkney.gov.uk/Service-Directory/O/Orkney-Local-Development-Plan.htm

#### **Scottish Planning Policy**

http://www.gov.scot/Publications/2014/06/5823

Institute of Environmental Management and Assessment (IEMA) and Landscape Institute – Guidelines for Landscape and Visual Impact Assessment http://www.iema.net/news/glvia3-guidelines-now-available

# Scottish Natural Heritage and the Countryside Agency – Guidance for **Landscape Character assessment**

http://www.snh.org.uk/wwo/sharinggoodpractice/CCI/cci/guidance/Main/Content.htm

# **Scottish Natural Heritage – Information and guidance**

http://www.snh.gov.uk/protecting-scotlands-nature/looking-after-landscapes/

#### **GENERAL POLICY 4E: GEODIVERSITY**

# **Background and context**

205 The PFOW area is particularly rich in geodiversity. It comprises a variety of landscape and seabed features that contribute to our valued natural heritage resources. Its geological heritage is of significant scientific quality, which is of great educational value. It is also of particular importance in terms of its rarity and aesthetic appeal.

Geodiversity provides services such as freshwater and mineral resources; it helps regulate the climate and contributes to carbon seguestration and soil formation. It is therefore a key component of our marine and coastal ecosystems.

#### **Information Box 11**

Geodiversity is defined as a variety of geological environments, phenomena and processes that make those landscapes, rocks, minerals and soils, which in turn provide the framework for biodiversity. World class examples of geodiversity can be found in the NW Sutherland Geodiversity Park.

# Key legislation and policy guidance

207 Scotland's Geodiversity Charter<sup>1</sup> sets out why geodiversity is important, and presents a vision that geodiversity is recognised as an integral and vital part of our environment, economy, heritage and future sustainability to be safeguarded for existing and future generations in Scotland.

#### **Current status**

208 Orkney and northern Caithness are largely made up of beds of siltstone and sandstone. These were laid down around 370 million years ago during the Devonian Age when the area was part of a vast freshwater lake therefore are particularly rich in fish fossils. The whole of Sutherland is rich in geological variety, with rock formations spanning over 2,800 million years. North Sutherland is mainly composed of relatively soft schist and granulite, interspersed with harder rock masses.

209 Highland Council is a signatory to the Geodiversity Charter and supports the work of the North West Highland Geodiversity Park.

#### **Pressures**

210 The pressures on marine geodiversity can be from developments such cable-laying, oil and gas developments and onshore elements of renewable energy developments. Climate change and sea-level rise can also erode geological features.

# **General Policy 4E: Geodiversity**

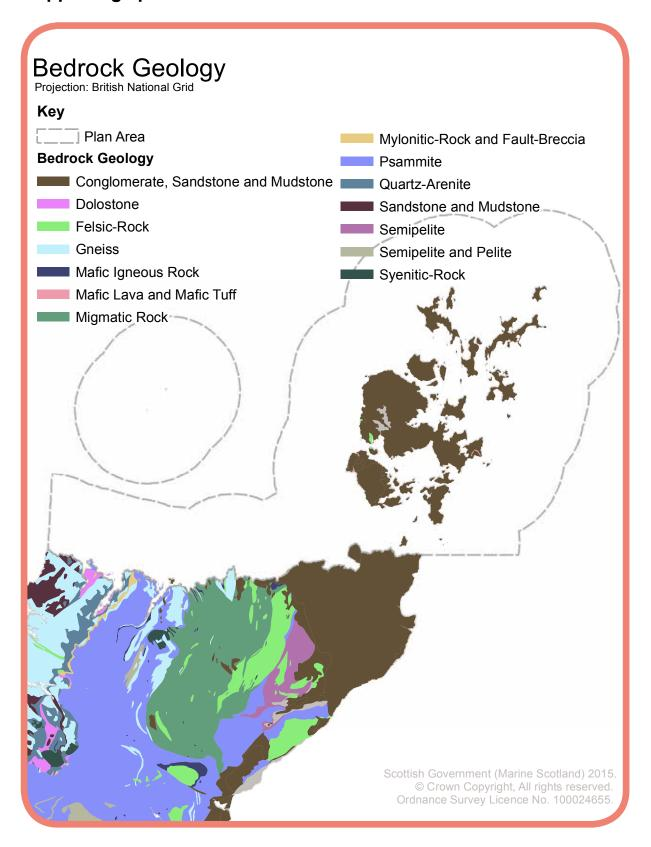
Development and activities may only be supported by this Plan where they:

- do not have a significant adverse effect on geodiversity interests of international, national and regional/local importance;
- provide mitigation to minimise any adverse effects on such features.

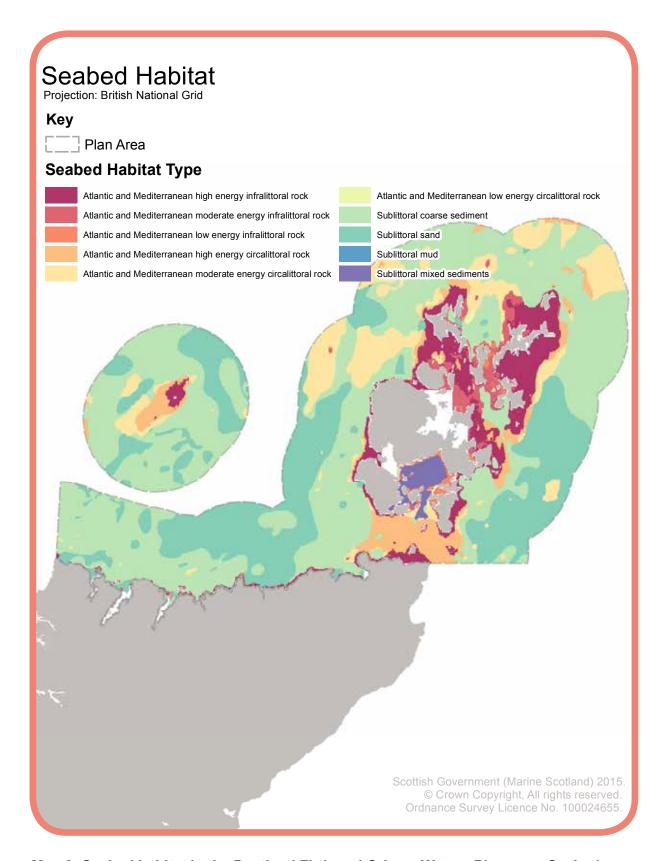
#### **Justification**

211 Geodiversity contributes to a variety of essential provisioning services, e.g. water circulation and habitat for species, therefore its protection underpins most marine development and activities.

# **Supporting spatial information**



Map 7: Bedrock geology of the Pentland Firth and Orkney Waters area.



Map 8: Seabed habitat in the Pentland Firth and Orkney Waters Plan area. Seabed habitats are classified according to the European Nature Information System (EUNIS) habitat classification system.

#### **Future considerations**

212 Issues such as climate change and changing priorities may alter the approaches taken to protect geodiversity.

#### **Further information**

<sup>1</sup> Scotland's Geodiversity Charter http://scottishgeodiversityforum.org/charter/

#### **NW Sutherland Local Geodiversity Action Plan**

http://www.sutherlandpartnership.org.uk/Theme-5-Natural-resources-g.asp

Scotland's Geodiversity: Development of the Basis for a National Framework http://www.snh.gov.uk/publications-data-and-research/publications/search-thecatalogue/publication-detail/?id=1735

# Assessing the sensitivity of geodiversity features in Scotland's seas to pressures associated with human activities

http://www.snh.gov.uk/publications-data-and-research/publications/search-thecatalogue/publication-detail/?id=2036

#### **GENERAL POLICY 5A: WATER ENVIRONMENT**

### **Background and context**

- 213 The water environment (inland, coastal and marine) is an important asset that provides habitat to support wildlife and ecosystems. It is used as a resource for a wide range of activities such as fisheries, recreation, tourism, aquaculture and the energy industry.
- 214 It is important that the water environment is protected to ensure that the ecological and environmental quality is maintained and, where possible, improved. This protection should enable continued, sustainable use for wildlife and the wide range of other activities that take place in the water environment.

# Key legislation and policy guidance

- There are a number of key pieces of legislation that aim to ensure the sustainable management and protection of inshore and offshore waters.
- The Water Framework Directive (WFD)¹ requires member states to achieve "good ecological status/potential" for all waters out to three nautical miles by 2015. The river basin management plan for the Scotland river basin district sets out how river-basin planning objectives will be implemented and timescales for implementation. Where improvements are likely to take longer, then extended objectives deadlines can be set over two further river-basin planning cycles, to 2021 and 2027. For those water bodies currently at good or better status then the objective is to prevent deterioration.
- 217 The WFD was transposed into Scottish law by the Water Environment and Water Services (Scotland) Act (WEWS) 2003<sup>2</sup>. The Water Environment (Controlled Activities) (Scotland) Regulations 2011<sup>3</sup> provide a mechanism for obtaining authorisation to carry out certain activities which may affect Scotland's water environment.
- 218 The Marine Strategy Framework Directive (MSFD)<sup>4</sup> aims to achieve "good environmental status" (GES) in Europe's seas by 2020. The Directive was transposed into Scottish law by the Marine Strategy Regulations 2010<sup>5</sup>. The MSFD assessments are carried out at subregion level, i.e. the Greater North Sea and the Celtic Seas. MSFD marine waters are from three nautical miles to the extent of the UK jurisdiction.

# **Information Box 12 Water Framework Directive (WFD)**

The objectives of the WFD are to prevent deterioration and promote improvements in the water environment, in order that all water bodies achieve Good Ecological Status by 2015. River Basin Management Plans have been produced to help meet the aims of the Directive.

- 219 The Urban Waste Water Treatment Directive sets out timetables for the implementation of appropriate treatment for sewage discharges which, for example, would require secondary treatment for all sizeable communities unless the discharge is to highly dispersive receiving waters.
- The EU Shellfish Waters Directive aims to improve the quality of water where shellfish grow. In Scotland, the Scottish Environmental Protection Agency (SEPA) is the competent authority for delivering the water quality standards laid down in the Directive. There are three Shellfish Water Protected Areas in the PFOW area (Bay of Firth, Kyle of Tongue and Loch Eriboll) and these will be subject to a Pollution Reduction Plan (PRP).
- Compliance with the Shellfish Waters Directive in itself will not ensure the protection of public health. This is the objective of the Shellfish Hygiene Directive and, in Scotland, this Directive and its associated regulations (Food Safety (Fishery Products and Live Shellfish) (Hygiene) Regulations 1998) are the responsibility of the Food Standards Agency (FSA). Part of this responsibility includes designating shellfish harvesting areas.
- 222 Regulation (EC) 853/20048 specifies the health conditions for the production and placing on the market of live bivalve molluscs, tunicates, echinoderms and marine gastropods. Under Regulation (EC) 854/20049, the Food Standards Agency Scotland must establish the location and fix the boundaries of shellfish harvesting areas. Thereafter, the boundaries can only be amended as deemed necessary by a sanitary survey. It should be noted that local authority environmental health departments also have a role in the regulation of the shellfish industry.

#### Current status

- 223 Currently, all water bodies in the Plan area are at "good ecological status" and any development or use of the marine environment should not cause a deterioration in this status.
- 224 The three Shellfish Water Protected Areas in the PFOW area have been sampled for compliance with the Shellfish Waters Directive and all had an overall pass result for the years 2011-2013.
- The classification of shellfish harvesting areas can change and the most up-to-date information can be obtained by contacting the FSA. In November 2014, there were no harvesting areas in Orkney. Kyle of Tongue had a classification of A for Pacific oysters and Rabbit Islands in the same area had a classification of B for razors. Category A sites are of the highest standard and means that shellfish can go directly for human consumption. Category B requires that shellfish must be depurated, heat-treated or re-laid prior to human consumption.
- 226 Work undertaken by Scottish Water aims to protect and enhance the water environment through the most cost-effective and sustainable approach. This work is underpinned by sound science and evidence to ensure that only measures resulting in a measurable environmental benefit are undertaken

There are European Commission designated Bathing Beaches at Dunnet Bay and Thurso<sup>10</sup>. In 2013, both these sites met the more stringent guideline quality standards set out in the Bathing Waters Directive and the standard of these beaches should be maintained and, where possible, improved.

#### **Pressures**

- The water environment is used for a wide variety of purposes, not all of which are compatible, e.g. shellfish harvesting areas and waste water treatment and discharge. The use and treatment of water is subject to strict regulation and water quality has improved over time.
- The multiple uses of the water environment can cause issues, e.g. people taking part in water sports do not want the water to pose a risk to health. Careful planning is required to ensure that incompatible activities are not located in the same area, e.g. development of an incompatible activity near an established legitimate activity, such as a licensed discharge, may lead to requirements for enhanced levels of treatment above and beyond that agreed and set out in the licence.

# **General Policy 5A: Water environment**

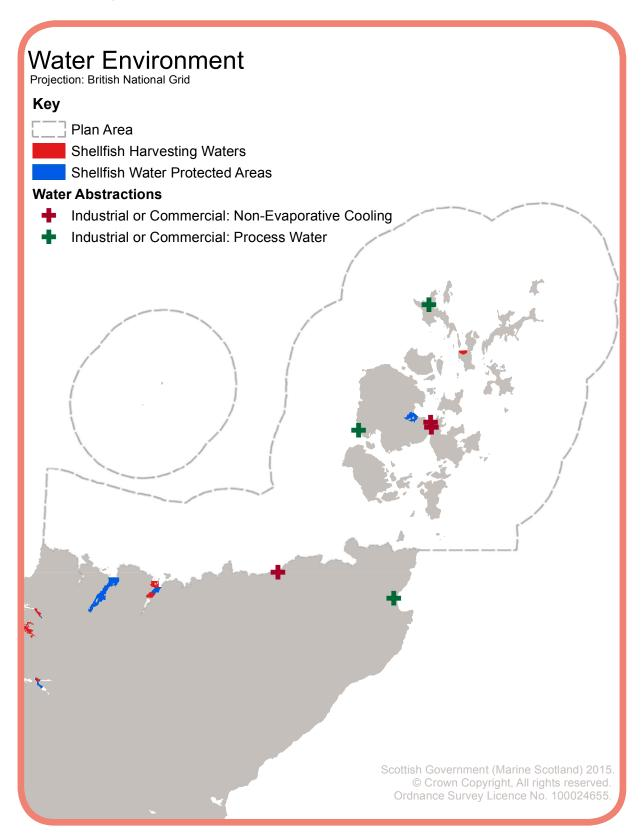
The Plan will support development in the marine environment when the proposal:

- does not cause any water body to deteriorate in status nor prevent the achievement of established objectives set out in the River Basin Management Plan for the Scotland river basin district
- contributes, where possible, towards objectives to improve the ecological status of coastal water bodies and the environmental status of marine waters
- does not cause deterioration in the standard of waters designated under European Commission Directives such as Bathing Beaches, Shellfish Water Protected Areas or Shellfish Harvesting Waters
- is accompanied by sufficient information to enable a full assessment of the likely effects, including cumulative effects, on the water environment
- has taken into account existing activities in the proposed location for development and undertaken early consultation to ensure that activities that may not be compatible (e.g. development of an incompatible activity near an established legitimate activity, such as a licensed discharge) are not located together

# **Justification**

230 The water environment is a vital habitat that supports a wide range of wildlife and ecosystems and is also used for a wide variety of purposes that are not always compatible. The water environment is strictly regulated by range of legislative requirements. However, careful planning is required to ensure that, whenever possible, incompatible activities are not located together.

# **Supporting spatial information**



Map 9: The water environment in the Plan area showing designated shellfish areas and designated water abstractions.

#### **Future considerations**

The use and treatment of water is subject to strict regulation and there are ongoing efforts to maintain and improve water quality.

#### **Further information**

#### <sup>1</sup> Water Framework Directive

http://eur-lex.europa.eu/legal-content/EN/TXT/?uri=CELEX:32000L0060

- <sup>2</sup> Water Environment and Water Services (Scotland) Act (WEWS) 2003 http://www.legislation.gov.uk/asp/2003/3/contents
- 3 Water Environment (Controlled Activities) (Scotland) Regulations 2011 http://www.legislation.gov.uk/ssi/2011/209/contents/made

# <sup>4</sup> Marine Strategy Framework Directive

http://eur-lex.europa.eu/legal-content/EN/TXT/?uri=CELEX:32008L0056

#### <sup>5</sup> Marine Strategy Regulations 2010

http://www.legislation.gov.uk/uksi/2010/1627/contents/made

#### <sup>6</sup> Urban Waste Water Directive

http://eur-lex.europa.eu/legal-content/EN/TXT/?uri=CELEX:31991L0271

#### <sup>7</sup> Shellfish Waters Directive

http://eur-lex.europa.eu/LexUriServ/LexUriServ.do?uri=OJ:L:2006:376:0014:0020:EN :PDF

#### <sup>8</sup> Regulation (EC) No 853/2004

http://eur-lex.europa.eu/LexUriServ/LexUriServ.do?uri=OJ:L:2004:139:0055:0205:EN :PDF

#### 9 Regulation (EC) No 854/2004

http://eur-lex.europa.eu/legal-content/EN/ALL/?uri=CELEX:32004R0854

#### <sup>10</sup> SEPA Bathing Water Reports

http://www.sepa.org.uk/water/bathing waters/bathing water reports.aspx

#### SEPA site data for Shellfish Water Protected Areas

http://www.sepa.org.uk/water/protected areas/shellfish waters/site reports.aspx

#### **GENERAL POLICY 5B: COASTAL PROCESSES AND FLOODING**

### **Background and context**

- The marine, and particularly coastal, environments are highly dynamic systems. There are strong connections between physical processes within the coastal zone and the management of flood and erosion risks. As a result, there are close links between climate change adaptation to manage the flooding and erosion effects of sea-level rise.
- Whilst this part of Scotland has experienced submergence for millennia, climate change projections suggest that future rates of sea-level rise in this part of Scotland may, in the coming decades, approach rates not experienced here for several thousand years. In addition, exposure to extreme weather and sea conditions means that a number of coastal settlements and other assets within the coastal zone are particularly vulnerable to coastal erosion and flooding. Sea levels are already rising in the PFOW area and the anticipated increased rate of rise is expected to cause more erosion and exacerbate the effects of storm surges and localised marine flooding.
- Coastal erosion is being recognised as an important issue in Scotland at both national and local levels. It mainly affects our soft shorelines and can have both negative and positive effects. It can lead to loss of land and increasing flooding risk, with significant economic and social costs. It also releases coastal sediment to augment the sediment supply to natural and man-made coastal defences and maintains important habitats. On much of the soft shoreline, natural landforms make up the coastal defences; they depend on this supply of sediment. On defended coasts, intertidal sediments enhance the resilience of these defences. Conflict arises when coastal erosion causes instability adjacent to assets which are (or are perceived to be) static or fixed.

# Key legislation and policy guidance

Responsible authorities under the Flood Risk Management (Scotland) Act 2009¹ and the Water Environment and Water Services (Scotland) Act 2003² have a duty to manage flood risk. These responsibilities enable planning authorities to help meet the requirements of the Water Framework Directive³. Ensuring close co-ordination between physical works, such as defences or marine developments, in coastal areas and action to manage flood risk is essential.

# **Information Box 13** Flood Risk Management Act 2009

The Flood Risk Management Act aims to reduce the adverse consequences of flooding on communities, the environment, cultural heritage and economic activity. It provides:

- a framework for coordination and cooperation between all organisations involved in flood-risk management
- assessment of flood risk and preparation of flood-risk management plans
- new responsibilities for SEPA, Scottish Water and local authorities in relation to flood-risk management
- a revised, streamlined process for flood-protection schemes
- new methods to enable stakeholders and the public to contribute to managing flood risk
- a single enforcement authority for the safe operation of Scotland's reservoirs
- 236 Coastal erosion and flood risk will be included in the strategic appraisal of flood-risk management measures that SEPA is carrying out under the Flood Risk Management Act. This appraisal will identify areas that have a significant risk of coastal flooding.
- Scottish Planning Policy<sup>4</sup> sets the national framework for considering developments at risk of flooding. It promotes a precautionary approach to flood risk from all sources. It advocates flood avoidance, by safeguarding flood storage and conveying capacity, along with flood reduction measures, such as Sustainable Drainage Systems (SuDS). SEPA has produced indicative maps<sup>5</sup> which show areas which are potentially at risk from flooding which are available on their website.
- Development proposals that have the potential to alter the coast are also subject to screening under the Environmental Impact Assessment (Scotland) Regulations 1999<sup>6</sup> and the Marine Works (EIA) Regulations 2007<sup>7</sup> (as amended).
- 239 Whilst acknowledging the link to erosion-induced flooding, areas which experienced coastal erosion in the past, and are expected to be susceptible to future erosion, are being investigated within the National Coastal Change Assessment (NCCA) (see below). The NCCA uses a similar approach as Shoreline Management Plans which will support this Plan and linked terrestrial plans (e.g. Local Development Plans) to consider management policies and approaches to encourage adaptation and enhance resilience.

Locally, both the Orkney and Highland Local Development Plans have policies that support flood avoidance. In Orkney, a Strategic Flood Risk Assessment has been undertaken that supports the identification of flood-risk areas in more detail. In Highland, the Council has adopted supplementary guidance on flood risk that outlines how proposals that may be at risk of flooding, or cause flooding, will be considered. Development applications on the coast may require to be supported by a Flood Risk Assessment.

#### **Current status**

- Around 12% of the Scottish coastline is recognised as in a state of erosion. Work has commenced on the National Coastal Change Assessment project, which focuses on erosion patterns in Scotland, including two pilot zones one of which will be in Orkney. This is an inter-agency research project to establish an evidence base to better enable sustainable development along our extensive coastal zone.
- 242 In Orkney, almost a third of important archaeological sites are either being damaged by, or are at risk from, coastal erosion, and Sanday beach in Orkney has eroded significantly over the last few years. Buildings and gardens are under threat in Thurso Bay, and some coastal footpaths require ongoing monitoring and maintenance. Whilst natural landforms protect a large amount of assets, within more developed areas, seawalls and rock armour are often used to protect roads, paths and buildings from the effects of both erosion and flooding.
- Local authority plans have identified actions to alleviate flooding, including preparation of Flood Risk Management Plans. For example, there are proposals to redesign the Thurso boating pond to help manage flood events.

#### **Pressures**

244 Climate change poses the main risk to increased rates for erosion and flooding. Associated wind and wave conditions may prove particularly challenging for wave and tidal devices and aquaculture. New developments such as large areas of reclaimed land to increase harbour lay-down areas may contribute to coastal squeeze or changing sediment patterns. Parts of existing development and infrastructure may also be particularly vulnerable to erosion and flooding. Orkney's rich archaeological heritage is already under threat but the damage is likely to increase over the next few decades.

# General Policy 5B: Coastal processes and flooding

The Plan will support proposals for development and activities, including any linked shore-base requirements, that demonstrate, potentially by way of a flood risk assessment:

- that they will not exacerbate present or future risks of flooding or erosion
- that sensitive uses, such as accommodation, will not be located in areas shown to be at risk of flooding
- how resilience and adaptation strategies have been incorporated within proposed developments over their lifetime to adapt to the effects of climate change, coastal erosion and coastal flooding

Any development must not compromise the objectives of the Flood Risk Management Act.

#### **Justification**

245 Responsible authorities have a duty to manage and reduce flood risk under the Flood Risk Management (Scotland) Act 2009 and the Water Environment and Water Services (Scotland) Act 2003.

# Supporting spatial information

246 This policy is not supported by specific spatial information.

#### **Future considerations**

247 Over the next few generations, significant increased investment is likely to be required to manage the effects of coastal change and elevated sea levels. The new National Coastal Change Assessment project discussed above will make a significant contribution to our understanding of the issues arising. Subsequent regional marine plans may be able to provide more detailed flooding and erosion assessments based on emerging work by various agencies.

#### **Further information**

### <sup>1</sup> Flood Risk Management (Scotland) Act 2009

http://www.legislation.gov.uk/asp/2009/6/contents

#### <sup>2</sup> Wildlife and Countryside Act 1981

http://www.legislation.gov.uk/ukpga/1981/69/contents

#### 3 Water Framework Directive

http://eur-lex.europa.eu/resource.html?uri=cellar:5c835afb-2ec6-4577-bdf8-756d3d694eeb.0004.02/DOC 1&format=PDF

#### <sup>4</sup> Scottish Planning Policy

http://www.gov.scot/Publications/2014/06/5823

#### <sup>5</sup> SEPA Flood maps

http://www.sepa.org.uk/flooding/flood maps.aspx

#### <sup>5</sup> SEPA's Technical Flood Risk Guidance for Stakeholders

www.sepa.org.uk/planning/flood risk/policies and guidance.aspx

### <sup>5</sup> SEPA's Land Use Vulnerability Guidance

www.sepa.org.uk/planning/flood risk/policies and guidance.aspx

#### <sup>5</sup> SNH Coastal erosion guidance

http://www.snh.gov.uk/about-scotlands-nature/rocks-soils-and-landforms/coasts/ erosion/

#### <sup>6</sup> Environmental Impact Assessment (Scotland) Regulations 1999

http://www.legislation.gov.uk/ssi/1999/1/contents/made

#### <sup>7</sup> Marine Works (EIA) Regulations 2007 (as amended)

http://www.legislation.gov.uk/uksi/2007/1518/contents/made

#### Rennie, A.F. & Hansom, J.D. (2011)

Sea level trend reversal: Land uplift outpaced by sea level rise on Scotland's coast. Geomorphology, 125, 193-202

#### **Highland Council Supplementary Guidance**

http://www.highland.gov.uk/info/178/local\_and\_statutory\_development\_plans/213/ supplementary guidance/14

# Coastal Flooding In Scotland: A guidance document for coastal practitioners

http://www.crew.ac.uk/publications/coastal-flooding-scotland-guidance-documentcoastal-practitioners

Coastal Erosion Susceptibility Model: data will be available in due course

#### **GENERAL POLICY 6: HISTORIC ENVIRONMENT**

# **Background and context**

- The historic environment includes all aspects of the environment resulting from the interaction between people and places through time, including all surviving physical remains of past human activity, whether visible, buried or submerged. It can be described as "the cultural heritage of places". The PFOW MSP area has an exceptionally rich marine and coastal historic environment, which plays a vital role in the culture, infrastructure and economy of the region. The historic environment in Orkney is internationally renowned, whilst the northern Caithness and Sutherland coasts have a wealth of historic assets. The archaeology, designed landscapes, historic settlements, buildings and structures distributed throughout the area are abundant and, in many cases, represent a world-class resource.
- The Plan area has an extensive range of heritage sites both above and below the low water mark, made up of a wide variety of site types from shipwrecks to submerged prehistoric landscapes. The conservation requirements and development implications of each type of site is different; it is important to understand the nature and conservation requirements of each type of site in order to understand the effect development may have (see Further information for more details).

# Key legislation and policy guidance

- 250 The historic environment is recognised as an important resource by policy and legislation at all levels. The UK is a signatory to a number of international treaties regarding the preservation of cultural heritage, notably the European Convention on the Protection of the Archaeological Heritage (the 'Valletta Convention') and the UNESCO World Heritage Convention, which established the concept of World Heritage Sites. General duties to protect and enhance the historic environment are set out in the UK Marine Policy Statement, National Marine Plan in Scotland, and Scottish Planning Policy, which obliges planning authorities to have regard for archaeology when assessing applications.
- At the UK and Scottish level, a range of legislation exists to protect specific sites within the historic environment, including the Marine (Scotland) Act 20101, the Ancient Monuments and Archaeological Areas Act 1979<sup>2</sup> (as amended), the Planning (Listed Buildings and Conservation Areas) (Scotland) Act 1997<sup>3</sup> (as amended), and the Protection of Military Remains Act 19864 (as amended). Further non-statutory designations exist within the planning system. There are also provisions within the Marine (Scotland) Act 2010 and the Merchant Shipping Act 1995 governing the removal of wrecks from the seabed which may offer protection to the marine historic environment. Protection of the historic environment is also established in other policies and guidance, such as the Crown Estate's lease conditions and codes of practice for recreational wreck divers.

# **Information Box 14 Definitions of key terms**

A *heritage asset* is a site with archaeological, architectural, artistic or historic significance.

Significance is the importance of the site in archaeological, architectural, artistic or historic terms. Understanding the type of significance a site has is crucial to its good management.

Setting is the way in which the surroundings of a heritage asset contribute to how it is experienced, understood and appreciated, and forms an important part of its significance.

Adverse effects or impacts are effects of a development which are harmful to its significance. These can be direct, indirect or cumulative.

*Mitigation* describes measures taken to reduce adverse impacts on a site, and include preservation in situ and preservation by record.

Table 3: Different types of heritage asset designation.

Relevant legislation/policy	Consenting authority	Statutory	Terrestrial/Marine	Designation
Marine (Scotland) Act 2010	Marine Scotland/OIC	Y	Marine	Historic Marine Protected Areas
Ancient Monuments and Archaeological Areas Act 1979 (as amended)	Historic Scotland	Y	Terrestrial & marine	Scheduled Ancient Monuments
Planning (Listed Buildings and Conservation Areas) (Scotland) Act 1997 (as amended)	Local authority	Y	Terrestrial	Listed buildings
Protection of Military Remains Act 1986 (as amended)	Ministry of Defence	Y	Terrestrial & marine	Protected Places
Protection of Military Remains Act 1986 (as amended)	Ministry of Defence	Y	Marine	Controlled Sites
Planning (Listed Buildings and Conservation Areas) (Scotland) Act 1997 (as amended)	Local authority	Y	Terrestrial	Conservation areas
Ancient Monuments and Archaeological Areas Act 1979 (as amended)	No additional consents required, but Historic Scotland consulted	Y	Terrestrial	Gardens & Designed Landscapes
Ancient Monuments and Archaeological Areas Act 1979 (as amended)	No additional consents required, but Historic Scotland consulted	Y	Terrestrial	Battlefields
UNESCO World Heritage Convention	(No additional consents required)	N	Terrestrial & marine	World Heritage Sites
Supplementary Guidance: Listed Buildings and the Orkney Local List	Orkney Islands Council	N	Terrestrial	Orkney Local List

#### **Current Status**

252 The understanding and management of the historic environment relies on the accurate recording of heritage assets in publicly-accessible databases. The Royal Commission on the Ancient and Historical Monuments of Scotland (RCAHMS; Historic Environment Scotland after April 2015) maintains a national database known as Canmore, which holds records on historic sites in Scotland and UK waters adjacent to Scotland. Note that the majority of the marine historic environment is documented approximately at best, particularly for certain site types such as older wrecks and submerged prehistoric landscapes. Records are also held by local authorities in the Orkney Sites and Monuments Record and the Highland Historic Environment Record.

253 Much of the daily activity and economy of the communities living around the Plan area directly involves the historic environment. All of the major population centres around the Plan area, and the majority of smaller ones, are historic coastal settlements. Here in particular the historic environment co-exists with, and supports, a variety of industries and commercial activities, from tourism to retail and light industry, as well as housing a large proportion of the local community. Historic harbours, causeways and lighthouses are essential to the economic and transport infrastructure of the area.

#### **Information Box 15**

The historic environment is a major driver of tourism in the area: in 2013-14 approximately 1800 dive tourists visited Orkney, and staffed Historic Scotland sites adjacent to the Plan area recorded 90,970 visits.

#### **Pressures**

- Whilst the large number of visitors to historic sites in and around the Plan area brings many benefits, it also creates pressures. Theft and vandalism are growing concerns, and the number of visitors to key tourist attractions, such as Skara Brae, creates challenges for the management of these sites. Human activity near historic sites can also create pressures by affecting settings of monuments. Careful management of development at sea and in harbour areas so as to avoid or minimise adverse impacts on the settings of heritage assets is an ongoing responsibility. Requirements of navigation can also have detrimental effects on heritage assets or their settings, through activities such as dredging and the visibility requirements of new structures in the marine environment.
- The historic environment in the Plan area is also affected by pressures from the natural environment, primarily from climate change. The increased frequency and intensity of storm events is placing coastal heritage sites under unprecedented threat, as structures and archaeology are damaged and destroyed on an annual basis, often before they can be properly recorded. Flooding events also place the historic environment under strain, as has been experienced in Kirkwall and St Margaret's Hope in recent years.

## **General Policy 6: Historic environment**

Development which has the potential to have an adverse effect on the archaeological, architectural, artistic or historic significance of heritage assets, including their settings, will be expected to demonstrate that all reasonable measures will be taken to mitigate any loss of significance, and that any lost significance which cannot be mitigated is outweighed by the social, economic or environmental benefits of the development.

Preservation in situ will always be the preferred form of mitigation. The results of any mitigation measures must be published in an agreed format, and all supplementary material lodged with an agreed publicly accessible archive.

Heritage assets of very high significance should be protected from all but minor adverse effects to their significance unless there are overwhelming social, economic or environmental benefits from the development. For these sites the highest levels of mitigation will be required. This includes all sites where there is a substantial likelihood of the survival of human remains, and all sites protected under the following Acts: Protection of Military Remains Act 1986 (as amended); Planning (Listed Buildings and Conservation Areas) (Scotland) Act 1997 (as amended); Ancient Monuments and Archaeological Areas Act 1979 (as amended); Marine (Scotland) Act 2010.

For those sites which are designated, licences or consents are likely to be required from the relevant authority before the commencement of development. Receiving these consents may be a condition of marine licence approval. Proposals for development and use that may affect the historic environment should provide information on the significance of known heritage assets and the potential for new discoveries to arise. They should demonstrate how any adverse impacts will be avoided, or if not possible minimised and mitigated. Where it is not possible to minimise or mitigate impacts, the benefits of proceeding with the proposal should be clearly set out.

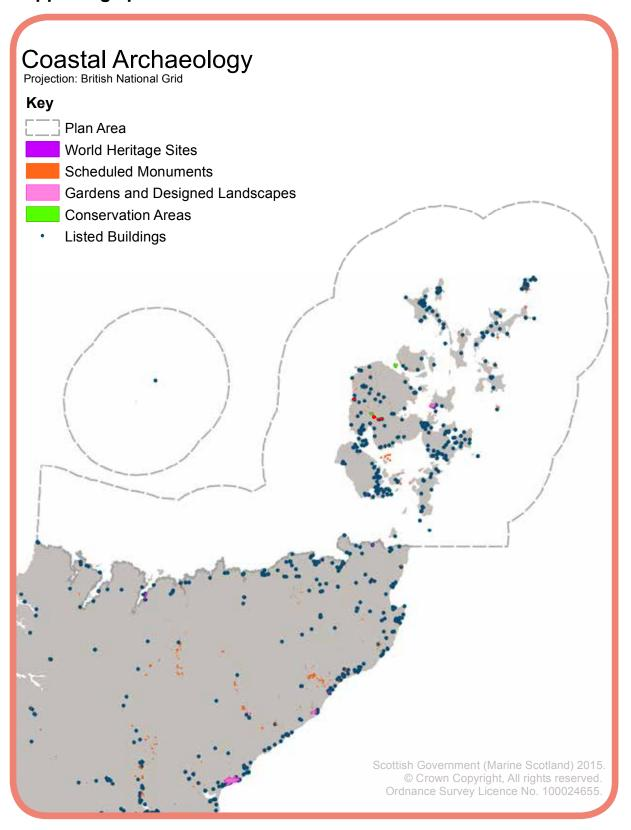
Whilst requirements of navigation and safety take precedence over the conservation of the historic environment, they do not remove the need for development proposals to comply with this policy so far as is reasonable.

## **Justification**

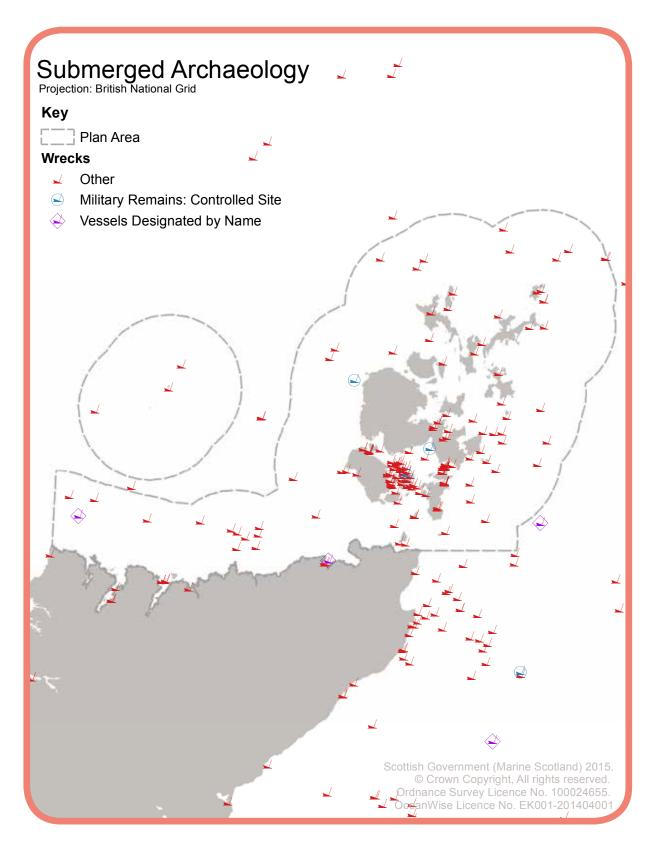
The historic environment is recognised as intrinsically important, both for what it can teach us about the previous inhabitants of our landscapes and for the emotional connection it can provide to those who have lived before us. It also houses the population, drives tourism and is crucial for maintaining transport links and other key infrastructure. It enables world-class archaeological and historical research to happen locally, and is central to the cultural imagination and self-identity of local communities in the region. Its importance is recognised in the Scottish Government's Historic Environment Strategy for Scotland, and in numerous international charters to which the UK is a signatory, Acts of the UK and Scottish Parliaments, and local authority policies in Highland and Orkney.

257 The chosen policy model, based in the first instance on the significance of heritage assets rather than designations, reflects the low level of current understanding of the marine historic environment. The majority of vessels lost off Scotland's coasts have never been located, and palaeo-environmental research is still in its early stages. This means that, when planning developments in the Plan area, a real likelihood exists of discovering previously unknown (and undesignated) heritage assets, which may be of very high significance. A precautionary approach is therefore necessary. In addition, a significance-based policy will ensure that mitigation required is proportionate and effective, with decisions based on sound evidence and analysis, therefore supporting sustainable economic growth. Over the long term, it is anticipated that taking this approach would lead to significant new research into the marine historic environment as a result of development in the Plan area, leading to greater understanding of the resource which will enable more informed assessment of future proposals.

## **Supporting spatial information**



Map 10: This map shows designated historical environment sites including World Heritage Sites, Scheduled Monuments, Listed Buildings, Gardens and Designed **Landscapes and Conservation Areas.** 



Map 11: Submerged archaeology in the Pentland Firth and Orkney Waters area.

## **Future considerations**

- 258 Climate change is already causing profound change to the coastal archaeology of the Plan area, and this is likely to get worse over time. The requirement for protection of key sites and for excavation and recording capacity to keep pace with the rate of loss of heritage assets may have implications for future development.
- 259 There are currently no Historic Marine Protected Areas (HMPA) in the Plan area although one may be created in Scapa Flow during the lifetime of the Plan, subject to formal consultation processes. If created, this would require consenting bodies (including the harbour authority) to make decisions in accordance with the preservation objectives of the HMPA and any Marine Conservation Orders pertaining to it. This would enhance the protection of the marine historic environment, whilst giving clarity to developers about expectations for proposals.
- 260 As development of wave and tidal energy devices continues, more information will become available on the effects of these devices on the marine historic environment. This will enable more informed decision-making when assessing development proposals and creating mitigation strategies in future.
- In addition, as research into the marine historic environment continues, greater understanding of the marine archaeological resource, in particular submerged prehistoric landscapes, is likely to further improve the assessment of development proposals over time.
- 262 There is scope to produce more detailed guidance on the legislative framework, conservation requirements and implications for development of the marine and coastal historic environment to supplement this Plan.

#### **Further information**

Legislation and Policy

<sup>1</sup> Marine (Scotland) Act 2010 http://www.legislation.gov.uk/asp/2010/5/contents

- <sup>2</sup> Ancient Monuments and Archaeological Areas Act 1979 (as amended) http://www.legislation.gov.uk/ukpga/1979/46/contents
- <sup>3</sup> Planning (Listed Buildings and Conservation Areas) (Scotland) Act 1997 (as amended): http://www.legislation.gov.uk/ukpga/1997/9/contents
- <sup>4</sup> Protection of Military Remains Act 1986 (as amended) http://www.legislation.gov.uk/ukpga/1986/35
- <sup>5</sup> Merchant Shipping Act 1995 http://www.legislation.gov.uk/ukpga/1995/21/contents

The Marine Historic Environment Strategy for the Protection, Management and **Promotion of Marine Heritage 2012-2015** 

http://www.historic-gov.scot/marine-strategy-2012-15.pdf

## Supplementary Planning Guidance: Heart of Neolithic Orkney World Heritage Site (Orkney Islands Council, 2010)

http://www.orkney.gov.uk/Service-Directory/R/heart-of-neolithic-orkney-worldheritage-site-spg.htm

## Supplementary Guidance: Listed Buildings and the Orkney Local List (Orkney Islands Council, 2011)

http://www.orkney.gov.uk/Service-Directory/R/listed-buildings-and-the-orkney-locallist.htm

## Scottish Historic Environment Policy (Historic Scotland, 2011)

http://www.historic-gov.scot/shep-dec2011.pdf

#### Guidance

## Historic Environment Guidance for Wave and Tidal Energy (Firth, 2013)

http://www.historic-gov.scot/wave-tidal-energy-guidance-nov-13.pdf

## Model Clauses for Archaeological Written Schemes of Investigation: Offshore Renewables Projects (Crown Estate, 2010)

http://www.thecrownestate.co.uk/media/5514/model-clauses-for-archaeologicalwritten-schemes-of-investigation.pdf

## Protocol for Archaeological Discoveries: Offshore Renewables Projects (Crown Estate, 2014)

http://www.thecrownestate.co.uk/media/148964/ei-protocol-for-archaeologicaldiscoveries-offshore-renewables-projects.pdf

## Standard and Guidance for nautical archaeological recording and reconstruction (Institute for Archaeologists, 2013) http://www.archaeologists.net/ sites/default/files/node-files/IfASG-Nautical.pdf

#### **Code of Practice for Wreck Divers (BSAC)**

http://www.bsac.com/core/core picker/download.asp?id=10203

## Historic Marine Protected Areas – a guide for visitors, investigators and managers (Historic Scotland)

http://www.historic-gov.scot/historic-mpa-leaflet.pdf

#### Data sources and supplementary information

#### **Highland Historic Environment Record**

http://her.highland.gov.uk/

#### Orkney Archaeology Society

http://orkneyarchaeologysociety.org.uk/index.php/information/orkney-archaeology

## **Aviation Research Group Orkney & Shetland**

http://crashsiteorkney.com/

## **Project Adair**

http://www.rcahms.gov.uk/rcahms-projects/project-adair

#### Canmore

http://canmore.rcahms.gov.uk/

## **Northern Lighthouse Board**

http://www.nlb.org.uk/

## **Rising Tides Project**

http://www.st-andrews.ac.uk/tzp/rising\_tides.html

# GENERAL POLICY 7: INTEGRATING COASTAL AND MARINE DEVELOPMENT

## **Background and context**

- Taking an integrated approach to the management of coastal and marine development is essential to avoid potential adverse effects on the coastal and marine environment. Decision-makers and developers need to take account of both the marine and terrestrial elements of any development so that any direct and cumulative adverse effects can be avoided or appropriately mitigated.
- Port and harbour, marine renewable energy and aquaculture developments, for example, often incorporate marine and terrestrial components with a potential requirement for multiple licences and consents. Marine licensing is required in the marine area up to mean high water springs and terrestrial planning control extend to mean low water springs, therefore, there is an overlap of consenting requirements in the intertidal zone. As a result, for certain developments there might be a need for both a marine licence and planning permission (e.g. electricity transmission cables connecting an offshore renewable energy array to the shore). In the case of renewable energy developments there could also be a requirement for a section 36 consent (MS-LOT) and decommissioning plan with a supporting bond (DECC). Additionally, developments within the Orkney Harbour Area may require a works licence. General Policy 7: *Integrating coastal and marine development* aims to provide greater clarity and coordination of the various licensing and consent requirements for consenting authorities, developers and wider stakeholders.
- 265 Details of licensing and consent requirements are set out in Section 2 *How to Use the Plan.*

## Key legislation and policy guidance

- All public authorities taking authorisation or enforcement decisions that affect or might affect the UK marine area must do so in accordance with the UK Marine Policy Statement, the Scottish National Marine Plan and any subsequent regional marine plan, unless relevant considerations indicate otherwise. This applies to, but is not limited to, decisions on marine licensing, section 36 consent and terrestrial planning applications and enforcement.
- 267 Public bodies must have regard to the UK Marine Policy Statement and relevant Marine Plans when making decisions which are capable of affecting the UK marine area which are not enforcement or authorisation decisions. This applies to the preparation and adoption of local development plans and to other terrestrial planning functions.
- The EU Environmental Impact Assessment (EIA) Directive<sup>1</sup>, transposed into a variety of UK and Scottish legislation, applies to onshore and offshore developments identified in Annex 1 or 2 of the Directive. Its purpose is to ensure that the environmental effects of development are appropriately assessed, addressed and mitigated through the relevant consenting process.

- 269 Licensable marine activities that form part of a development proposal may require Environmental Impact Assessment under the Marine Works (EIA) Regulations 2007<sup>2</sup> (as amended) and/or the Electricity Works (EIA) (Scotland) Regulations 2000<sup>3</sup> (as amended). Developments that require planning permission under the Town and Country Planning (Scotland) Act 19974 (as amended), depending on their size and location, may require an EIA under the Environmental Impact Assessment (Scotland) Regulations 2011<sup>5</sup>.
- 270 Pre-screening consultation with Marine Scotland-Licensing Operations Team (MS-LOT) and the local planning authority is expected for developments that include marine and terrestrial components. In the case of works associated with a development that does not require an EIA in its own right, for example an electricity substation, it is expected that the EIA undertaken for the electricity generation would include these associated works.
- Draft Planning Circular Planning Scotland's Seas: The relationship between the statutory land use planning system and marine planning and licensing, sets out further guidance<sup>6</sup>.

#### **Current status**

The marine renewable energy projects currently being developed in the Pentland Firth and Orkney Waters all have marine and terrestrial components that will require various consents and supporting impact assessments. Equally, port and harbour developments to support growing economic sectors are likely to encounter these complex consenting issues. The following sections consider the marine and terrestrial consenting issues for these two key growth sectors that are likely to be developed across the intertidal zone with the Plan area.

#### Renewable energy developments

273 In addition to a Marine Licence and/or section 36 consent, consents may be required from other regulatory bodies such as local planning authorities, harbour authorities and the Scottish Environment Protection Agency (SEPA). These bodies are expected to liaise closely together to ensure that the various impact assessments and consents are delivered in an efficient and streamlined manner. To assist in tackling complex issues and/or to resolve areas of dispute anytime in the application process prior to determination, MS-LOT may decide to bring together a Marine Renewables Facilitators Group (MRFG). Further information on MRFGs is provided in Sectoral Policy 4: Renewable energy.

#### Port and harbour developments

274 Port and harbour developments within Harbour Areas may require a Marine Licence and/or planning permission depending on the proposal. Statutory Harbour Authorities may benefit from permitted development rights in classes 29 or 35 of the Town and Country (General Permitted Development) (Scotland) Order 19927 (as amended).

Improvements to ports and harbours may require the harbour authority to apply to Scottish Ministers for additional powers through a Harbour Revision Order under the Harbours Act 19648. Planning authorities are statutory consultees in this process. The various consenting bodies are expected to liaise closely together to ensure that the various impact assessments and consents are delivered in an efficient and streamlined manner.

#### **Pressures**

Given the aspiration to sustainably develop key sectors including marine energy sector and aquaculture within the Plan area, there is potential for significant direct and cumulative impacts on sensitive coastal areas. Marine development is often dependant on land-based infrastructure including harbours, electricity substations or operation and maintenance bases.

# **General Policy 7: Integrated coastal and marine development**

For developments that require multiple licences, permissions and/or consents, applicants should undertake early pre-application engagement with the consenting authorities and relevant stakeholders.

For developments that require an Environmental Impact Assessment and multiple licences, permissions and/or consents, applicants should produce a Consultation Strategy at the scoping stage.

Where appropriate, a single EIA should be carried out for marine and terrestrial components of a development project that are inextricably linked to the main works.

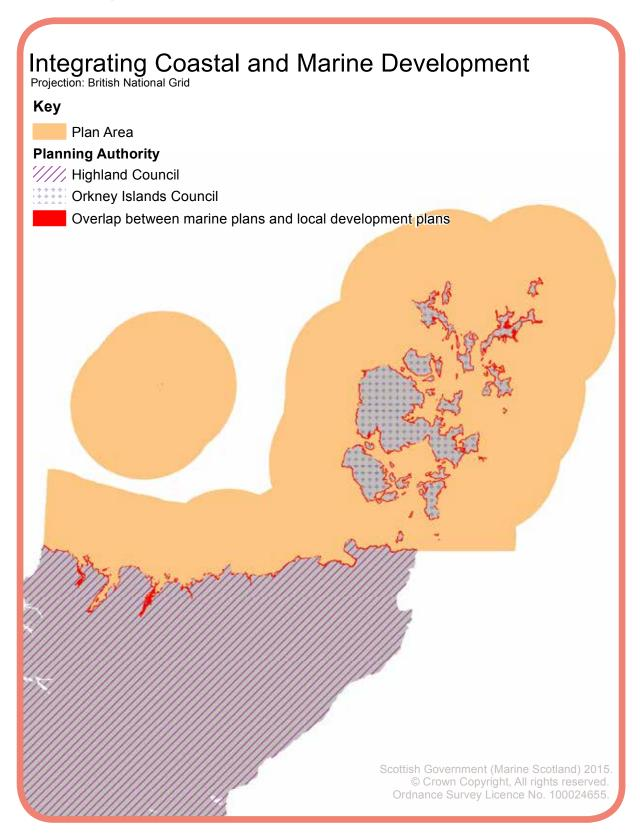
Proposals for construction projects should be supported by a construction environmental management plan which covers both the terrestrial and marine environment.

MS-LOT and other relevant consenting authority should consult one another at an early stage to improve the efficiency of the consenting process and, where appropriate, coordinate and streamline the various consenting requirements.

#### **Justification**

277 The coastal and intertidal zones are areas of significant economic, ecological, recreational and landscape value. To protect this important resource the various regulatory requirements within these areas need to be coordinated to ensure that the potential impacts of development and activities are appropriately assessed and addressed. This policy aims to support an integrated approach to the authorisation of development in coastal areas and efficient consenting processes.

## **Supporting spatial information**



Map 12: The Orkney Islands Council and Highland Council jurisdictions, the Plan area and the overlap of jurisdiction in the intertidal zone.

#### **Future considerations**

278 Future regional marine planning for Orkney and the North Coast will play an important role in coordinating coastal and marine development and activities. Further initiatives should be explored to support the integration of marine and terrestrial planning policy and the activities of regulators.

#### **Further information**

- <sup>1</sup> EU Environmental Impact Assessment (EIA) Directive http://ec.europa.eu/environment/eia/home.htm
- <sup>2</sup> Marine Works (EIA) Regulations 2007 (as amended) http://www.legislation.gov.uk/uksi/2007/1518/made
- <sup>3</sup> Electricity Works (EIA) (Scotland) Regulations 2000 http://www.legislation.gov.uk/ssi/2000/320/contents/made
- <sup>4</sup> Town and Country Planning (Scotland) Act 1997 http://www.legislation.gov.uk/ukpga/1997/8/contents
- <sup>5</sup> Environmental Impact Assessment (Scotland) Regulations 2011 http://www.legislation.gov.uk/ssi/2011/139/pdfs/ssi 20110139 en.pdf
- <sup>6</sup> Draft Planning Circular Planning Scotland's Seas: The relationship between the statutory land use planning system and marine planning and licensing http://www.gov.scot/Publications/2013/07/6666
- <sup>7</sup> Town and Country (General Permitted Development) (Scotland) Order 1992 (as amended)

http://www.gov.scot/Topics/Built-Environment/planning/Development-Management/Permitted-Development

8 Harbours Act 1964

http://www.legislation.gov.uk/ukpga/1964/40/contents

Guidance on the Electricity Works (EIA) (Scotland) Regulations 2000 http://www.gov.scot/Topics/Business-Industry/Energy/Infrastructure/Energy-Consents/Guidance/EIA-Guidance

Guidance on the Town and Country Planning (Environmental Impact Assessment) (Scotland) Regulations 2011

http://www.gov.scot/Publications/2011/06/01084419/0

#### **GENERAL POLICY 8A: NOISE**

## **Background and context**

- 279 Noise and vibration has the potential to disturb, or be damaging to, a number of species. The full extent of this type of damage for some species is still relatively unknown at either an individual or population level and there is ongoing research to fill these data gaps.
- 280 Anthropogenic noise emitted within the marine environment has the potential to mask biologically relevant signals, can lead to a variety of behavioural reactions, affect hearing organs, and injure or even kill marine life. Sources of concern include explosions, shipping, seismic surveys, offshore construction and offshore industrial activities, e.g. dredging, drilling and piling, sonar of various types and acoustic deterrents.
- The Marine Policy Statement<sup>1</sup> notes that noise from marine activities can also affect people. This could occur when a noisy activity associated with a development takes place close to shore e.g. piling or due an increase in shipping traffic in the vicinity.
- An EU Directive on Environmental Noise (EU 2002/49/EC)<sup>2</sup> that deals with 282 noise impacts on people is currently under review. Excessive noise can have wide-ranging impacts on the quality of human life, health, and use and enjoyment of areas, including those areas with high visual quality. Its impact therefore needs to be considered and managed appropriately.

# **Information Box 16** Fish hearing

Sound detection is important in enabling fish to interpret their environment. When a sound is produced there are two components that a fish will respond to: sound pressure and particle motion. Fish can be divided into two groups; hearing generalists and specialists. Hearing specialists can detect sound stimuli over a broader range of frequencies with greater sensitivity. The enhanced hearing ability stems from mechanisms connecting the inner ear of the fish to gas-filled cavities (e.g. the swim bladder). Such connections allow the pressure component of sound to be detected, whereas fish lacking the morphological adaptations will primarily only be able to detect particle motion, e.g. salmon have been classified as hearing generalists, with a narrow frequency range and low sensitivity and are primarily responsive to the particle motion produced from a sound source.

## Key legislation and policy guidance

- In accordance with the Marine Strategy Framework Directive (MSFD)<sup>3</sup>, the Scottish Government is required to address the potential impacts of underwater noise, one of the descriptors of Good Environmental Status. The descriptor is stated as "the introduction of energy, including underwater noise, is at levels that do not adversely affect the marine environment".
- 284 As part of the data collection to monitor noise for the Marine Strategy Framework Directive, Marine Scotland's Licensing Operations Team sends records on noisy activities (piling, explosives and Acoustic Deterrent Devices) to the Joint Nature Conservation Committee (JNCC) to contribute to a Noise Registry that will be the national recording programme for anthropogenic noise in the marine environment.
- JNCC have guidelines for minimising the risk of injury and disturbance to marine mammals from underwater explosive seismic surveys<sup>4, 5</sup> and piling<sup>6</sup>.
- Marine Scotland have published guidance<sup>7</sup> for Scottish Inshore Waters in relation to 'The Protection of Marine European Protected Species from Injury and Disturbance'. An evaluation of the effectiveness of Acoustic Deterrent Devices and other non-lethal measures on marine mammals has also been published by Marine Scotland<sup>8</sup>.
- 287 The National Physical Laboratory Good Practice Guide No. 133 provides guidance<sup>9</sup> on best practice for in situ measurement of underwater sound, for processing the data and for the measurements using appropriate metrics.

#### **Current status**

- 288 An EU Directive on Environmental Noise that deals with noise impacts on people is currently under review.
- 289 Some developers are required to monitor noise and information on the type, level and duration of noise (both underwater and above water) expected to be generated throughout all stages of the development. Developers may be required to implement noise mitigation measures if the noise level is considered too high.
- Noise mitigation measures could include marine mammal observers and passive acoustic monitoring, location of noise generating devices away from sensitive receptors, controlling noise generating activities during sensitive periods (i.e. breeding, rearing, migration), eliminating or controlling noise at source by enclosing or insulating the noise and routing ship movements away from sensitive receptors where feasible.
- For some species there is limited information on the effect that noise can have and there is ongoing research to fill these knowledge gaps.

## **Pressures**

292 Developers need to consider whether there is potential to affect a European Protected Species (EPS) such as otters or cetaceans and if so, what mitigation measures can be applied to avoid committing an offence, failing which, there would be a need to apply for an EPS licence.

The potential impact on all marine receptors therefore needs to be considered and managed appropriately. Licence applications that include noise activity would need to assess this and the risk to marine species.

## **General Policy 8A: Noise**

This Plan will support developments in the marine environment where:

- developers have avoided significant adverse effects:
  - of man-made underwater noise and vibration on species sensitive to such effects
  - of man-made noise, vibration and/or disturbance on the amenity of local communities and marine users
- applications for marine development that are likely to have significant noise impacts (on sensitive species and/or people) have submitted a noise impact assessment or supporting information to describe the duration, type and level of noise expected to be generated at all stages of the development (construction, operation, decommissioning)
- mitigation measures are in place to minimise the adverse impacts associated with the duration and level of significant noise activity
- the cumulative effects of noise in the marine environment and on local communities have been assessed
- developers have considered whether the level of surface or underwater noise has the potential to affect a European Protected Species (EPS) and should note that any development which has the potential to disturb an EPS (otters, cetaceans) will be required to apply for an EPS licence
- developers have consulted with the local planning authority, Marine Scotland and Scottish Natural Heritage in relation to potential noise impacts as early as possible in the design and development of any marine-related project

## **Justification**

Noise and vibration has the potential to disturb, or be damaging to, a number of species in the marine environment. There is also potential to have an adverse impact on the amenity of local communities and marine users. These impacts need to be taken into account at an early stage and mitigation measures put in place to minimise the impact.

There is a need to record levels of underwater noise to contribute to the aim of achieving Good Environmental Status for this descriptor under the Marine Strategy Framework Directive.

## **Supporting spatial information**

296 There is no specific spatial information to support this policy.

#### **Future considerations**

297 There is ongoing research and data collection in relation to the impact of underwater noise and these data will inform the assessment of the potential of noise and vibration to disturb or be damaging to species in the marine environment. These data and the ongoing collection of data for the Noise Registry will all assist in assessing the potential risk of noise in the marine environment.

#### **Further information**

<sup>1</sup> Marine Policy Statement

https://www.gov.uk/government/publications/uk-marine-policy-statement

<sup>2</sup> European Directive on Environmental Noise

http://eur-lex.europa.eu/legal-content/EN/TXT/?uri=CELEX:32002L0049

<sup>3</sup> Marine Strategy Framework Directive

http://eur-lex.europa.eu/legal-content/EN/TXT/?uri=CELEX:32008L0056

<sup>4</sup> JNCC Guidelines for minimising the risk of injury to marine mammals from using explosives

https://www.gov.uk/government/uploads/system/uploads/attachment\_data/file/50007/jncc-ex-guide.pdf

<sup>5</sup> JNCC guidelines for minimising the risk of injury and disturbance to marine mammals from seismic survey

http://jncc.defra.gov.uk/pdf/JNCC\_Guidelines\_Seismic%20Guidelines\_Aug%202010.pdf

<sup>6</sup> JNCC Statutory nature conservation agency protocol for minimising the risk of injury to marine mammals from piling noise

https://www.gov.uk/government/uploads/system/uploads/attachment\_data/file/50006/jncc-pprotocol.pdf

## <sup>7</sup> Guidance: The protection of marine European Protected Species from injury and disturbance

http://www.gov.scot/Topics/marine/marine-environment/species/19887/20813/ epsguidance

8 Scottish Government report on Evaluating and Assessing the Relative **Effectiveness of Acoustic Deterrent Devices and other Non-Lethal Measures on Marine Mammals** 

http://www.gov.scot/Publications/2014/10/8271

9 National Physical Laboratory Good Practice Guide No. 133 http://www.npl.co.uk/upload/pdf/gpg133-underwater-noise-measurement.pdf

OSPAR Assessment of the environmental impact of underwater noise http://gsr2010.ospar.org/media/assessments/p00436 JAMP Assessment Noise.pdf

Southall et al. (2007). Marine Mammal Noise Exposure Criteria: Initial Scientific Recommendations. Aquatic Mammals 33: 411-521

http://sea-inc.net/assets/pdf/mmnoise aquaticmammals.pdf

#### **GENERAL POLICY 8B: WASTE AND MARINE LITTER**

## Background and context

298 Despite some initiatives to reduce marine litter, it remains one of the most significant environmental problems affecting the marine environment. Some 20,000 tonnes of litter is dumped into the North Sea alone every year. Whilst around 80% of marine litter originates from a terrestrial source, the PFOW area, with its many beaches and coves, may have a higher potential for litter from marine sources.

# Information Box 17 KIMO: Fishing for Litter project

Five vessels working out from Scrabster Harbour are part of the Fishing for Litter project run by Kommunenes Internasjonale Miljøorganisasjon (KIMO)<sup>1</sup>.

KIMO directly provides fishing boats with large bags to deposit marinesourced litter. When full, these bags are deposited safely on the quayside to then be collected for disposal.

This project reduces the volume of debris washing up on our beaches and also reduces the amount of time fishermen spend untangling their nets.

Marine litter can cause a variety of problems for wildlife, which may ingest plastic waste in particular. Litter can also be a hazard to navigation, spoil the coastline and pose environmental health issues.

## Key legislation and policy guidance

300 Litter is a key consideration in the Marine Strategy Framework Directive<sup>2</sup>. The target is for an overall reduction in the number of visible litter items within specific categories/types on coastlines from 2010 levels by 2020. The Directive requires Member States to have strategies to manage their seas in order to achieve Good Environmental Status by 2020. The Marine Scotland document 'A Marine Litter Strategy for Scotland'<sup>3</sup>, published in August 2014, requires that regional marine plans contribute to the reduction of marine litter.

# **Information Box 18** Dounreay particle clean-up

This project addressed a legacy of radioactive particles in the marine environment around the site. These were fragments of irradiated nuclear fuel discharged to sea as a result of practices in reprocessing during the 1960s and 1970s. The most hazardous fragments were located close to an old discharge point on the seabed.

The underwater clean-up ran from 2008-2012, targeting at a 60-hectare area of seabed known as the 'plume' where the most hazardous particles are located. Particles recovered from the seabed were returned to Dounreay for safe disposal and monitoring continues.

### **Current status**

The sparse population of the north Highland coast and Orkney Isles means that litter dumped by tourists is relatively lower than on more often visited popular, densely-populated mainland areas. Litter tends to be in the form of wind-blown debris from both land and marine-based businesses such as farming and aquaculture. Some bays and beaches will be more susceptible to accumulating marine litter due to prevailing wind and currents. Community initiatives such as the Royal Yachting Association's 'Green Blue' project, along with local beach cleans and 'adopt a beach' projects, play a very valuable part<sup>4</sup> in helping to reduce the problem. Sometimes these initiatives can identify the source of the problem and then help reach a solution.

#### **Pressures**

302 Marine litter, particularly plastics, kills a variety of seabirds, marine mammals and fish. It can also pose a navigational and safety hazard and cause entanglement of fishing gear. It can have significant impacts on the aesthetic value of our coastline and pose public health issues.

## **General Policy 8B: Waste Management and Marine Litter**

All developers and users of the marine environment should seek to minimise waste and discard all litter responsibly, recycling where possible.

Proposals for new development or modifications to existing activities shall ensure that waste is reduced to a minimum and they do not add to marine litter.

Large developments may require a waste management plan, which shall be adhered to as a condition of the development, where appropriate. Where this is the case, a draft plan should be included in the application.

Where unavoidable litter is created, e.g. due to storms, a means of recovery, where reasonably practical, should be deployed.

Where appropriate, a decommissioning plan should be provided to ensure removal of redundant infrastructure.

### **Justification**

303 Litter and waste reduction measures help to contribute to achieving Good Environmental Status, as required by the Marine Strategy Framework Directive. Regional marine plans should take account of marine litter as a requirement of the Marine Litter Strategy and the National Marine Plan.

## Supporting spatial information

There is no specific spatial information to support this policy.

#### **Future considerations**

The increase in marine activity around the PFOW area will also increase the risk of new sources of waste and marine litter. The changing climate may lead to more extreme weather events, which, in turn, could lead to greater chances of marine litter being created including through, and land-based litter blowing out to sea. This, in turn can, impact on wildlife, public health and amenity as well as having a range of economic impacts.

## **Further information**

## <sup>1</sup> KIMO Fishing for Litter initiative

http://www.kimointernational.org/FishingforLitter.aspx

## <sup>2</sup> Marine Strategy Framework Directive

http://eurlex.europa.eu/legalcontent/EN/TXT/?uri=CELEX:32008L0056

## <sup>3</sup> A Marine Litter Strategy for Scotland

http://www.gov.scot/Publications/2014/09/4891/0

## <sup>4</sup> RYA Green Blue project

http://www.thegreenblue.org.uk/

## **European Marine Litter project**

http://www.marlisco.eu/partners.en.html

### Code of Practice on Litter and Refuse (Scotland) 2006

www.keepscotlandbeautiful.org/media/42455/0043662.pdf

### **SEPA** waste guidance

http://www.sepa.org.uk/waste/waste regulation/guidance position statements.aspx

## **GENERAL POLICY 9: INVASIVE NON-NATIVE SPECIES**

## **Background and context**

- 306 The introduction of non-native species poses a significant threat to the aquatic environment as they can have a negative impact in many ways, e.g. through competition with native species for resources, the transmission of diseases or parasites, habitat alteration, e.g. by becoming the dominant species in a habitat and 'smothering' other species or causing physical changes.
- 307 Shipping and aquaculture are two of the main vectors that may introduce or facilitate the spread of non-native species into the marine environment, e.g. in ballast water, via hull fouling and transfer of livestock and/or equipment from one area to another.
- 308 However, all users of the marine environment should ensure they minimise the risk of introducing non-native species by putting in place best practice biosecurity measures.

# Information Box 19 New non-native species found

A new non-native species was found in Orkney by Marine Environmental Unit of Orkney Islands Council staff during their marine non-native species surveys in 2014. A Compass sea squirt (*Asterocarpa humilis*) was found in Kirkwall marina during a rapid assessment survey conducted in September 2014. It is not one of the seven high-risk species identified by the Marine Environmental Unit that would require further action if found.

This is the first record of this species in Orkney and its most northerly record to date. The compass sea squirt was first recorded in 2009 in England and in 2013 in Scotland. The native range of this species is in the southern hemisphere.

# Key legislation and policy guidance

309 A three-stage approach of Prevention, Rapid Response and Control and Containment of non-native species is the approach taken by the Wildlife and Countryside Act 1981 as amended by the Wildlife and Natural Environment (WANE) (Scotland) Act 2011¹ and by the GB Non Native Species Framework Strategy². The three-stage approach has also been followed by the EU who have published a Regulation on invasive alien species that entered into force in January 2015³. The Scottish Government has a 'Code of Practice on Non-native Species'¹ and the Water Framework Directive⁴ and the Marine Strategy Framework Directive⁵ both have requirements to minimise or avoid the introduction of non-native species by human activities.

- 310 In 2004 the International Maritime Organization (IMO) adopted (although has not yet ratified) a Ballast Water Management Convention<sup>6</sup>. In 2011 the IMO adopted Biofouling Guidelines<sup>7</sup> and a set of guidance for recreational craft<sup>8</sup> (these are both currently voluntary). These both contain information on the management measures vessels of all sizes can take to reduce the risk of introducing non-native species.
- 311 Within Great Britain the Non-Native Species Secretariat provides biosecurity advice to prevent the spread of invasive plants and animals in British waters and many of the best practice measures are applicable to the marine environment.
- 312 Individual sectors also provide biosecurity advice, examples are the Green Blue website<sup>9</sup> which provides guidance in relation to boating activity and the Scottish Canoe Association<sup>10</sup>.

#### **Current status**

- Within the marine environment, the prevention aspect of the three-stage approach is particularly important as, in most cases, it would not be possible to control a species once it had been introduced.
- 314 There are a variety of ways in which a suspected non-native species can be recorded and the GB Non-Native Species Secretariat has a range of useful information in relation to how this can be done.

#### **Pressures**

315 Orkney Islands Council has a ballast water management policy<sup>11</sup> and has implemented a monitoring programme to identify any adverse environmental impacts of ballast water management and shipping activities. This will include monitoring for the presence of invasive non-native species. A list of seven high-risk species have been identified and if any of these are found as part of the Scapa Flow monitoring programme then Orkney Islands Council will follow the guidance given to them by the GB Non-Native Species Secretariat in terms of the action required.

## **General Policy 9: Invasive non-native species**

All developers and other users of the marine environment should take into account the risk of introducing and spreading non-native species and put in place biosecurity and management measures to minimise this risk. These measures will be most effective when a co-ordinated and collaborative approach is taken by developers and users of the marine environment.

Existing Codes of Practice, species control agreements and orders (under the WANE Act) and international guidelines should be used to develop these measures where relevant to the marine environment.

Where non-native species are known to be present, mitigation measures (e.g. an eradication plan) or a contingency plan should be put in place to minimise the risk of spreading the species.

## **Justification**

316 Invasive non-native species can have a negative impact on the marine environment and if all users of the marine environment put in place biosecurity and management measures this will reduce the risk of introducing and spreading non-native species. Creating and raising awareness of a wide range of marine users of the potential for non-native species to be introduced is important to ensure these measures are followed.

## Supporting spatial information

317 Non-native monitoring in Orkney. Contact: Jenni Kakkonen (Biologist), Orkney Islands Council, Marine Services. Tel. 01856 873636.

#### Marlin website

http://www.marlin.ac.uk/

#### **Marine Aliens**

http://www.marlin.ac.uk/marine aliens/

#### **Future considerations**

318 Managing the risk of introducing non-native species will be most effective where there is good awareness of the issue and a co-ordinated approach to putting in place measures to improve biosecurity, e.g. monitoring for non-native species. There is potential for marine users to consider implementing biosecurity plans in the PFOW area and this would be most effective if developers and marine users worked together to undertake monitoring and agree what action should be taken in the event of the introduction of a non-native species.

## **Further information**

<sup>1</sup> WANE Code of Practice on Non-Native Species

http://www.gov.scot/Resource/0039/00398608.pdf

<sup>2</sup> GB Non-Native Species Secretariat

http://www.nonnativespecies.org/home/index.cfm

<sup>3</sup> EU Regulation on Invasive Alien Species

http://ec.europa.eu/environment/nature/invasivealien/index en.htm

<sup>4</sup> Water Framework Directive

http://eur-lex.europa.eu/legal-content/EN/TXT/?uri=CELEX:32000L0060

5 Marine Strategy Framework Directive

http://eur-lex.europa.eu/legal-content/EN/TXT/?uri=CELEX:32008L0056

<sup>6</sup> Summary of IMO Ballast Water Management Convention

http://www.imo.org/About/Conventions/ListOfConventions/Pages/International-Convention-for-the-Control-and-Management-of-Ships%27-Ballast-Water-and-Sediments-(BWM).aspx

### <sup>7</sup> IMO Biofouling Guidelines

http://www.imo.org/blast/blastDataHelper.asp?data\_id=30766&filename=207(62).pdf

<sup>8</sup> Link to IMODOCS: (Register to find Guidance for minimizing the transfer of invasive aquatic species as biofouling (hull fouling) for recreational craft (Document BLG 16/5)).

http://www.imo.org/About/Pages/DocumentsResources.aspx

<sup>9</sup> The Green Blue (advice on non-native species and boating activities) http://www.thegreenblue.org.uk/boat users/antifoul and invasive species.aspx

## <sup>10</sup> Scottish Canoe Association guidelines

http://canoescotland.org/where-go/protecting-environment

## <sup>11</sup> Orkney Islands Council Ballast Water Policy

http://www.orkneyharbours.com/pdfs/bwm/Ballast%20Water%20Management%20 Policy%20for%20Scapa%20Flow%2010%20December%202013.pdf

#### Biosecurity information for Solway, Clyde and Shetland

**Solway:** http://www.solwayfirthpartnership.co.uk/invasive-non-native-species

Clyde: http://www.clydeforum.com/projects/invasive-species

**Shetland:** http://www.nafc.uhi.ac.uk/departments/marine-science-and-technology/ research/non-native-species-in-shetland

### Scottish Natural Heritage Non-native species information

http://www.snh.gov.uk/protecting-scotlands-nature/protected-species/non-nativespecies/

#### Alien invasive species and the oil and gas industry

http://www.ogp.org.uk/pubs/436.pdf

# **Section 5: Sectoral Policies**

### Introduction

- 319 A sectoral policy is one that is specifically relevant to the determination of an authorisation or enforcement decision for a particular type of development or activity. Having a suite of sectoral policies helps ensure the Plan is contributing to both high level government targets and helps meet our commitment to local sustainable development as outlined in our objectives.
- The sectoral policy themes provide a consistent framework to ensure the Plan delivers sustainable development through the identification of policies that deliver economic, social and environmental benefits for each sector.
- 321 Proposed developments and activities must comply with legal requirements and should adhere to all of the general policies, be cognisant of all the other sectoral policies and consider the likely cumulative impacts. In all cases, marine safety is paramount. The associated text for each policy includes relevant supporting information that should be taken into account.

## How they will be applied

**322** These polices will be applied proportionately to all development and activities under consideration. See Section 2 *How to use the Plan* for more information on the planning and licensing process.

## **Policy format**

- 323 To aid understanding of the Plan, all of the policies will be set out using the following format:
- A summary of how each of the sectoral policies contributes to meeting the objectives of the Plan is included at the start of the section (Table 4).
- 325 An analysis of the likely socio-economic and environmental effects of each of the sectoral policies can be found in the accompanying Sustainability Appraisal. The Sustainability Appraisal also explores the likelihood of cumulative effects associated with the collective group of general and sectoral policies, including consideration of the wider policy and regulatory context. These findings should be read in conjunction with this Marine Spatial Plan.

- 326 Background and context: in this section, a brief summary of the underlying reasons for the policy is set out.
- 327 Key legislation and policy guidance: the main legislative and policy drivers are provided; this is intentionally not an exhaustive list. It is acknowledged there are likely to be many supplementary and inter-linked policies and documents. Where legislation covers several policies, it will usually only be listed once in the most relevant policy to reduce repetition, therefore an element of cross-referencing will be required. A more comprehensive list is provided in Annex 2.
- 328 Current status: in this section, the baseline condition of the policy topic is outlined; where appropriate, further information may be found for most of these general policies in the Sustainability Appraisal.
- **329** Pressures: the issues leading to significant pressures on the policy topic are outlined. In some cases, these pressures may be applicable to a number of the polices therefore an element of repetition is unavoidable.
- **Policy:** this is the policy that will guide development and activities.
- Justification: this outlines both the key legislative drivers and, where appropriate, the feedback from the consultation on the Planning Issues and Options Consultation paper that informed the drafting of the Plan.
- Supporting spatial information: where data are readily available, links to 332 the underlying spatial data are provided. In most cases, these data layers will be hosted on Marine Scotland's National Marine Planning interactive (NMPi), therefore reference to it will not be repeated in each policy. NMPi is regularly updated so it should be consulted to ensure the most up-to-date information is used. This will ensure that the latest information is accessible as new research becomes available.
- 333 Future considerations: some of the likely significant issues that may be encountered during the life of the Plan and any subsequent regional marine plans are summarised.
- **334** Further information: this section will provide information on the key documents referenced in the policy and sources of additional information.
- **335 Information boxes:** throughout the Plan, information boxes are provided. These include supporting information, clarification of terms or legislation or provide examples related to the policy.

Table 4: The contribution of each of the Sectoral policies to the Plan objectives.

# Key:

Direct contribution
Indirect contribution
No clear contribution

Objective	Commercial fisheries	Aquaculture	Oil and gas	Renewable energy generation	Recreation, sport, leisure and tourism	Marine transport	Ports and harbours	Pipelines, electricity and telecommunications infrastructure	Marine aggregates	Defence
Support long-term productivity in the marine environment that provides benefits and prosperity for local communities and wider stakeholders.										
Support the transition to a low carbon economy.										
Encourage a sustainable coexistence and synergies between existing and new marine activities and developments, to the mutual benefit of multiple stakeholders.										
Provide reliable information on existing and proposed marine activities.										
Promote best practice to manage and make use of natural resources within sustainable limits.										

Objective	Commercial fisheries	Aquaculture	Oil and gas	Renewable energy generation	Recreation, sport, leisure and tourism	Marine transport	Ports and harbours	Pipelines, electricity and telecommunications infrastructure	Marine aggregates	Defence
Within an ecosystem approach, protect and enhance the biological, chemical and physical functioning of the marine and coastal environment, the scenic quality and coastal character.										
Promote an ecosystem based approach to the management of human activities to support the achievement of Good Environmental Status of marine and coastal waters under Marine Strategy Framework Directive.										
Support the cultural and social well-being of local communities including the maintenance and enhancement of quality of life, and visual amenity in coastal areas.										
Support management of the marine environment, marine development and infrastructure that mitigates and is resilient to the effects of climate change.										

Objective	Commercial fisheries	Aquaculture	Oil and gas	Renewable energy generation	Recreation, sport, leisure and tourism	Marine transport	Ports and harbours	Pipelines, electricity and telecommunications infrastructure	Marine aggregates	Defence
Support sustainable management of the coastal zone and inshore waters, including minimising and mitigation of cumulative impacts from marine developments.										
Identify marine planning and/or governance related issues to inform the future regional marine planning process.										
Pilot the development of an integrated marine planning policy framework for the future North Coast and Orkney Scottish Marine Regions.										
Assist Plan users to navigate the complex legislative and policy framework more easily and effectively.										
Provide a clear strategic direction and greater certainty for prospective developers, investors and local communities in the Pentland Firth and Orkney Waters area.										

#### **SECTORAL POLICY 1: COMMERCIAL FISHERIES**

## **Background and context**

- 336 Fishing is a long-established industry within the Pentland Firth and Orkney Waters and includes a range of different fisheries such as herring, mackerel, haddock, cod, whiting, saithe, monkfish and prawn. Additionally, the shellfish (lobster, brown and velvet crab, whelk and scallop) industry has an important role in this area. Fishing is an important and integral part of these communities and provides employment in areas where there may be few alternative opportunities. Fishing also contributes to supporting a self-sufficient community, particularly on the islands. Fishing in this region can often be carried out from small ports in remote, rural communities and can be an important link in maintaining the local community and associated services.
- Fishing, by its very nature, is a dynamic industry and, when assessing any impact developments may have on this industry, the importance of safe access to all areas of the sea such as the seabed, water column and sea surface and navigational access to and from landfall areas that support vessels should be taken into account. Other considerations in relation to the impact that development may have are spawning and nursery areas, which may not necessarily be fished, but are important in maintaining fish stocks.

## Key legislation and policy guidance

- 338 Within the UK finfish fisheries are managed through the EU Common Fisheries Policy (CFP) and there are further requirements in relation to the Marine Strategy Framework Directive (MSFD). The MSFD aims to deliver Good Environmental Status (GES) and for fisheries requires that "populations of all commercially exploited fish and shellfish are within safe biological limits, exhibiting a population age and size distribution that is indicative of a healthy stock".
- 339 There is an Inshore Fisheries Group (IFG) for Moray and the North Coast and an Orkney Management Group (chaired by Orkney Sustainable Fisheries Ltd) which serves a similar purpose<sup>1</sup>. Inshore Fisheries Groups (IFGs) are non-statutory bodies that aim to improve the management of Scotland's inshore fisheries out to 6 nautical miles, and to give commercial inshore fishermen a strong voice in wider marine management developments. The National Marine Plan notes IFGs should work with all local stakeholders to agree joint fisheries management measures that reflect the objectives of regional marine plans.
- 340 There is legal recognition and general acceptance of a public right to fish. However, that right is not absolute; it is restricted by statute and regulated by Ministers on the public's behalf through licensing and other means.
- When determining an application for a marine licence under the Marine (Scotland) Act 2010 the Scottish Ministers must have regard to, amongst other considerations, the need to prevent interference with legitimate uses of the sea (Section 27(1)(a)(iii)).

- When making a determination decision, the minister will be informed by recommendations that will include any objections raised regarding a development that is likely to have an impact on fishing. Fishermen would have the opportunity to raise issues during the consultation process and any development that is likely to have an impact on fishing would require the developer to liaise with fishermen and take their concerns into account. If necessary, a liaison group, e.g. a Commercial Fisheries Working Group, would be set up to help resolve issues between the developers and fishermen.
- **343** For the renewables industry there is guidance in place to assist this process: the Fishing Liaison with Offshore Wind and Wet Renewables (FLOWW) Best Practice<sup>2</sup> Guidelines.

#### **Current status**

- 344 The Scottish Sea Fisheries Statistics are published each year and provide information in relation to fishing and associated employment in Scotland. The most recent document relates to 2013 and was published in September 2014<sup>3</sup>.
- The following paragraphs summarise the findings of a Marine Scotland publication on Value Added in the Fish Supply Chain in Orkney and Northern Highlands<sup>4, 5</sup>. Landings in Orkney are dominated by under 15m vessels landing crustaceans (predominantly crab) whereas in Scrabster the landings are dominated by demersal species from over 15m vessels as well as landings from larger crabbing vessels.
- 346 The fishing industry also supports employment onshore in terms of processing, transport and associated activities and a study undertaken by Marine Scotland outlines the value of landings in the Pentland Firth and Orkney Waters region and the impacts on the processing sector and the economic benefits to this region.
- 347 Within Orkney, a fisherman's cooperative business model has been set up by the Orkney Fishermen's Society and this is closely linked to providing product marketed as coming from Orkney waters to a range of UK supermarkets as well as live shellfish export to the EU and beyond. This success means that there is a high value associated with the inshore fishery and it is important for the marketing and reputation of the product that it is provided by the inshore fishery fleet. The fishermen in Orkney are also supported by the Orkney Fisheries Association and both these organisations make representations on behalf of the local fishing industry.
- 348 In Caithness and Sutherland there is a different type of industry in that it is traditionally a landing port although there is some primary processing industry in the area. The industry relies on export to markets in Scandinavia and Asia. The area does not have local organisations representing the fishermen in the way that Orkney does but if they are a member of a national organisation their interests will be represented at that level.

## **Pressures**

- 349 Owing to the nature of the fishing industry, there is potential for interactions with a range of other sectors. Some of these may be positive but there is also potential for interactions that would require careful planning to avoid displacement or socio-economic impacts on fishermen. Secondary interactions, such as impacts from non-native species, also need to be taken into account.
- 350 Marine developments have the potential to prevent or displace fishing activities and could damage fishing habitats, grounds, nursery or spawning areas and fish stocks. These impacts could be temporary or permanent depending on the type of development and the degree of disturbance.
- 351 Spatial information such as ScotMap and maps of spawning and nursery grounds can help determine where the important fishing grounds are but, owing to the fact fishing may change over time, ongoing consultation will be essential to obtain up-to-date information. The effects of development in the long- and short-term should be considered as should the cumulative impact of developments in the area.
- 352 Consultation with local fishermen and the relevant organisations (including, but not limited to, Scottish Fishermen's Federation, Scottish Pelagic Fishermen's Association, Scottish White Fish Producers Association, Orkney Fisheries Association and Orkney Fishermen's Society) will be needed for any proposed development.
- 353 Use of best practice guidance (e.g. Fisheries Liaison with Offshore Wind and Wet Renewables (FLOWW)) is recommended for any proposed development.

# Information Box 20 ScotMap

ScotMap is a Marine Scotland project which provides spatial information on the fishing activity of Scottish registered commercial fishing vessels under 15m in overall length. The data were collected during face-to-face interviews with individual vessel owners and operators and relate to fishing activity for the period 2007 to 2011. Interviewees were asked to identify the areas in which they fish, and to provide associated information on their fishing vessel, species targeted, fishing gear used and income from fishing.

The dataset, as of July 2013, is based on interviews of 1,090 fishermen who collectively identified 2,634 fishing polygons, the majority of which relate to creel (pot) fishing. The data collected were aggregated and analysed to provide raster data and mapped outputs of the monetary value, relative importance (relative value) and the usage (number of fishing vessels and number of crew) of seas around Scotland.

Not all fishermen initially targeted for the ScotMap project were interviewed (72% vessel coverage overall) and not all those interviewed provided earnings information (10% earnings disclosure decline rate overall).

Individuals defined their fishing areas with variable levels of precision. Users of the data should be aware of this, particularly of the coverage provided by the ScotMap data which varies regionally.

## **Sectoral Policy 1: Commercial fisheries**

The Plan will support proposals for developments where it can be demonstrated that:

- existing fishing opportunities and activities will be safeguarded wherever possible
- an ecosystem based approach to the management of fishing which ensures the sustainability of fish stocks and avoids damage to fragile habitats has been implemented
- protection for vulnerable commercial stocks (in particular for juvenile and spawning stocks through continuation of sea area closures, where appropriate)
- other sectors take into account the need to protect fish stocks and sustain healthy fisheries for both economic and conservation reasons
- consultation regarding the proposal has been undertaken with local fishers and representatives of local and national fisheries organisations and Inshore Fisheries Groups (or equivalent)

The following key factors should be taken into account when deciding on uses of the marine environment and the potential impact on fishing:

- the cultural and economic importance of fishing, in particular to vulnerable coastal and island communities
- the potential impact (positive and negative) of marine developments on the sustainability of fish and shellfish stocks and resultant fishing opportunities in the PFOW area
- the environmental impact on fishing grounds (such as nursery, spawning) areas), commercially-fished species, habitats and species more generally
- the potential effect of displacement on: fish stocks; the wider environment; use of fuel; socio-economic costs to fishers and their communities and other marine users
- port and harbour operators should seek to engage with fishing and other relevant stakeholders at an early stage to discuss any changes in infrastructure, including commercial policy, that may affect them
- any port or harbour developments should take account of the needs of the dependent fishing fleet with a view to avoiding commercial and environmental harm where possible

Continued on next page

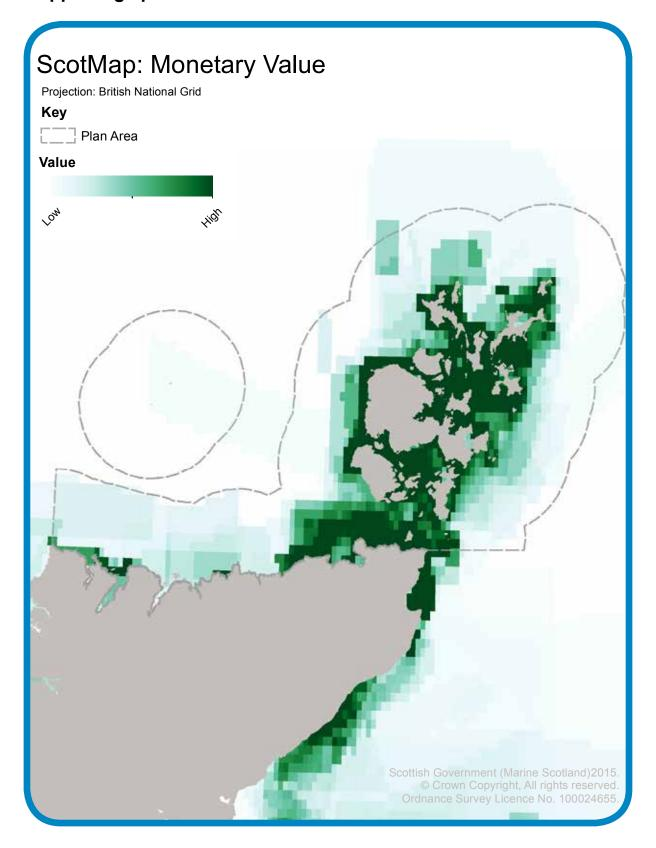
#### Sectoral Policy 1: Commercial Fisheries continued

- Inshore Fisheries Groups, or the local equivalent, should work to agree joint fisheries management measures within inshore waters
- where existing fishing opportunities or activity cannot be safeguarded, a
  Fisheries Management and Mitigation Strategy should be prepared as
  outlined in the National Marine Plan. All efforts should be made to agree
  the Strategy with local fisheries interests who should also undertake to
  provide transparent and accurate information and data to help complete
  the Strategy. The Strategy should be drawn up as part of the discharge
  of conditions of permissions granted

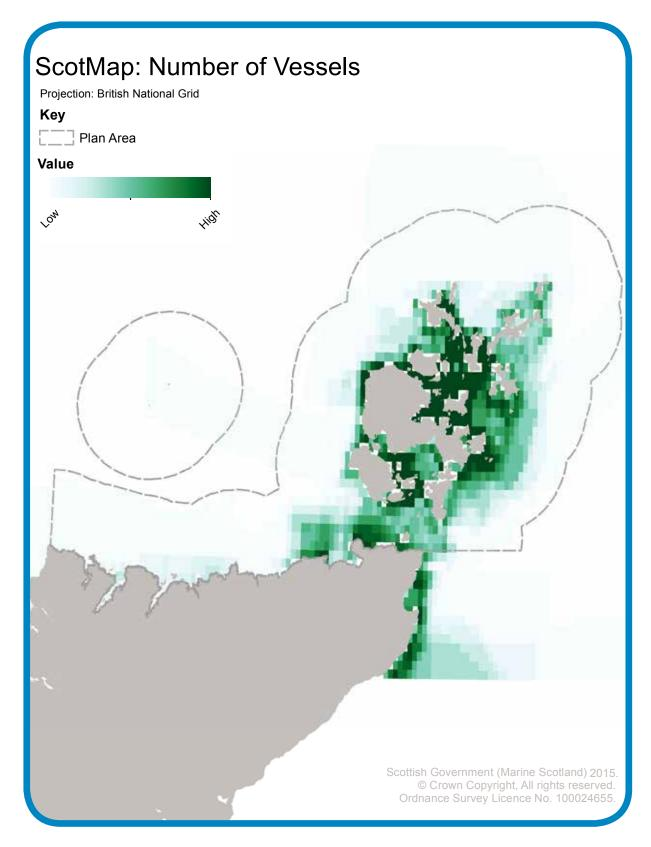
#### **Justification**

354 Fishing and the associated socio-economic benefits it brings to the local economy is important to the region. Development in the marine environment can have a number of impacts on the industry such as restricting access, damaging important habitats and displacing fishing effort to other areas. This policy seeks to safeguard the commercial fisheries industry and its associated benefits.

## **Supporting spatial information**



Map 13: Monetary value of commercial fishing by boats under 15m in length in the Pentland Firth and Orkney Waters area between 2009 and 2011. Data comes from Marine Scotland's ScotMap project and was collected by interview.



Map 14: Number of vessels under 15m in length involved in commercial fishing between 2009 and 2011 in the Pentland Firth and Orkney Waters area. Data comes from Marine Scotland's ScotMap project and was collected by interview.

## **Future considerations**

355 The future development of Marine Planning Partnerships, working with the Moray Firth and North Coast Inshore Fisheries Group, the Orkney Management Group and local organisations (such as the Orkney Fishermen's Society and Orkney Fisheries Association) and the local authorities could inform a regional model of marine management.

## **Further information**

<sup>1</sup> http://www.gov.scot/Topics/marine/Sea-Fisheries/InshoreFisheries/IFGs

#### <sup>2</sup> FLOWW Good Practice Guidelines

http://www.thecrownestate.co.uk/media/5693/floww-best-practice-guidance-foroffshore-renewables-developments-recommendations-for-fisheries-liaison.pdf

#### 3 Scottish Sea Fisheries Statistics

http://www.gov.scot/Topics/Statistics/Browse/Agriculture-Fisheries/ PubFisheries

4 Pentland Firth Orkney Waters Marine Spatial Plan: Value Added in the Fish Supply Chain in Orkney and Northern Highlands

http://www.gov.scot/Publications/2014/12/2317/downloads

5 The Importance for the Fish Processing and Merchanting Sector of Landings of Fish from the Waters of Pentland Firth and Orkney to the Local and Scottish **Economies** 

http://www.gov.scot/Publications/2014/12/5337

#### ScotMap

http://www.gov.scot/Topics/marine/science/MSInteractive/Themes/ScotMap

Kingfisher Information Service – Offshore Renewables and Cables Awareness http://www.kis-orca.eu/

#### KIMO International

http://www.kimointernational.org/Home.aspx

## **SECTORAL POLICY 2: AQUACULTURE**

## **Background and context**

356 Aquaculture in Scotland helps provide food for the domestic market, export income and a range of employment opportunities, especially in the Highlands and Islands. The industry provides considerable benefit for fragile economic areas, including supply chains, processing and research. Direct production contributes turnover for Scotland of at least £550 million, with an additional £800 million in supply chain revenue and £270 million of added value.

In Orkney and North Sutherland, the sector generates around £60 million per annum. This sector therefore delivers significant economic and social benefit to the area.

# Information Box 21 Seaweed harvesting and culture

The Scottish Government recently consulted on a policy statement regarding commercial seaweed cultivation as well as options for managing the sustainable growth of the seaweed wild harvesting industry. The consultation analysis is now available (see *Further information* section) and the final policy statement will be published in 2015. Once more details are available, subsequent regional marine plans can be updated.

## Key legislation and policy guidance

358 Aquaculture for the purposes of this document covers 'fish farming' which is legally defined in the Town and Country Planning (Scotland) Act 1997¹ (as amended) as "the breeding, rearing or keeping of fish or shellfish" (which includes any kind of crustacean or mollusc). This was amended by the Town and Country Planning (Marine Fish Farming) (Scotland) Regulations 2013² to include any kind of sea urchin. At the time of writing, seaweed cultivation is not covered by this Act.

Unlike most other marine development, marine fish farming out to 12 nautical miles, excluding seaweed, requires planning permission under the Town and Country Planning (Scotland) Act 1997, not Marine Scotland as is the case for most marine activities. Thus, the two local authorities, Orkney Islands Council and the Highland Council determine fish farming planning applications. Their respective Local Development Plans set out the key policies and criteria against which planning applications will be assessed.

360 In addition, Orkney Islands Council has detailed Supplementary Guidance<sup>3</sup> to aid sustainable development of the sector and Highland Council is developing similar guidance<sup>4</sup>. The policies in this document do not intend to add any further policy burden but to aid sustainable development by providing information on the wide variety of factors to be considered when developing this sector, including development of shore-based facilities such as processing plants.

361 In addition to planning permission, most marine fish farming requires a seabed lease from the Crown Estate. Fish farming developments may also require a marine licence or authorisation from various Marine Scotland departments for some activities. For example, a marine licence from MS-LOT is required to safeguard navigation. Marine Scotland Science implements measures that regulate the movement of live fish with a view to preventing the spread of fish diseases. It issues a marine licence covering navigation issues and deposits in the marine environment, including discharges from well boats when used for treating fish. When a commercial activity could cause disturbance to a European Protected Species, Marine Scotland may issue a licence for the activity. For example, it is the licensing authority for seals under the Marine (Scotland) Act 20105, and it can issue licences and guidance for the killing of seals to protect the welfare of farmed fish. Another section of Marine Scotland, the Fish Health Inspectorate, issues consents for an Aquaculture Production Business Authorisation under the Aquatic Animal Health (Scotland) Regulations 20096.

362 Under the Water Environment (Controlled Activities) (Scotland) Regulations 2011<sup>7</sup>, the Scottish Environment Protection Agency (SEPA) regulates activities which may pose a risk to the water environment. For finfish farming, SEPA sets limits on the types and amount of fish (maximum allowable biomass) that can be held in a cage configuration and the amount of medicines (chemotheraputants) that can be discharged into the environment from the fish cages. Known as a CAR licence, sites are assessed on the likely effects of discharges on an individual and cumulative basis, from a development on both the water column and the benthic environment. CAR licences are not required for shellfish farms. A parallel licensing regime exists under the Marine Act where chemotherapeutants are released from well boats following sea lice treatment.

#### **Current status**

363 Orkney and North Highland has a mix of both finfish and shellfish farming, mainly involving salmon, mussels and oysters. In Sutherland, there are several shellfish farms and two finfish farms in Loch Eriboll and a large oyster farm in the Kyle of Tongue but there are no active shellfish sites along the north coast of Caithness. Orkney has numerous finfish sites, mainly situated on the more sheltered eastern and southern coasts of the mainland, Hoy and Westray.

364 Current Scottish Planning Policy (2014)<sup>8</sup> has a presumption against further marine finfish farm developments on the north (and east) coasts to safeguard migratory fish species.

#### **Pressures**

365 Some key industry-specific pressures are the ability to attract suitably skilled staff, a perceived lack of space for new sites, suitably robust equipment that can deal with the challenging marine environment and in the case of shellfish, water quality. Work under way by Marine Scotland for the Spatial Planning for Aquaculture project will map areas of constraint and opportunity.

## **Sectoral Policy 2: Aquaculture**

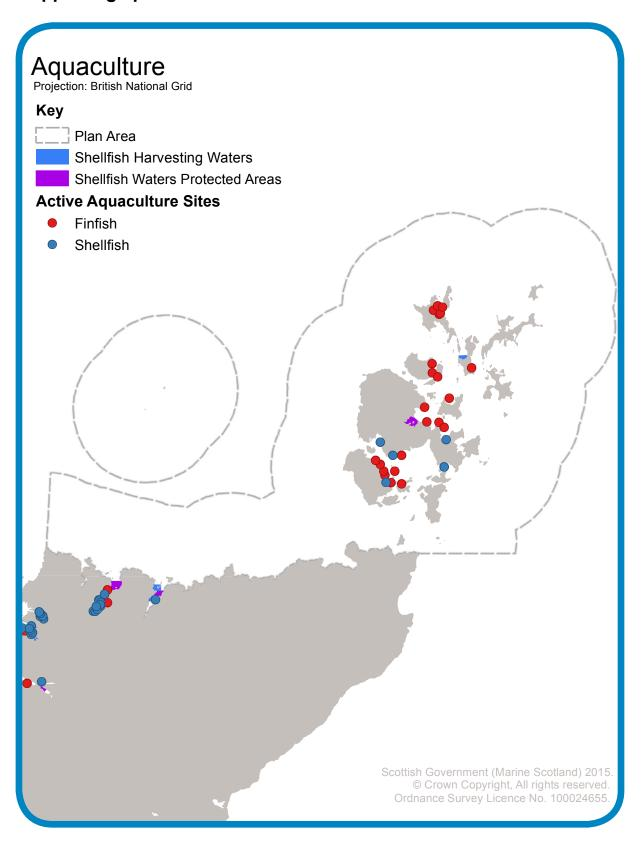
Aquaculture developments may be supported in principle by the Plan where they are in compliance with:

- Local Development Plans for Orkney Islands Council or Highland Council
- Aquaculture Supplementary Guidance for Orkney Islands Council or any Aquaculture Supplementary Guidance for Highland Council

## **Justification**

This policy highlights the main considerations to be taken into account for this industry, which represents a significant element of the marine activity in the PFOW.

## **Supporting spatial information**



Map 15: Active finfish and shellfish aquaculture sites and shellfish water designations in the Pentland Firth and Orkney Waters Plan area.

## **Future considerations**

367 Subsequent regional marine plans will provide continued guidance and support for this sector where appropriate.

368 If there is a desire from the sector to move sites further offshore, further guidance may be needed on the impacts of new technologies and practices. Similar issues are also seen in other EU member states, with a view to promoting the development of fish farming further offshore. If in due course, developers wish to consider aquaculture sites beyond three nautical miles or as progress is made on multi-trophic aquaculture, whereby more than one species is farmed at a single site, further policy guidance or legislation may be required.

## **Further information**

- <sup>1</sup> Town and Country Planning (Scotland) Act 1997 (as amended) http://www.legislation.gov.uk/ukpga/1997/8/contents
- <sup>2</sup> Town and Country Planning (Marine Fish Farming) (Scotland) Regulations 2013 http://www.legislation.gov.uk/ssi/2013/277/contents/made
- 3 Orkney Aquaculture Supplementary Guidance http://www.orkney.gov.uk/Service-Directory/R/aquaculture-supplementary-guidance. htm
- <sup>4</sup> Draft Highland Aquaculture Supplementary Guidance (due Spring 2015. This will update existing aquaculture framework plans.)
- <sup>5</sup> Marine (Scotland) Act 2010 http://www.legislation.gov.uk/asp/2010/5/contents
- <sup>6</sup> Aquatic Animal Health (Scotland) Regulations 2009 http://www.legislation.gov.uk/ssi/2009/85/contents/made
- <sup>7</sup> Water Environment (Controlled Activities) (Scotland) Regulations 2011 http://www.legislation.gov.uk/ssi/2011/209/contents/made
- 8 Scottish Planning Policy 2014 http://gov.scot/Publications/2014/06/5823

#### **Scotland's Marine Atlas**

http://www.gov.scot/Topics/marine/science/atlas

#### **Scotland's Aquaculture**

http://aquaculture.gov.scot/

#### An Assessment of the Benefits to Scotland of Aquaculture

http://www.gov.scot/Topics/marine/Publications/publicationslatest/farmedfish/ **AqBenefits** 

## Seaweed consultation report

http://www.gov.scot/Publications/2014/11/5316

## Marine Scotland - Running a Fish Farm

http://www.gov.scot/Topics/marine/Fish-Shellfish/18716

## The siting and design of aquaculture in the landscape: visual and landscape considerations (2011)

http://www.snh.gov.uk/publications-data-and-research/publications/search-thecatalogue/publication-detail/?id=113

## The Crown Estate: Aquaculture Guidance

www.thecrownestate.co.uk/coastal/aquaculture/

## **SEPA: Aquaculture Guidance**

http://www.sepa.org.uk/water/water regulation/regimes/aquaculture/marine aquaculture.aspx

## **SECTORAL POLICY 3: OIL AND GAS**

## **Background and context**

- Within Orkney, the oil and gas industry has played an important role since the 1970s in providing employment and supporting the wider local economy. Crude oil is imported to the Flotta Oil Terminal through a 30-inch subsea pipeline from several offshore installations in the Flotta Catchment Area (FCA). The terminal operators, Talisman Energy, signed an agreement in 2012 to provide transportation and processing services to the Golden Eagle Development, which is located 70km north east of Aberdeen and the second largest oil discovery in the UK North Sea. It is expected this will ensure the operation of the terminal for many years and means there will be ongoing activities in the oil and gas industry within the Plan area.
- 370 Scapa Flow is also one of the principal locations in Europe for Ship-to-Ship (STS) operations of the transfer of crude and fuel oils. Scapa Flow offers a large, sheltered, deep-water designated anchorage for these operations. There have been over 180 STS transfers conducted in Scapa Flow since 1980.
- 371 In Caithness, the oil and gas industry will be supported by an agreement to build an oil supply base in Scrabster and the ongoing use of the airport at Wick John O'Groats Airport as a transport hub for oil workers and ship crews.

## Key legislation and policy guidance

- 372 Offshore oil and gas activity is well established and is subject to strict environmental regulations and considerations and these can be found at www.gov.uk.
- 373 The Department for Energy and Climate Change (DECC) within the UK Government is currently responsible for regulating the licensing, exploration, exploitation (production) and decommissioning relating to the oil and gas industry. However, the regulatory functions other than those relating to safety and the environment are due to be transferred to a new Oil and Gas Authority. The new authority is expected to be established as an executive agency on 1 April 2015.
- 374 DECC acts under powers Parliament has given to the Secretary of State for Energy and Climate Change in the Petroleum Act 1998 to regulate offshore oil and gas operations. DECC has also developed a comprehensive environmental legislative regime to underpin its regulatory activities.
- Within the Plan area (out to 12 nautical miles) DECC is responsible for environmental impact assessment and habitat and species issues in relation to the Petroleum Act functions. However, DECC's environmental regulations relating to emissions and discharges do not apply in internal or controlled (0-3 nautical miles) waters and competence in relation to pollution matters in these areas rests with the Scottish Government.

## Current status

- 376 The Scottish Government has its own oil and gas industry strategy<sup>1</sup>, which reinforces the long-term future of the industry in Scotland and the priorities for industry, government and others to realise these opportunities. The Scottish Government has also pledged<sup>2</sup> to work with this sector to maintain competitiveness, facilitate the transfer of skills and knowledge to other sectors and to utilise Scottishbased skills in world markets. This will support Scotland's economic recovery.
- There is likely to be ongoing activity in the offshore oil and gas sector for many years and the impact it can have in terms of interactions with other users, the environment, climate change and decommissioning, all need to be managed and taken into account.

#### **Pressures**

- 378 There is potential for both positive and negative interactions between oil and gas exploration and extraction and other marine users. The main interactions in the Pentland Firth and Orkney Waters area are likely to be with the offshore wind, marine renewables (wave and tidal stream) and fishing industries.
- 379 Marine renewables technology is still developing and knowledge is being gained regarding how spatially compatible this industry is likely to be with the oil and gas industry. However, the transfer of marine operations skills from the oil and gas industry has the potential to reduce costs of developing renewable projects.
- 380 The requirement for 500-metre exclusion zones around oil and gas infrastructure could interfere with fishing operations through displacement. Pipelines, unless buried, can also have an impact by causing an obstruction to fishing. Post lay trawls can be carried out to ensure the areas where pipelines have been laid are snag- and debris-free.
- 381 In some cases however, the fishing industry could benefit financially when employed by the oil and gas sector during installation, e.g. acting as guard vessels or as a fisheries liaison for geological surveys.
- 382 Oil and gas production can result in a range of environmental pressures, the main ones being oil spill, noise from exploration (e.g. seismic survey) and production and chemical or oil contamination of seawater, sediments and fauna. The operational pressures are mitigated through regulation but unplanned events, e.g. an oil spill, could result in damage to the environment.
- 383 Construction, protection and decommissioning of infrastructure can result in the local loss of species and habitat but can be mitigated to ensure the effect is limited to a small footprint. Infrastructure can also provide substrate for colonisation and shelter for fish.

## **Sectoral Policy 3: Oil and gas**

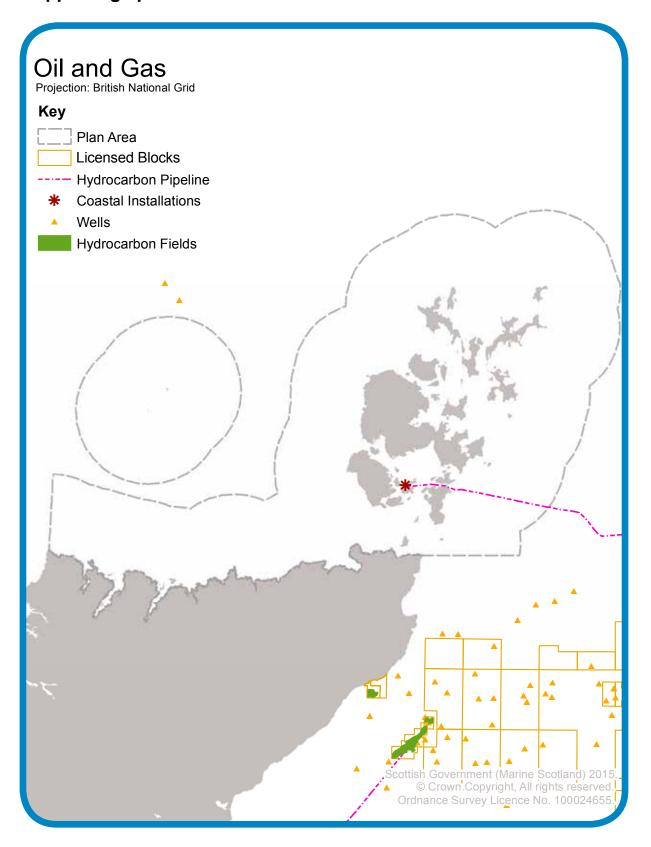
Exploration and production of oil and gas will be supported by this Plan, working with DECC and, when established, the new Oil and Gas Authority and Competent Authority when:

- oil and gas exploration and production are conducted in accordance with regulations
- there is an approved Oil Pollution Emergency Plan in place that has the agreement with the appropriate authorities to respond to any accidental release of oil or gas and related hazardous substances
- all oil and gas platforms will have in place nine nautical mile consultation zones in line with Civil Aviation guidance
- connections to shore base and associated infrastructure take into account environmental and socio-economic constraints
- appropriate monitoring programmes and detailed restoration and maintenance proposals based on standard best practice are in place
- re-use of oil and gas infrastructure is considered and, where not practicable, decommissioning must take place in line with standard practice, and as allowed by international obligations

## **Justification**

384 The oil and gas industry has been a part of this area for many years and has made, and will continue to make, a significant contribution to the economy of the area. There are risks and potential impacts associated with this industry which will continue to be controlled by strict environmental regulations and considerations. In some cases there is also potential for the oil and gas industry and other marine users to work together to mitigate negative impacts.

## **Supporting spatial information**



Map 16: Oil and gas infrastructure and activity in the Pentland Firth and Orkney Waters area.

#### **Future considerations**

385 DECC operates a competitive system of licence awards. Most licences are issued in licensing rounds, where applicants compete for exclusive licences over particular geographical areas. When DECC issues a production licence to a company (or group of companies), it is giving that licensee exclusive rights to explore for, drill for, and produce native oil and gas within a specified area. Licensees must be assured of this exclusive right before they make the necessary investments to develop oil and gas fields. Exclusivity also prevents competing companies trying to exploit the same resource.

In the area around the PFOW there is potential for some future development as during the DECC 28th Leasing Round<sup>3</sup> there were some 'Promote Licences with Drill or Drop requirement' issued in Blocks near this area. This would require operators to review available data and develop a work programme within two years of the licence being issued. If this is not done then the licence may be dropped, or extended to undertake work commitments for the Block proposed by the operator.

387 The new Oil and Gas Authority will be established with the regulatory function to be split from DECC environmental functions. The EU Directive 2013//30/EU<sup>4</sup> on the safety of offshore oil and gas operations will also be implemented by the Health and Safety Executive and DECC as joint competent authority.

## **Further information**

## <sup>1</sup> Scotland's Oil and Gas Strategy 2012-2020

http://www.scottish-enterprise.com/knowledge-hub/articles/publication/oil-and-gas-industry-strategy

<sup>2</sup> Scottish Government Supporting Economic Recovery – 10 Energy Pledges http://www.gov.scot/Topics/Business-Industry/Energy/Action/economic-recovery/10-Pledges

## <sup>3</sup> DECC – 28th Licensing Round

https://www.gov.uk/oil-and-gas-licensing-rounds#th-round---awards

### <sup>4</sup> EU Directive 2013//30/EU - Offshore Directive

http://eur-lex.europa.eu/LexUriServ/LexUriServ.do?uri=OJ:L:2013:178:0066:0106:EN:PDF

## **Department of Energy and Climate Change** – Information on Oil and Gas regulation and licensing

https://www.gov.uk/government/policies/providing-regulation-and-licensing-of-energy-industries-and-infrastructure/supporting-pages/environmental-regulation-of-offshore-oil-gas-and-carbon-dioxide-storage-activities

#### Scottish Natural Heritage - Oil and Gas

http://www.snh.gov.uk/land-and-sea/managing-coasts-and-sea/oil-and-gas/

A Fishing Industry Guide to Offshore Operators Petroleum Act, 1998 http://www.gov.scot/Resource/Doc/158590/0043011.pdf

## **Safety Zones**

http://www.legislation.gov.uk/ukpga/1987/12/part/III

**Civil Aviation Authority Policy and Guidance on Wind Turbines** 

http://www.caa.co.uk/docs/33/cap764.pdf

**Health and Safety Executive – Offshore Directive** 

http://www.hse.gov.uk/offshore/directive.htm

## **SECTORAL POLICY 4: RENEWABLE ENERGY GENERATION**

## **Background and context**

- 387 Scotland has set a target of generating the equivalent of 100% of Scotland's electricity demand from renewable resources by 2020 and to deliver an 80% reduction in greenhouse gas emissions by 2050. The PFOW area is very well placed to contribute to achieving these targets by utilising offshore wind and marine renewables (wave and tidal stream) resource.
- 388 The PFOW area has some of the best sources of marine renewable energy generation (also referred to as marine renewables or marine energy) in the UK¹ and the Orkney-based European Marine Energy Centre (EMEC)² provides a globally unique facility for testing marine energy devices. The area currently has a total of 13 Crown Estate Agreements for Lease areas, eight held by developers and five held by EMEC for sea trials and testing. One commercial project (Meygen Phase 1) was licensed and consented in January 2014.
- Sustainable growth of marine renewable energy and the potential for co-existence with other marine users is a key objective of the Plan. This could mean using renewables in combination with other sectors or sharing space, where health and safety requirements permit, with other marine users. For example, the Plan Options identified in the Sectoral Marine Plans have the potential for some of the area to be developed by the marine renewable sector and any part of the area that is not taken up by this industry has the potential to be utilised by other marine users.

## Key legislation and policy guidance

- 390 Two reports published by the Scottish Government, the Marine Energy Group's Roadmap 2009<sup>3</sup> and the Offshore Wind Energy Group's Offshore Wind Route Map 2013<sup>4</sup> outlined the opportunities and challenges associated with the development of the offshore and marine renewable energy industry.
- 391 The UK Marine Policy Statement<sup>5</sup> notes that contributing to securing the UK's energy objectives, while protecting the environment, will be a priority of marine planning and outlines a number of issues to be taken into consideration by marine planners when developing marine plans.
- 392 Scotland's policy on how energy targets will be met is described in the Electricity Generation Policy Statement 2013<sup>6</sup> and highlights ways in which offshore renewable energy can contribute to the Scottish targets.
- 393 National Planning Framework 3<sup>7</sup> notes that terrestrial and marine planning has a key role to play in reaching Scotland's ambitious energy targets by facilitating development, linking generation with consumers and guiding new infrastructure to appropriate locations.
- 394 Planning for offshore renewable energy in Scotland has resulted in Sectoral Marine Plans to steer the location of commercial scale (i.e. 30MW for wave and tidal and 100MW for offshore wind) offshore renewable energy developments. Within the PFOW area there are seven Plan Options, one for wind, two for wave and four for tidal.

## **Information Box 22 European Marine Energy Centre (EMEC)**

EMEC was established in 2003 and provides a unique open-sea testing facility for wave and tidal technologies.

Orkney is an ideal base for such a centre as it combines robust testing conditions in a harsh marine environment with proximity to sheltered waters and harbours.

EMEC has 14 full-scale test berths and also offers two scale text sites where smaller scale devices, or those at an earlier stage in their development, can be tested in less challenging conditions.

- 395 The Plan Option areas represent the strategic development zones in which commercial scale projects should be sited although it is not expected that the whole of each Plan Option area will be fully developed. Developers can propose using areas outwith these Plan Options but this may present a higher risk in consenting terms.
- 396 The geographical scope is 0-200 nautical miles for the Sectoral Marine Plans and their associated Regional Locational Guidance whereas this Marine Spatial Plan and its Regional Locational Guidance covers 0-12 nautical miles.

#### **Current status**

- 397 The PFOW area has been recognised as a place where there are unparalleled opportunities for marine renewable energy development. The European Marine Energy Centre is the only one of its kind in the world and the PFOW was designated as a Marine Energy Park in July 20128. The Marine Energy Park is designed to accelerate the commercialisation of wave and tidal stream technologies and to promote the region on a worldwide scale to secure economic and social benefits.
- 398 The PFOW area has eight Crown Estate Agreements for Lease that can be used for marine renewable energy development, these will be considered as "planned development at the licensing stage" for the Plan. As noted above there are also seven Plan Options identified in this area by the Sectoral Marine Plans.
- Both Agreement for Lease and Plan Options are large areas and renewable energy developers would be unlikely to utilise the total area so there are options for sharing and co-location with other industries as noted above.
- 400 Any proposals for offshore wind or marine renewable development will be subject to licensing and consenting processes. The Plan Options and other material considerations will be taken into account by decision-makers but each application is considered on a case-by-case basis.
- Regional Locational Guidance specific to the PFOW area has been produced and this provides a decision support tool for developers, councils and government.

402 There is a wide variety of data being collected as part of EMEC's work and the ongoing requirement for monitoring and research as part of the licensing and consenting process for proposed development in the Agreement for Lease areas. These data are a valuable resource in helping assess the impact of marine renewable developments on a variety of receptors.

#### **Pressures**

- 403 The knowledge regarding the pressures and impacts associated with offshore wind and marine renewables differ to some extent owing to the industries being at different stages of development. The pressures and impacts will also differ in terms of the technology type, size, structure and siting, of the device(s).
- There is potential for impact on existing marine users and the marine environment, e.g. competition for space, navigational restrictions, fishing displacement, and impacts on sectors such as aquaculture, marine recreation and tourism and shipping and defence.
- 405 The impacts on the marine environment include, but are not limited to, visual impact, adverse impacts of noise on marine fish and mammals, collision risk to birds and marine mammals and effects on hydrodynamics and consequent sediment movement.
- 406 As marine renewables, i.e. wave and tidal stream, are at an early stage of development, it is acknowledged that there remain knowledge gaps regarding the impact of some of these pressures. There is ongoing research, particularly in the PFOW area, to provide the evidence required to better understand the impact that marine technologies may have on the marine environment.
- 407 There is a need for more research to assess the impact on existing marine users, e.g. fishing displacement, shipping, tourism and recreation. As the industry develops there will be a need to undertake monitoring at all stages of the development to obtain the evidence needed to inform decision-making.
- 408 Although there are a variety of pressures and some of the impacts are not well understood, many of these can be avoided or minimised by ensuring that there is early communication between all sectors to identify the impacts and mitigation measures. Use, and ongoing improvement, of Regional Locational Guidance developed with stakeholders will assist with fine-scale siting for development in areas where there is least constraint.
- 409 There are several sets of guidance that have been issued including, but not limited to, the Fishing Liaison with Offshore Wind and Wet Renewables Group (FLOWW) Offshore Renewables and Fisheries Liaison Guidance<sup>9</sup>, updates to existing government guidance for mariners and developers from the Nautical and Offshore Renewable Energy Liaison (NOREL)<sup>10</sup> and Historic Scotland<sup>11</sup> guidance for wave and tidal energy, which has been issued to ensure that such development is sustainable with respect to the historic environment.

410 To assist in tacking complex issues and/or to resolve areas of dispute anytime in the application process prior to determination, MS-LOT may decide to bring together a Marine Renewables Facilitators Group (MRFG)<sup>12</sup>. This is a group of experts who liaise with MS-LOT to provide advice in relation to proposed marine renewable developments. The members of the group provide feedback at various stages of the process as and when required.

## Sectoral Policy 4: Renewable energy generation

All proposals for offshore wind and marine renewable energy development are subject to licensing and consenting processes.

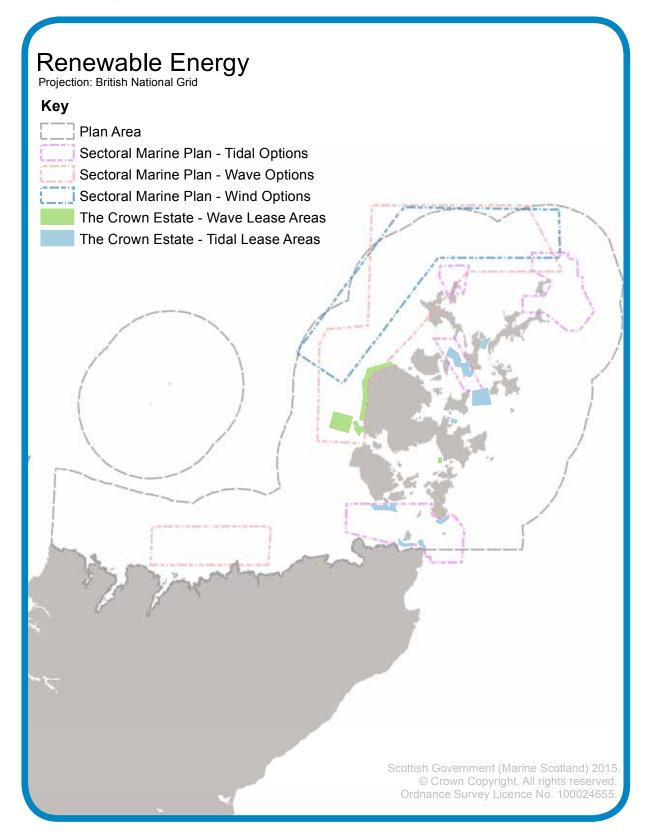
The Plan will support proposals when:

- proposals for commercial scale developments are sited in the Plan Option areas identified through the Sectoral Marine Plan process. These are considered the preferred location for the sustainable development of offshore wind and marine renewables
- the potential for co-existence in, and multiple use of, Plan Option areas and Agreement for Lease areas by other marine users has been discussed with stakeholders and given due consideration
- due regard has been paid to relevant factors in Regional Locational Guidance
- connections to shore and National Grid connections have been considered against the appropriate policies in the relevant Local Development Plan(s)
- early and effective communication and consultation with all affected stakeholders has been established to avoid or minimise adverse impacts
- any adverse impacts are satisfactorily mitigated

#### **Justification**

411 The PFOW area has some of the best marine renewable energy resources in the UK and could help support Scotland's ambitious energy targets. This potential has been recognised by the Agreement for Lease areas and the seven Plan Options located in this area. The industry is at an early stage of development but an increase in growth of this sector may result in a big change in the use of the marine environment in this area. This potential growth may impact on other marine users and marine planning such as the Sectoral Marine Plans and this Marine Spatial Plan aims to guide development to areas of least constraint. Early consultation with other marine users and the consideration of shared use will help mitigate adverse impacts.

## **Supporting spatial information**



Map 17: Leased Crown Estate sites for marine renewable activities and draft Plan Options for renewable developments as suggested in Marine Scotland's Sectoral Marine Plan.

## **Future considerations**

- 412 This is a growing industry that is in the early stages of development so understanding of, and data regarding, what the effects and pressures of this industry will be on other marine users has some gaps. As data continues to be collected there will be a better understanding of these effects and pressures.
- 413 There is a need for ongoing monitoring and research with regard to the impact of this industry. The results of this will provide the data required to assess any impact and inform how future development will take place.
- 414 Once the Plan Options within the Sectoral Marine Plans have been finalised, there will need to be consideration and assessment of impacts that development of these areas may have on Marine Protected Areas and draft Special Protection Areas.
- 415 Ongoing improvements to the Regional Locational Guidance will also help inform siting of developments in areas where there is the least constraint.

#### **Further information**

- <sup>1</sup> Crown Estate report on UK Wave and Tidal Key Resource Areas https://pfowmsp.sgworksite.org.uk/Shared Documents/Sources of Info - Documents/ CE - UK Wave and Tidal Key Resource Areas Project.pdf
- <sup>2</sup> EMEC website

www.emec.org.uk

3 Marine Energy Road Map http://www.gov.scot/Resource/Doc/281865/0085187.pdf

- <sup>4</sup> Scotland's Offshore Wind Route Map http://www.gov.scot/Resource/0041/00413483.pdf
- <sup>5</sup> UK Marine Policy Statement https://www.gov.uk/government/publications/uk-marine-policy-statement
- <sup>6</sup> Electricity Generation Policy Statement 2013 http://www.gov.scot/Resource/0042/00427293.pdf
- <sup>7</sup> National Planning Framework 3 http://www.gov.scot/Publications/2014/06/3539
- 8 Marine Energy Park website http://www.hi-energy.org.uk/hi-marine-energy-park.htm
- 9 FLOWW Offshore Renewables and Fisheries Liaison Guidance http://www.thecrownestate.co.uk/media/5693/floww-best-practice-guidance-foroffshore-renewables-developments-recommendations-for-fisheries-liaison.pdf
- <sup>10</sup> The Nautical and Offshore Renewable Energy Liaison NOREL http://www.thecrownestate.co.uk/energy-and-infrastructure/offshore-wind-energy/ working-with-us/norel/

## <sup>11</sup> Historic Scotland Guidance

http://www.historic-gov.scot/wave-tidal-energy-guidance-nov-13.pdf

## <sup>12</sup> Marine Renewables Facilitators Group

http://www.gov.scot/Topics/marine/science/MSInteractive/MSVirtualTeam

## SECTORAL POLICY 5: RECREATION, SPORT, LEISURE AND **TOURISM**

## **Background and context**

- 416 The marine and coastal area in the PFOW area supports a wide range of activities associated with recreation, sport, leisure and tourism that make a significant contribution to the local economy and quality of life. The area is renowned for a wide variety of activities that can take place in or around the marine environment, e.g. surfing at Thurso, diving the Scapa Flow wrecks and the growing cruise ship trade.
- 417 For the purposes of this policy the term 'recreation, sport, leisure and tourism' encompasses activities that make use of the marine environment in some way. They include, for example, recreational boating, competitive sport, paddlesports, surfing, diving, fishing, swimming, walking coastal paths, birdwatching, painting, eating seafood and attending marine-themed festivals and events.
- 418 It is acknowledged that the qualities considered important from a tourism perspective and those important from a sport and recreation perspective may differ. However, in some cases it is not possible to differentiate, e.g. someone visiting Orkney (as a tourist) to dive the Scapa Flow wrecks (as a sport).
- 419 Many of the activities are based on the wildlife, the scenery or enjoying waterbased or waterside activities either near, on, in or under the sea. These activities therefore rely on having a marine environment that is biodiverse, clean and safe. For the local economy and jobs to continue to be supported by this industry, the marine environment and the pressures on it need to be managed to allow these activities to continue.

## Key legislation and policy guidance

- 420 The National Planning Framework 3 notes the importance of our coastal areas as an outstanding natural resource and that national and regional marine plans will provide policies to achieve sustainable development, protection and, where appropriate, enhancement of the marine area.
- Scottish Planning Policy supports an integrated approach to coastal planning and the importance of the coastline as a resource both for development and for its particular environmental quality.
- 422 There is a national tourism strategy developed by the Scottish Tourism Alliance – Tourism Scotland 20201 – and both Visit Scotland's National Tourism Development Framework<sup>2</sup> and the developing Marine Tourism Strategy<sup>3</sup> (currently out to consultation) are aligned with this strategy.
- 423 The Marine Tourism Strategy is currently being developed by a working group of industry leaders and user groups together with public agencies and enterprise bodies to focus on the sustainable growth of Scotland's marine leisure sector. It is anticipated that the strategy will be published in 2015.

Within the PFOW area there is a Highland Tourism Partnership that has produced a Highland Tourism Action Plan that outlines the priorities for delivering the Tourism 2020 strategy in the Highland area. The North Highland Initiative Tourism is an organisation committed to working with its members, the wider tourism industry and key public sector stakeholders to grow the value of tourism in the North Highland region through destination development and targeted marketing. Orkney Islands Council work with Visit Scotland and the Orkney Tourism Group to promote and develop the tourism industry.

## Information Box 23 Scapa Flow – Diving

Scapa Flow ranks as one of the world's top diving destinations. The wrecks of battleships, and the history behind them, make Scapa Flow a world-renowned location for diving. The marine life living in and around the wrecks adds to the attraction of diving in the area. Seventy-four German ships were sunk in 1919 to prevent them being divided up amongst the allies. Many were recovered for salvage but those remaining submerged have helped make Scapa Flow into one of the most popular dive sites in Europe.

## **Thurso - Surfing**

The Scottish Surfing Federation note that the North Coast of Scotland has been instrumental to the development of the sport both within Scotland and the UK as a whole. Surfers first started visiting the North Coast of Scotland over 40 years ago and in 1973 the first Scottish Surfing Championships were held at Bettyhill near Thurso. Since then, there has been numerous surf competitions focused in the Thurso area at local, national and international level. There has also been a general increase in the number of surfers using the area for their sport.

#### **Current status**

- The area has many local businesses and clubs that either make a living from supporting tourism in the marine environment or use it for recreation and leisure. These are well established and contribute to the local economy and the well-being of locals and visitors alike.
- 426 As well as being an important area for tourism, the marine and coastal area is enjoyed and valued for recreation, sport and leisure by local people.
- 427 There are some region specific data in relation to use of the marine environment for recreation, leisure and tourism, e.g. information and spatial data on recreational vessels in the Shipping Study<sup>4</sup> carried out by Marine Scotland and maps from sea kayaking and canoeing guides. Information on Sailing Tourism in Scotland<sup>5</sup> was collected by Scottish Enterprise in 2010 and represents the most comprehensive and up-to-date published information for this sector.

- 428 However, there are limited data on how many visitors to, or local people living in, Orkney, Caithness and Sutherland would use, or enjoy, the marine and coastal environment for recreation, sport, leisure and tourism. This is an acknowledged data gap for Scotland as a whole and is being addressed by a Marine Tourism and Recreation study funded by Marine Scotland, the Contract Research Fund, the Crown Estate and the Scottish Coastal Forum being undertaken in 2014-2016. This study will include a case study of the PFOW.
- 429 The project will provide the baseline information on tourism and recreation activities in the marine environment plus spatial, temporal, economic and, where possible, social data about this sector.

## **Pressures**

- 430 The majority of use of the marine environment for recreation, sport, leisure and tourism takes place in the inshore area, i.e. within 12 nautical miles. Some activities, such as yacht cruising, are wide ranging while others, such as wreck diving, are focused on key areas. Activities often vary seasonally, e.g. wildlife watching is tied in with the natural cycles of breeding and migration. The freedom of use of the marine environment is one of its main attractions for recreation, sport and leisure pursuits and any restriction on this is likely to have an adverse effect on participation in them.
- 431 There is the potential for interactions, potentially positive, negative and neutral, with existing and future marine users. There is support for co-existence of activities where possible to ensure sustainable growth of the marine recreation and tourism sector, including the need to co-ordinate between onshore and offshore planning processes.
- 432 Early consultation regarding, and careful planning of, any development in the marine environment could ensure that pragmatic and safe shared use is established with any short or long term impacts minimised or mitigated.
- 433 In some cases there is a need for a strategic approach to the development of land-based facilities to support existing and future recreational, sporting and leisure use of the marine environment. These might include slipways, car parks and toilets. However, these will generally be small scale in keeping with their surroundings. Opportunities to share or improve infrastructure or facilities should be discussed as part of any consultation in relation to proposed marine developments.

## Sectoral Policy 5: Recreation, sport, leisure and tourism

The Plan will support the sustainable development of marine recreation, sport, leisure and tourism.

The Plan will support proposals for development of this sector where:

- they do not adversely affect the natural environment which is the resource that recreation, sport, leisure and tourism rely upon
- codes of best practice and guidance such as those for biosecurity planning, non-native species and Marine Wildlife Watching are complied with

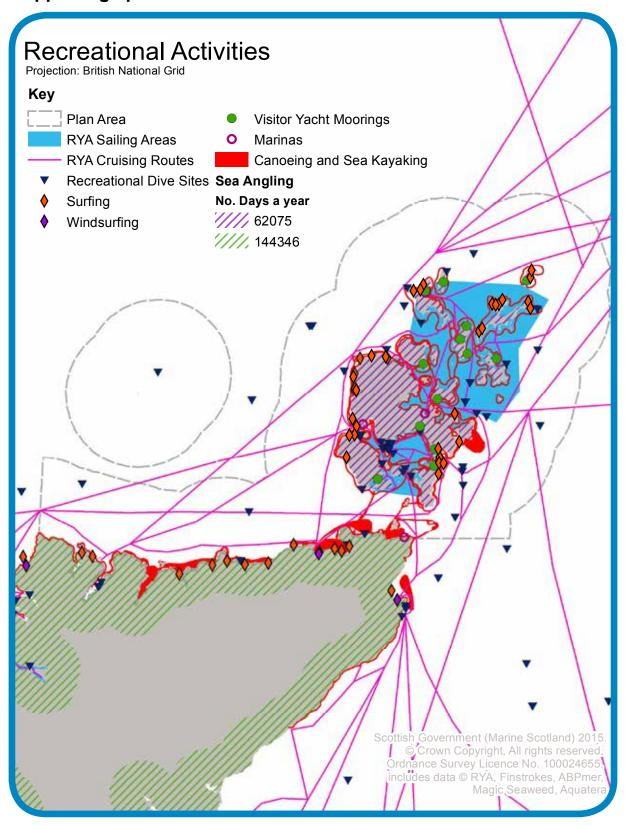
The Plan will support proposals for the development of other sectors where:

- during planning and construction they minimise or mitigate any disruption and/or disturbance to recreation, sport, leisure and tourism activities, including the natural environment as a resource that these activities rely upon
- the impact the development has on access, navigational routes and navigational safety in relation to recreation, sport, leisure and tourism activities has been minimised or mitigated
- consultation and engagement with relevant users of the marine environment has been undertaken to ensure the measures used to minimise or mitigate disruption or disturbance are appropriate
- consideration has been given to the facility requirements of marine recreation, sport, leisure and tourism users and the potential for co-operation and sharing infrastructure and/or facilities taken into account

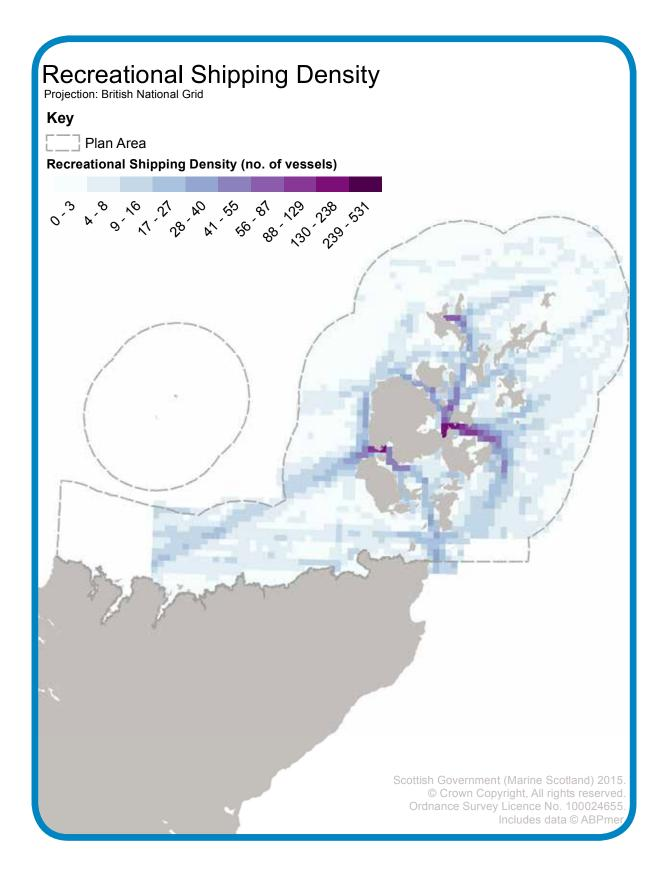
## **Justification**

434 Marine recreation, sport, leisure and tourism activities are important to this region both in terms of supporting the local economy and enhancing the local communities' quality of life and well-being. The freedom of use of the marine environment is one of the main attractions of such activities and any restriction is likely to have an impact. Early consultation and careful planning will help minimise or mitigate these impacts and could provide opportunities for co-operation to the mutual benefit of users of the marine environment.

## **Supporting spatial information**



Map 18: Recreational activities in the Pentland Firth and Orkney Waters area including key surfing and windsurfing beaches, Royal Yachting Association cruising routes and sailing areas, recreational dive sites, sea kayaking and canoeing areas and the number of days spent sea angling in each region (Orkney and Highland regions) as reported in the Scottish Government Sea Angling Report.



Map 19: Density of recreational shipping in the Pentland Firth and Orkney Waters area. These data were produced for the Marine Scotland Pentland Firth and Orkney Waters Shipping Study and was collected using Automatic Identification System (AIS) data. These data cover the summer months of 2011 and 2012.

#### **Future considerations**

435 The ongoing Marine Tourism and Recreation study will have a case study for the Pentland Firth and Orkney Waters region and will provide data to improve knowledge of which marine-based tourism and recreation activities take place in the region. These data will also provide information on how such activities contribute to the local economy.

436 Spatial data collected via this study will be added to National Marine Planning Interactive.

#### **Further information**

#### <sup>1</sup> Tourism Scotland 2020

http://scottishtourismalliance.co.uk/wp-content/uploads/2013/03/Scottish-Tourism-Strategy-TourismScotland2020.pdf

## <sup>2</sup> National Tourism Development Framework

http://www.visitscotland.org/pdf/Tourism Development Framework - FINAL.pdf

## <sup>3</sup> Marine Tourism Strategy

http://scottishtourismalliance.co.uk/launch-consultation-scotlands-marine-tourismstrategy/

## <sup>4</sup> Marine Scotland Shipping Study

http://www.gov.scot/Publications/2012/12/1868/downloads

## <sup>5</sup> Sailing Tourism in Scotland

http://www.evaluationsonline.org.uk/evaluations/Browse.do?ui=browse&action=show &id=369&taxonomy=TOU

## **National Planning Framework 3**

http://www.gov.scot/Publications/2014/06/3539

## Scottish Planning Policy

http://www.gov.scot/Publications/2014/06/5823

#### **Highland Tourism Partnership**

http://www.highland.gov.uk/info/1457/tourism and visitor attractions/148/tourism/3

#### **North Highland Initiative**

http://north-highlands.co.uk/north-highland-tourism/

#### **Orkney Tourism Group**

http://www.highland.gov.uk/info/1457/tourism and visitor attractions/148/tourism/3

#### Visit Scotland visitor survey data

http://www.visitscotland.org/research and statistics/visitor research/all markets.aspx

#### sportscotland and Scottish governing bodies of sport

http://www.sportscotland.org.uk/ and

http://www.sportscotland.org.uk/contacts/sgbs/?p=3

## SECTORAL POLICY 6: MARINE TRANSPORT

## **Background and context**

437 Virtually all marine activities rely on some form of marine transport. It forms the backbone of both existing and evolving marine commercial and leisure sectors. The trans-boundary nature of maritime activities also requires co-operation across local, regional, country and international boundaries. As an island community, Orkney is particularly reliant on life-line ferries and cargo ships for inter-island and mainland transport links and provision of most goods.

# Information Box 24 Examples of marine transport activity in the PFOW

- Ferries
- · Cargo ships
- · Cruise liners
- Tugs
- Tankers
- Offshore vessels for energy industries

- Fishing/Aquaculture
- Yachts
- Powerboats
- · Wildlife cruises
- · Dive charters
- Kayakers

438 As competition for marine space grows, potential impacts on shipping and maritime safety have to be reconciled. Safety is the paramount consideration in all aspects of marine traffic.

## Key legislation and policy guidance

The marine safety regime is underpinned by international safety, security and pollution control regulations and codes issued by the International Maritime Organisation. A series of measures have been introduced to support safety at sea and protection of the marine environment including conventions, recommendations and other instruments which are implemented in UK waters by the Maritime and Coastguard Agency. These include:

- The International Convention for the Safety of Life at Sea 1974 (SOLAS)
- International Convention for the Prevention of Pollution from Ships, 1973, as modified by the Protocol of 1978 relating thereto and by the Protocol of 1997(MARPOL)

- The Convention on the International Regulations for Preventing Collisions at Sea 1972 (COLREG)1
- The International Convention on Standards of Training, Certification and Watchkeeping for Seafarers 1978 (STCW)<sup>2</sup>
- The Merchant Shipping (International Safety Management (ISM) Code) Regulations 1998<sup>3</sup>
- United Nations Convention on the Law of the Sea III, known as UNCLOS III, was adopted in 1982. Its purpose is to establish a comprehensive set of rules governing the oceans4

## **Information Box 25 UNCLOS**

The 1982 United Nations Convention on the Law of the Sea (UNCLOS) came into force in 1994. It is an international treaty that provides a regulatory framework for the use of the world's seas and oceans, inter alia, to ensure the conservation and equitable usage of resources and the marine environment and to ensure the protection and preservation of the living resources of the sea. UNCLOS also addresses such other matters as sovereignty, rights of usage in maritime zones, artificial installations and structures and navigational rights.

#### Current status

440 The Marine Scotland Shipping Study for Pentland Firth and Orkney Waters 2012<sup>5</sup> provides a detailed picture of some aspects of shipping activity in the PFOW area. The study considered commercial shipping and recreational vessel activity including yachts (cruising and racing), power boats, motor cruisers, recreational and sports fishing (e.g. sea angling), wildlife cruises and recreational diving. Commercial fishing (under licence) was excluded from the work as this is covered by the commercial fishing policy (see Sectoral Policy 1: Commercial Fisheries). Military and naval vessel activity was also excluded.

441 Detailed data on the key routes and activities within this study, along with the range of other topics covered in this Plan, make a contribution to safeguarding marine safety by highlighting the complex issues to be considered. For example, anchorages used by recreational vessels and the main routes used by fish farm vessels are plotted, which could help inform recreational decision-making.

The busiest commercial shipping routes are the Outer Sound, the approaches to the main harbours and the ferry routes. For recreational vessels, the main summer seasonal activity focused around the Orkney mainland and the links between Caithness and the eastern approaches to Orkney. However, it is recognised all vessels have the rights of innocent passage and freedom of navigation: a particular consideration in inclement weather where shelter from storms is vital. As some renewable energy developments are proceeding to deployment, marine traffic will increase, followed by ongoing operations and maintenance activities.

## **Pressures**

443 As development of marine wave and tidal devices accelerates, along with a growing aquaculture industry, there will be a corresponding increase in marine traffic. This has the potential for a number of cumulative impacts including increased risks of collision and pollution or the introduction of invasive non-native species and may add additional pressure to recreational marine users. Pinch-points around the Pentland Firth area, for example, could lead to congestion or displacement issues.

## **Sectoral Policy 6: Marine transport**

Development proposals should consider potential impacts on existing or planned shipping routes, navigational safety and access to ports and harbours.

Development proposals which would have an adverse impact on efficient and safe movement of shipping between ports, harbours and other recognised anchorages should be refused.

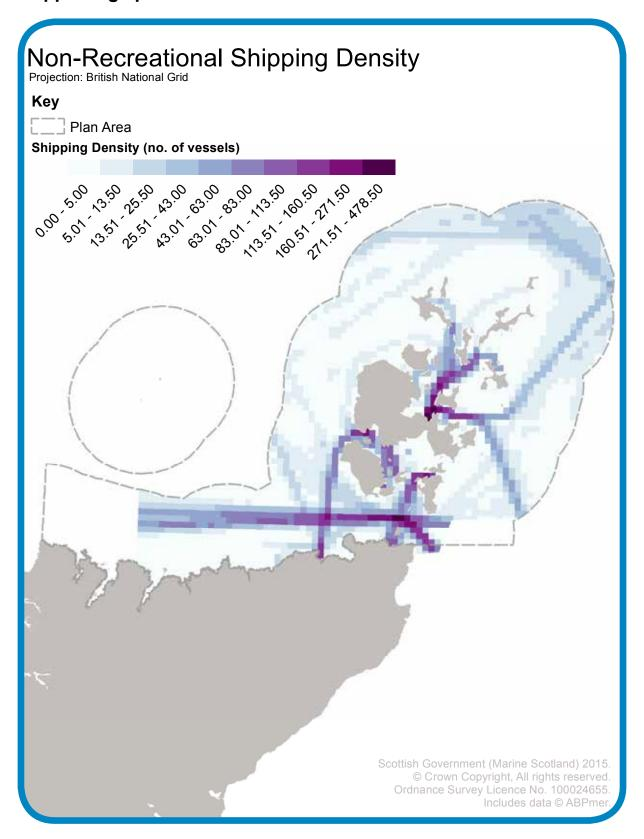
Development should not proceed where key shipping routes would be unduly compromised.

Existing ferry routes should be safeguarded taking account of ferry movements in all weather conditions.

## **Justification**

444 Maritime safety is the paramount consideration for any marine activity therefore must be safeguarded.

## **Supporting spatial information**



Map 20: Non-recreational shipping density in the Pentland Firth and Orkney Waters Area. These data were produced for the Marine Scotland Pentland Firth and Orkney Waters Shipping Study and was collected using Automatic Identification System (AIS) data. These data cover the summer months of 2012.

#### **Future considerations**

445 As the rate and volume of maritime activity increases, safety will remain the paramount consideration. If changes to patterns of Arctic sea ice open up new shipping routes, this could lead to a significant increase in commercial traffic around the PFOW area. This could also lead to the increase of risk from invasive non-native species.

#### **Further information**

<sup>1</sup> The Convention on the International Regulation for Preventing Collisions at Sea 1972 (COLREG)

http://www.imo.org/About/Conventions/ListOfConventions/Pages/COLREG.aspx

<sup>2</sup> The International Convention on Standards of Training, Certification and Watchkeeping for Seafarers 1978 (STCW)

http://www.imo.org/OurWork/HumanElement/TrainingCertification/Pages/STCW-Convention.aspx

<sup>3</sup> The Merchant Shipping (International Safety Management (ISM) Code **Regulations 1998** 

http://www.legislation.gov.uk/uksi/2014/1512/pdfs/uksi 20141512 en.pdf?regulation-8-1

- <sup>4</sup> United Nations Convention on the Law of the Sea (UNCLOS) http://www.un.org/depts/los/convention agreements/texts/unclos/unclos e.pdf
- <sup>5</sup> Shipping Study of the Pentland Firth and Orkney Waters http://www.gov.scot/Publications/2012/12/1868/downloads

#### Strategic Area Navigation Appraisal Project SANAP

http://www.thecrownestate.co.uk/energy-and-infrastructure/wave-and-tidal/waveand-tidal-current/pentland-firth-and-orkney-waters/enabling-actions/projects-andpublications/

## **SECTORAL POLICY 7: PORTS AND HARBOURS**

## Background and context

446 Ports, harbours, piers and slipways provide essential infrastructure to support the transportation, employment and recreational needs of local communities and the wider economy. Ferry, freight, commercial fisheries, tourism, aquaculture and marine renewable energy businesses rely on ports and harbours and the growth of these sectors is dependent on the availability of appropriate harbour facilities. Successfully operating ports also need to be serviced by available maintenance dredging and onshore support facilities and have land available for the growth of port-related business, industry and services.

## Key legislation and policy guidance

- 447 As ports and harbours straddle the intertidal zone, they also straddle terrestrial planning and marine licensing legislation, marine licences under the Marine (Scotland) Act 2010 are required for most construction activity below mean high water spring level. Close co-operation between the various decision-making bodies will help ensure that an integrated approach is taken (see General Policy 7: Integrating coastal and marine development), as required by both the terrestrial and marine planning legislation and guidance.
- 448 The Orkney County Council Act 1974 empowers Orkney Islands Council as the Harbour Authority to exercise powers within the harbour area. The harbour area includes Scapa Flow and its approaches, Wide Firth, Shapinsay Sound, Stromness, Kirkwall and the Flotta Oil Terminal. Each of the Isles ferry terminals is a Harbour Area in its own right by virtue of additional Acts after the 1974 Act, which extended the harbour areas.
- 449 In Highland, the main north coast ports and harbours are Scrabster and Gills Bay. Scrabster is run by a harbour trust whilst Gills Harbour (which incorporates Gills Bay) is managed by a community-owned company.
- 450 Ongoing maintenance and capital dredging activity required for ports and harbours and the related disposal of spoil at approved sites dump sites for spoil require a marine licence.

#### **Current status**

451 Orkney Islands Council aims to ensure that Orkney's piers and harbours are operated safely and maximise economic benefits for Orkney. There are 29 piers, harbours and slipways in Orkney that support a range of activities from large commercial industries to connecting remote small island communities. The main commercial ports are at Hatston, Kirkwall, Stromness and Lyness. These ports support a variety of sectors including commercial fisheries, freight and cargo, oil and gas, renewable energy, cruising liners, aquaculture and ferry transportation.

- 452 Orkney Islands Council and its partners have made significant investments in port infrastructure to support the development of growth industries. Along with the European Regional Development Fund, it has made an £8 million investment to extend the Hatston pier to support the marine renewables sector, which was completed in March 2013. Lyness Harbour and the adjoining development area is strategically placed to also provide operation and maintenance support to the renewable energy sector. Phase 1 of the £3.2 million Lyness Harbour upgrade is complete and is currently being used by various marine energy developers. Copland's Dock is a new £9.5 million pier and access road development in Stromness supported by Orkney Islands Council, European Regional Development Fund and the Scottish Government. The pier was completed in December 2013, again supporting the marine renewable energy sector, along with inshore fisheries and aquaculture.
- 453 There are 17 harbours along the north Caithness Coast including Scrabster, the main harbour. Scrabster Harbour has been successful in maintaining a diverse income which includes fishing, timber, passenger transport, oil and gas, recreation and renewables. Phase 1 of its proposed expansion has been completed; this comprises new quays, laydown areas, tanker berths and a deep-water approach channel. This will be followed by Phase 2 which includes development of the 32-acre Enterprise Area at Scrabster Mains Farm, which will facilitate the growth of the harbour. Gills Harbour is also a strategically important harbour due to its close proximity to many of the sites which have been leased by the Crown Estate for marine renewables development and the ferry service connection to Orkney.
- 454 Detailed information on the land use policy and land allocations adjoining ports and harbours can be found in the relevant local authority Local Development Plans, master-plans and development briefs. These highlight projects that integrate terrestrial and marine planning.

#### **Pressures**

- 455 As the marine renewables industry evolves, there may be competition for laydown/operational space. Heavy traffic in the proximity of the main ports and harbours generated by these growing offshore marine energy industries may also lead to local congestion at both at the harbours and connecting road network. As more projects come on-stream, there may also be a heavy demand for both skilled labour and boats to service the port and harbour operations.
- 456 Changing coastal processes and climate change could alter patterns of sediment deposition, leading to an increased requirement for the dredging of ports and harbours. This, in turn, could add pressure to related dredge spoil sites.

## **Sectoral Policy 7: Ports and harbours**

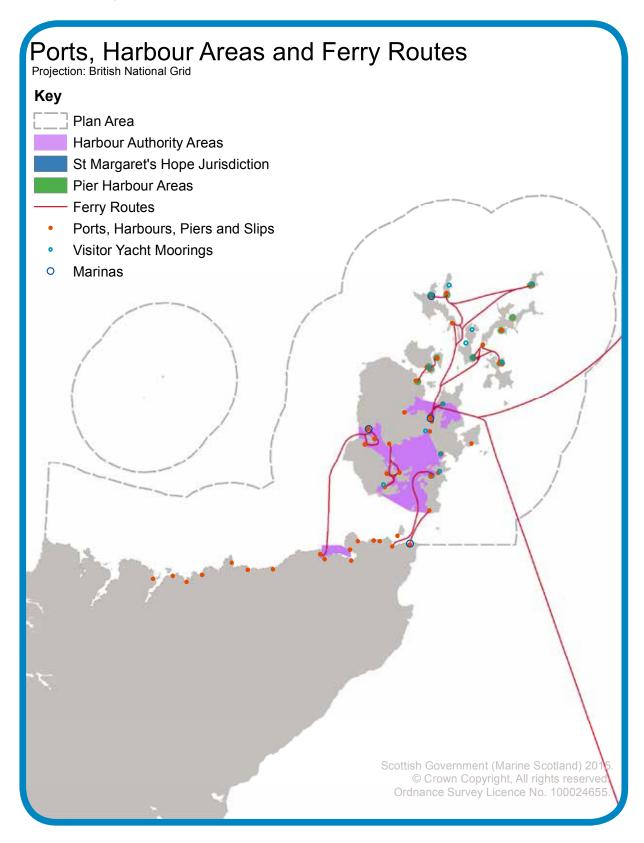
The sustainable growth of the ports and harbours within the PFOW area, particularly within existing facilities, will be supported by the Plan where:

- · access to ports and harbours is not restricted
- safety considerations are primary
- navigational routes are not compromised

#### **Justification**

457 Most maritime activities rely on ports and harbour for the interface between sea and land. As such they are a vital link for the safe onward travel of both people and goods.

## **Supporting spatial information**



Map 21: Ports, harbours and ferry routes in the Pentland Firth and Orkney Waters area.

#### **Future considerations**

458 As maritime industries expand, they have the potential to impact on the operation of ports and harbours, e.g. through the creating of choke points and obstructing shipping routes. Fine grain spatial planning of strategically important ports and harbours, and appropriate supporting policies, could be developed for potentially congested multi-use marine areas to operate effectively. It could be an aspiration for future regional marine plans to support commercial scale deployment of marine renewable energy projects, integrating compatibility with other port and harbour users.

459 Climate change has the potential to increasingly affect ports and harbours with increased storm surges. The winter storm surge of December 2012 demonstrated what significant environmental, social and economic impacts they can have on Highland and Orkney Harbours.

#### **Further information**

#### **Orkney Islands Council Local Development Plan**

http://www.orkney.gov.uk/Service-Directory/D/Development-Planning.htm

#### **Highland Council Local Development Plan**

http://www.highland.gov.uk/info/178/local and statutory development plans

#### **Orkney Islands Council Harbours**

http://www.orkneyharbours.com/

#### **Orkney Ports Handbook**

http://www.orkneyharbours.com/pdfs/PortsHandbook-2013-v5.pdf

#### A new vision for Thurso

http://www.highland.gov.uk/download/downloads/id/2542/report of the wick and thurso charrettes 3 thurso low resolution&rct=j&frm=1&g=&esrc=s&sa=U&ei =a32 VNL0B8-v7AbB7YCYCQ&ved=0CBQQFjAA&usg=AFQjCNGgKkUukzFbbbrzp rg-MhtKSTzB\_g

#### **Scrabster Harbour**

http://www.scrabster.co.uk/

# SECTORAL POLICY 8: PIPELINES, ELECTRICITY AND TELECOMMUNICATIONS INFRASTRUCTURE

#### **Background and context**

- The infrastructure associated with the supply or management of oil and gas, potable and waste water, electricity and telecommunications is vital to maintain these services. The drive for improved communication, connectivity and improved service has increased use of the marine area. Growth of the marine and offshore energy sector will increase demand for upgrades to existing infrastructure and for new connections. There will be a continued need to maintain and protect infrastructure associated with potable and waste water and, where necessary, improve the infrastructure. The costs of operating, maintaining and developing the electricity distribution network in the PFOW area are passed on to electricity customers served by the North of Scotland area so need to be economically justified.
- In the PFOW area, Scottish and Southern Energy Power Distribution (SSEPD) has been undertaking work in relation to the 'Orkney Caithness' 132kV¹ reinforcement connection since the Crown Estate Leasing Round in 2010. The existing cable between Orkney and Caithness is at full capacity and SSEPD are looking at options to develop a new connection to allow marine renewable developers to connect to the transmission network on Caithness. This will provide grid access for marine renewable projects and, potentially, onshore wind projects across the whole of Orkney. SSEPD has undertaken ongoing planning and consultation² in Orkney regarding grid capacity and land fall for cables. There may also be a need to upgrade or provide additional new cables to allow the connection of new onshore renewable developments on the islands within Orkney.
- One of the Scottish Government's Digital Strategy³ projects will see rural and island communities in the Highlands and Islands benefit from the roll out of high speed broadband. This investment in broadband infrastructure is intended to bring economic and social benefits to many isolated communities and encourage growth in related jobs. Highlands and Islands Enterprise entered into a contract with BT in March 2013 to deliver access to fibre broadband to around 84% of homes and businesses in Highlands and Islands by the end of 2016. The project involves installing 800km of new fibre infrastructure and the installation of the approximately 385km of subsea cabling is now completed.
- Infrastructure associated with the oil and gas industry such as pipelines are required to be protected by exclusion zones (see opposite for more details). Infrastructure associated with water supply and treatment such as freshwater pipelines between islands, and final effluent discharge pipelines and combined sewer and emergency overflows, also need to be safeguarded.

#### Key legislation and policy guidance

- 464 The Submarine Telegraph Act 18854 applies to cables in UK waters and was most recently updated by the Merchant Shipping Act 1995<sup>5</sup>. This Act aims to protect cables by, amongst other things, making it an offence to damage a cable and restricting vessels and fishing activities within certain distances of cables. The United Nations Convention on the Law of the Sea (UNCLOS) 19826 enhanced the international regulation to include all submarine cables. The International Regulations for Preventing Collisions at Sea 1972 (COLREGS)7 also provides for vessels engaged in cable operations or fishing to have the ability to work as required within a traffic separation scheme.
- 465 There are recommendations in place for safety zones around some marine structures, e.g. the oil and gas industry has a requirement for safety zones of 500m around subsea installations established by Offshore Installations (Safety Zones) Orders under Section 22 of the Petroleum Act 1987. Oil and Gas UK8 and the Health and Safety Executive<sup>9</sup> provide guidance on this issue.
- 466 Developers who apply for a licence to undertake work that will be within one nautical mile of the known location of a submarine cable will need to determine whether there is likely to be a conflict between the proposed development and the submarine cable and, if so, work together with the asset owner to mitigate this conflict. Developers will need to ensure they have crossing and proximity agreements from existing tenants in close proximity to their work and work restriction zones before obtaining the necessary lease or licence from the Crown Estate<sup>10</sup>.
- Subsea Cables UK is a forum of national and international companies which own, operate or service submarine cables in the UK and surrounding waters and has the principal goal of promoting marine safety and safeguarding of submarine cables from man-made and natural hazards. Subsea Cables UK provides guidance<sup>11</sup> on a range of issues regarding cables and their potential interaction with other industries.
- 468 The Crown Estate has published a proximity study<sup>12</sup> dealing with submarine cables and offshore renewable energy installations and provides recommendations to reduce conflict between the submarine cable and renewable industries where the activities or future maintenance requirements for one may pose a risk for the other.
- The Kingfisher Information Service Offshore Renewable and Cable Awareness (KIS-ORCA) project provides charts with the location of power and telecommunication cables. The legislation, such as that noted above, and also detailed in the Mariners Handbook (2009, 9th Edition, UKHO NP100 Page 2014) outlines the core legal principles and responsibilities in relation to cables and telecommunications infrastructure while KIS-ORCA details best practice for fishermen and their responsibility when it comes to avoiding fouling and/or damaging snagged cables. The Mariners Handbook (2009) specifically highlights that fishing should not be undertaken over subsea cables and this awareness reinforcement is important in reducing risks for both mariners and the cables.

#### **Current status**

- 470 Intergovernmental work began in 2012 to progress Scottish island renewables deployment and grid connections and led to additional support for the islands being announced in December 2013. This work has resulted in a Scottish Islands Renewables Delivery Forum being established to develop a series of actions to support the delivery of island renewables, one of which is to convene a working group to pursue research funding to support Orkney grid reinforcement.
- 471 The network owner, Scottish and Southern Energy Power Distribution (SSEPD), has recently consulted on the electricity network on Orkney and options for reinforcement. SSEPD continue to liaise with the intergovernmental group regarding project development. In addition, there are ongoing discussions with onshore wind developers about potential future interests in the islands.
- 472 There are a number of technical options for Orkney grid reinforcement such as transmission reinforcement for contracted developers, distribution reinforcement for general use, nominated developers or marine research and development of a private wire.

#### **Pressures**

- 473 The most common proven cause of damage to submarine cables is ship anchors followed by risk from fishing activity. Where sediment conditions permit, cables can be buried throughout their length, however not all cables can be, or should be, buried for a variety of reasons. This protects the cable and minimises risk of interactions which can be a danger to maritime activity through snagging of the cable with fishing gear or anchors. Dredging, mooring and installing infrastructure on the seabed also has the potential to affect existing cables but can be mitigated with effective management of the marine environment and the correct use of cable awareness information and navigational charts. Reactive measures following damage to cables is potentially expensive and can cause disruption to power generation and distribution and telecommunications.
- 474 In some cases it may not be feasible to bury a cable and, where appropriate, other recognised and approved measures should be used to protect the cable on a case-by-case basis. Risk assessments should direct the choice of feasible, practicable and cost-effective alternative methods of cable protection. In some instances, it may not be desirable or practicable to bury cable for physical, economic or environmental impact reasons, and surface-laid cable may be the sensible and achievable solution.
- 475 As well as undertaking appropriate protection measures for their cables and other marine users, cable owners provide information via cable awareness projects such as KIS-ORCA, where cable information is given freely to fishermen and other seabed users in order that they can avoid potential snagging of cables.
- 476 The installation and operation of cables has the potential to have an adverse impact on the marine environment, e.g. through direct physical damage or through the presence of Electromagnetic fields (EMF), which may have an effect on some marine species. However, carefully planned routes can mitigate many of the issues during installation and further research is being carried out on the impact of EMF. Initial results suggest there are minimal effects and that burial of the cable mitigates this risk.

#### Sectoral Policy 8: Pipelines, electricity and telecommunications infrastructure

Safeguarding existing pipelines, electricity and telecommunications cables Activities that could potentially damage cables or pipelines should comply with relevant industry requirements with regard to any proposed works and safety considerations. Information sources such as KIS-ORCA can be used to ensure the location of cables are known and taken account of when carrying out such activities.

#### Electricity and telecommunications infrastructure

When laying or replacing electricity and telecommunications infrastructure the following considerations should be taken into account on a case-bycase basis:

Developers should ensure that they have engaged with other developers and decision makers at an early planning stage and taken a joined-up approach to minimise impacts on the marine historic and natural environment, the assets, infrastructures and other marine users. Appropriate and proportionate environmental consideration and risk assessments should be provided which may include cable protection measures and mitigation plans.

Any deposit, removal or dredging carried out for the purpose of executing emergency inspection or repair works to any cable is exempt<sup>13</sup> from the marine licensing regime with approval by Scottish Ministers. However, cable replacement requires a marine licence and is subject to the marine licensing process. Marine licensing guidance should be followed when considering any cable development and activity.

Cables should be suitably routed to provide sufficient requirements for installation and cable protection. New cables should implement methods to minimise impacts on the marine historic and natural environment, the assets, infrastructures and other marine users where operationally possible and in accordance with relevant industry practice.

Cables should be buried to maximise protection where there are safety or seabed stability risks and to reduce conflict with other marine users and to protect the assets and infrastructure. However, it should be noted that not all cables will, or can, be buried depending on project requirements and circumstances.

Where burial is demonstrated not to be feasible, cables may be suitably protected through recognised and approved measures (such as rock or mattress placement or cable armouring) where practicable and cost-effective and as risk assessment direct.

Sectoral Policy 8: Pipeline, electricity and telecommunications infrastructure continued

The need to reinstate the seabed, undertake post-lay surveys and monitoring and carry out remedial action where required.

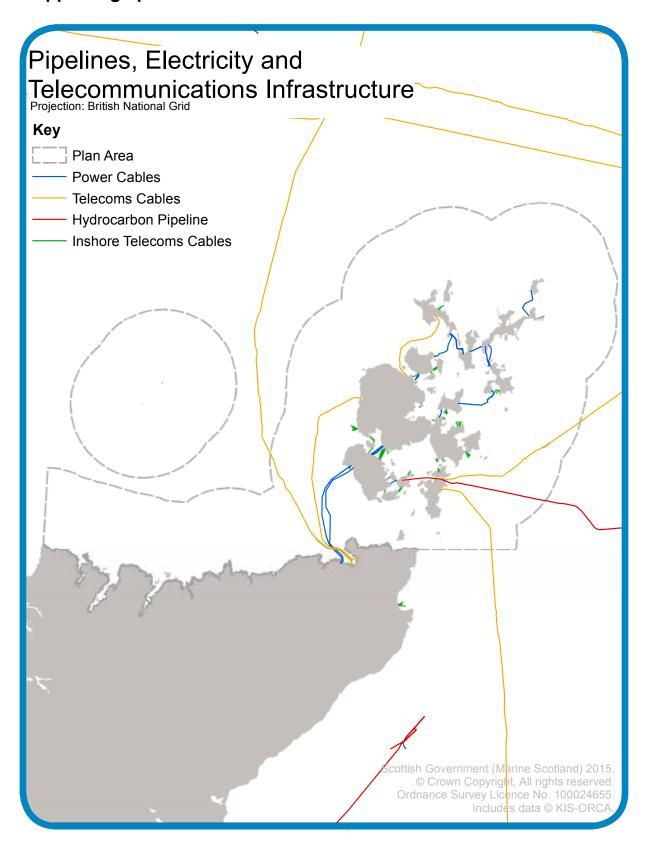
The proposed land fall of power and telecommunications equipment and cabling will be considered against the appropriate policies in the relevant Local Development Plan(s).

A risk-based approach should be applied by network owners and decisionmakers to the removal of redundant cables, with consideration given to cables being left in situ where this would minimise impacts on the marine, historic and natural environment and other marine users.

#### **Justification**

477 Pipelines, electricity and telecommunications infrastructure are important both regionally and nationally and will be vital for the foreseeable future. It is important to reduce the potential risks to the assets and other marine users and this can be achieved by sound project planning and putting in place appropriate protection measures where required and practicable. The selection of these measures will require developers to engage with relevant stakeholders at an early planning stage in order that the measures undertaken are feasible, practicable and cost-effective.

## **Supporting spatial information**



Map 22: Pipelines, electricity and telecommunications infrastructure in and around the Pentland Firth and Orkney Waters area. The map includes power cables to, and between, the Orkney Islands, telecommunication cables and hydrocarbon pipelines.

#### **Future considerations**

478 There will be ongoing discussions regarding the 'Orkney Caithness' connection and the choice of location for the substation in Orkney.

479 The Scottish Government supports the development of network infrastructure in the right places. The outputs of new research and strategies such as the Irish-Scottish Links on Energy Study will be taken into account to improve the knowledge of interactions between cables and other activities. The information from this process will help inform marine spatial planning in the PFOW area.

#### **Further information**

#### <sup>1</sup> Orkney Caithness project:

http://www.ssepd.co.uk/OrkneyCaithness/

#### <sup>1</sup> and related documents:

http://www.ssepd.co.uk/OrkneyCaithness/ProjectDocuments/.

#### <sup>2</sup> Scottish and Southern Energy – Information on Connecting Orkney consultation

http://www.ssepd.co.uk/ConnectingOrkney/

<sup>3</sup> Scotland's Digital Future: A Strategy for Scotland – Scottish Government 2011 http://www.gov.scot/Resource/Doc/343733/0114331.pdf

## <sup>4</sup> Submarine Telegraph Act 1885

http://www.legislation.gov.uk/ukpga/Vict/48-49/49/contents

#### <sup>5</sup> Merchant Shipping Act 1995

http://www.legislation.gov.uk/ukpga/1995/21/contents

#### 6 UNCLOS

http://www.un.org/depts/los/convention agreements/texts/unclos/unclos e.pdf

#### 7 COLREG

http://www.imo.org/About/Conventions/ListOfConventions/Pages/COLREG.aspx

#### 8 UK Oil and Gas - information on safety zones

http://www.oilandgasuk.co.uk/cmsfiles/modules/publications/pdfs/HS012.pdf

- 9 HSE Safety zones around oil and gas installations in waters around the UK http://www.hse.gov.uk/pubns/indg189.pdf
- <sup>10</sup> Crown Estate Heads of Terms for Submarine Telecommunications Cables http://www.thecrownestate.co.uk/media/5700/heads of terms for submarine telecoms cables.pdf

#### <sup>11</sup> Subsea Cables UK guidance

http://www.subseacablesuk.org.uk/guidelines/

#### <sup>12</sup> Crown Estate Proximity Study

http://www.thecrownestate.co.uk/media/5708/submarine-cables-and-offshorerenewable-energy-installations-proximity-study.pdf

#### <sup>13</sup> The Marine Licensing (Exempted Activities) (Scottish Inshore Region) Order 2011 (Amended 2012)

http://www.legislation.gov.uk/sdsi/2011/9780111012284/contents

## and The Marine Licensing (Exempted Activities) (Scottish Inshore Region) **Order 2011 (Amended 2012)**

http://www.legislation.gov.uk/ssi/2011/57/contents/made

#### **Local Development Plans:**

http://www.orkney.gov.uk/Service-Directory/O/Orkney-Local-Development-Plan.htm http://www.highland.gov.uk/info/178/local and statutory development plans/199/ highland-wide local development plan

#### **SECTORAL POLICY 9: MARINE AGGREGATES**

### **Background and context**

480 Marine aggregates are sand, gravel or crushed rock used in construction, principally as a component of concrete or for land reclamation and coastal defence projects. In Scotland, there is currently limited demand for marine aggregates as land supplies are more readily accessible. However, if there are significant technological and economic changes, there may be potential for the balance to change.

## Key legislation and policy guidance

481 Marine aggregate removal is regulated by Marine Scotland as part of its licensing duties, under the Marine (Scotland) Act 2010¹. A Crown Estate seabed lease is also required for the areas within which dredging will occur. The Crown Estate is reviewing its marine minerals licensing obligations. To assist with this process, it is undertaking a Habitats Regulations Assessment of the potential impacts of mineral extraction on Natura and Ramsar sites.

#### **Current status**

482 The Crown Estate Commissioners own the mineral rights to the seabed extending out to the edge of the UK continental shelf. Work undertaken by the British Geological Survey on behalf of the Crown Estate maps these mineral resources. This work shows relatively extensive areas around Orkney and in the Pentland Firth with potentially workable mineral deposits. However, these data are based on a desk study and would require verification on a case-by-case basis before any extraction could commence.

#### **Pressures**

There are no current licences for marine aggregate extraction in the PFOW area that require safeguarding.

## **Sectoral Policy 9: Marine Aggregates**

Proposals for new marine aggregate extraction sites should ensure they do not compromise existing activities.

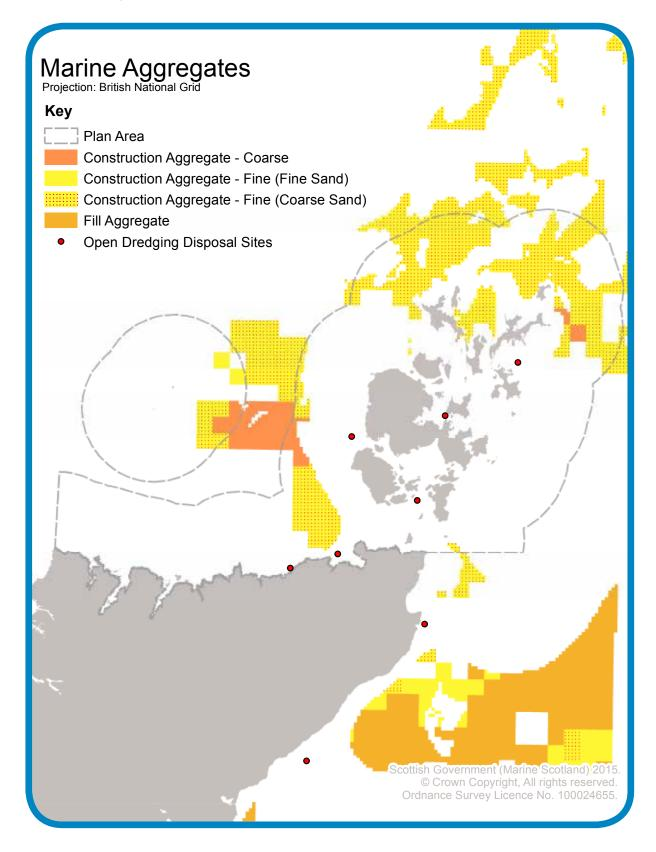
Decision makers should ensure marine environmental issues are considered and appropriately safeguarded.

Any marine development should consider any impacts on existing or potential marine aggregate resources.

## **Justification**

484 Although there is no marine aggregate activity in the region at the moment, potential for growth of future developments should be safeguarded. Any subsequent development would have to ensure that all appropriate environmental issues were considered and mitigated appropriately.

## **Supporting spatial information**



Map 23: Marine aggregate deposits in and around the Pentland Firth and Orkney Waters area. This map also includes open disposal sites for dredging activity.

#### **Future considerations**

485 Subsequent regional marine plans may have to consider measures to safeguard mineral resources. If recovery technology is improved or more competitive sources of aggregates become available, policies will have to be flexible to accommodate changing requirements and considerations.

#### **Further information**

<sup>1</sup> Marine (Scotland) Act 2010 http://www.legislation.gov.uk/asp/2010/5/contents

Mineral Resources of the Scottish Waters and the Central North Sea http://www.thecrownestate.co.uk/energy-and-infrastructure/downloads/mineralresource-assessments/

#### General guidance

http://www.bgs.ac.uk/mineralsUK/planning/legislation/home.html

#### **SECTORAL POLICY 10: DEFENCE**

#### **Background and context**

- Defence is a reserved issue but there is a benefit in identifying the implications of defence marine use for other marine users and to minimise potential impacts.
- 487 The Ministry of Defence (MOD) uses several areas in, or adjacent to, the Marine Spatial Plan area, mainly for military training purposes. Cape Wrath, in particular, is an important exercise area, firing range and a firing danger area used for major live-firing exercises often in conjunction with North Atlantic Treaty Organization (NATO) forces. A naval exercise area is located immediately west of the PFOW area. There is an exercise and firing danger area to the east of the area.
- 488 Military firing ranges are not in constant use but are used for mission specific and pre-deployment training. Other activities may be permitted in the area where these are consistent with operational requirements. Permanent installations will be at risk from live-firing damage and are therefore unlikely to be compatible.

## Key legislation and policy guidance

- The MOD can regulate or restrict the use of sea areas either temporarily or permanently under the provisions of the Military Lands Act 1892<sup>1</sup> and 1900<sup>2</sup> and the Land Powers Defence Act 1958<sup>3</sup>.
- 490 The MOD has a Secretary of State's policy statement on health, safety and environmental protection<sup>4</sup> and a strategy for Sustainable Development<sup>5</sup>. These documents outline MOD's commitment and obligations to protecting the environment including the marine environment.

#### **Current status**

- 491 The exercise areas in the PFOW are used extensively for defence training throughout the year.
- **492** Defence is a reserved matter and future defence plans cannot be assessed beyond a high level for this region. The assumption is made that such activities will remain constant.

#### **Pressures**

- 493 MOD activity can have an impact on other marine users such as fisheries, recreational boating and shipping when there are temporary restrictions on use of the area. The fishing industry and the MOD have an agreed code of conduct<sup>6</sup> which aims to resolve conflicts.
- 494 Other developments such as aquaculture, oil and gas, Carbon Capture and Storage and marine renewables may cause navigational issues for MOD activity and new infrastructure can, in some cases, lead to disruption to MOD activity, e.g. radar activity.

495 Impacts on the marine environment can include introduction of non-native species via ballast water and hull fouling, noise from sonar activity and use of live explosives, pollution, e.g. release of oil and other hazardous substances, and operational activity and port developments having an impact on habitat and species. The MOD has processes in place to manage its impacts on the marine environment to minimise adverse effects. The MOD has worked with Scottish Natural Heritage and Joint Nature Conservation Committee to develop environmental risk assessments for their various exercises. This includes use of a model which sets thresholds for different noisy activities based on the number of marine animals in the area.

The MOD is committed to the protection of the natural and historic environment and seeks to comply with relevant legislation where applicable to defence activities. However, it is recognised that defence-related activities, including extensive test and evaluation functions, may pose risks to the marine environment and the MOD may be exempt from legislative duties on the grounds of over-riding public interest in some cases. Where defence has exemptions from legislation, MOD maintains arrangements that are, as far as reasonably practicable, at least as good as those required by UK legislation.

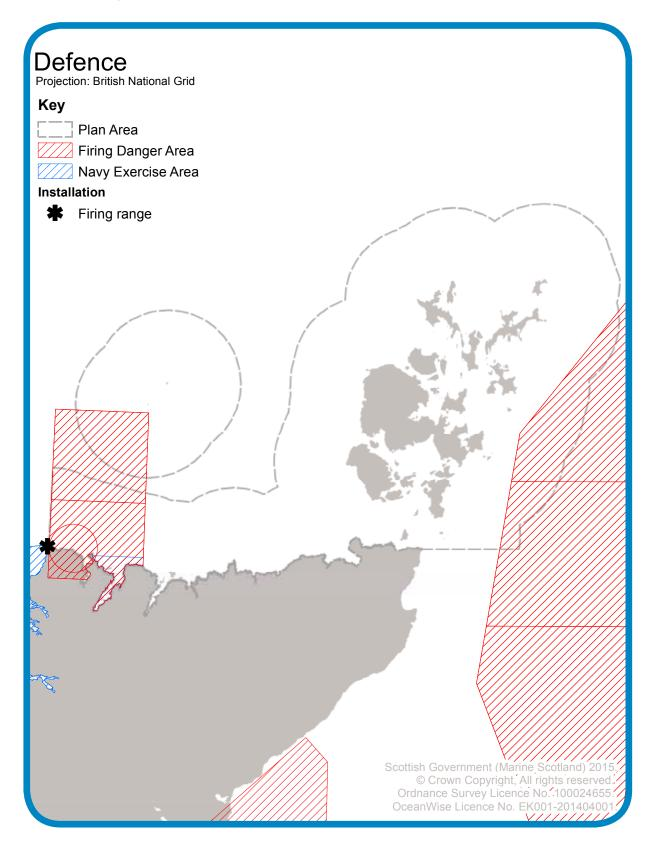
## **Sectoral Policy 10: Defence**

Development proposals in the Pentland Firth and Orkney Waters area that are in, or affect, Ministry of Defence exercise areas, firing ranges or firing danger areas must ensure that agreement for such use of the area has been agreed with the Ministry of Defence.

#### **Justification**

497 The MOD has practice exercise areas that are in, or near, the PFOW area and this means there are restrictions on what other activity can take place in these areas. As certain developments may not be compatible with MOD activities there is a requirement for early discussions with the MOD to reach agreement as to whether the development will have an effect on their activities.

## **Supporting spatial information**



Map 24: Military practice and exercise areas in the Pentland Firth and Orkney Waters area. The map also shows the firing range installation at Cape Wrath.

#### **Future considerations**

**498** The assumption is made that such activities will remain constant.

#### **Further information**

<sup>1</sup> Military Lands Act 1892

http://www.legislation.gov.uk/ukpga/Vict/55-56/43

<sup>2</sup> Military Lands Act 1900

http://www.legislation.gov.uk/ukpga/Vict/55-56/43Military Lands Act 1900

<sup>3</sup> Land Powers Defence Act 1958

http://www.legislation.gov.uk/ukpga/Eliz2/6-7/30/contents

<sup>4</sup> Secretary of State's Policy Statement on health, safety and environmental protection

https://www.gov.uk/government/uploads/system/uploads/attachment\_data/ file/353935/201408 SofS Policy Statement Fallon.pdf

<sup>5</sup> MOD Sustainable Development strategy

https://www.gov.uk/government/uploads/system/uploads/attachment\_data/file/27615/ 20110527SDStrategyPUBLISHED.pdf

<sup>6</sup> Code of Conduct between MOD and fishing industry

http://webarchive.nationalarchives.gov.uk/20081120170436/http:/royalnavy.mod.uk/ upload/pdf/%5B(1423)-08-07-2002%5DUK FV Code for www.pdf

## **Glossary**

Activities: Defined as a current or future use that is covered by a public right of use (e.g. navigation, rights of access) and/or does not require a specific statutory consent from a competent authority to utilise a defined area. The term 'activities' also includes any other legitimate use that is not specifically addressed by a public right, e.g. recreational activities such as surfing, open water swimming etc.

Amenity Value: The pleasant or satisfactory aspects of a location which contribute to its character and the overall enjoyment of residents or visitors.

Appropriate Assessment: The assessment that is required by Habitats Regulations (Conservation (Natural Habitats, &c.) Regulations 1994) to determine the potential effect of a project or plan on a Special Protected Area or Special Area of Conservation with respect to their qualifying interests.

Aquaculture: The breeding, rearing or keeping of fish or shellfish as legally defined in the Town and Country Planning (Scotland) Act 1997.

**Biodiversity:** The variability among living organisms from all sources including inter alia, terrestrial, marine and other aquatic ecosystems and the ecological complexes of which they form part; this includes diversity within species, between species and of ecosystems.

**Biosecurity:** Measures and procedures to reduce the risk of harm to an environment from a biological source.

Carbon Capture and Storage: The process in which carbon is captured at its emission source and stored.

Carbon Sinks: A natural environment viewed in terms of its ability to remove carbon dioxide from the atmosphere and store it, e.g. a forest.

Coastal Squeeze: The intertidal habitat loss arising due to the high water mark being fixed (e.g. by flood defences) and the low water mark migrating landwards due to sea level rise.

Conservation Areas: Areas of special architectural or historic interest identified by the planning authority. They may be any area, but tend to be the centres of historic settlements.

Controlled Sites: Created by the Protection of Military Remains Act 1986 (as amended). Controlled sites are areas around wrecked military vessels specified in the Protection of Military Remains Act 1986 (Designation of Vessels and Controlled Sites) Order 2012. A licence is required from the Ministry of Defence to access the seabed within the specified area, and to disturb the remains in any way.

**Cumulative Impacts:** Changes to the environment that are caused by an action in combination with other past, present and future human actions.

**Decarbonisation:** The reduction in carbon emissions produced by energy sources.

**DECC:** Department of Energy and Climate Change.

**Developments:** A use or construction that requires a specific form of statutory consent from a competent authority to utilise a defined area. This can include new developments or alterations, extensions or changes in material use to existing developments that require a statutory consent.

**Diadromous Fish:** A species of fish that migrates between fresh and salt water.

**Dredging:** The removal of material from the seabed, for a variety of purposes, including the clearing of channels for navigation, or the extraction of minerals.

**Ecological Integrity:** The abundance and diversity of organisms and processes responsible for ecosystem resilience and biological diversity.

**Ecosystem:** A dynamic interlinked complex of plant, animal and micro-organism communities and their non-living environment interacting as an ecological unit. An ecosystem can range in size, e.g. from the size of an intertidal pool to the size of the Earth's oceans.

Ecosystem Approach: A strategy for the integrated management of land, water and living resources that promotes conservation and sustainable use.

**Ecosystem Services:** Ecosystem services are the benefits provided by ecosystems that contribute to making human life both possible and worth living.

**EMEC:** European Marine Energy Centre, based in Orkney.

Environmental Impact Assessment (EIA): An assessment of a specific development and its impacts on the surrounding environment.

EU Birds Directive: EU Directive 79/409/EEC on the Conservation of Wild Birds, as amended.

EU Habitats Directive: EU Directive 92/43/EEC on the Conservation of Natural Habitats and of Wild Flora and Fauna, as amended.

EU Water Frameworks Directive (WFD): EU Directive 2000/60/EC establishing a framework for community action in the field of water policy.

EU Marine Strategy Framework Directive (MSFD): EU Directive 2008/56/EC on establishing a framework for community action in the field of marine environmental policy, known as the Marine Strategy Framework Directive.

European Protected Species (EPS): Plant and animal species listed under Schedules 2 and 4 of the Habitats Regulations 1994.

Gardens and Designed Landscapes: Defined as "grounds that are consciously laid out for artistic effect", and typically surround large historic country houses.

Geodiversity: The variety of geological environments, phenomena and processes that make those landscapes, rocks, minerals and soils, which, in turn, provide the framework for biodiversity.

Geological Conservation Review Sites: Sites identified by the geological conservation review as providing a special understanding or appreciation of the geological history and Earth science of Britain.

Good Environmental Status (GES): Waters are defined as having good environmental status when they meet the descriptors for GES set out in the Water Framework Directive.

Greenhouse Gases: Gases that contribute to the greenhouse effect by absorbing infrared radiation. Carbon dioxide and chlorofluorocarbons are examples of greenhouse gases.

Heritage Asset: A site with archaeological, architectural, artistic or historic significance.

Historic Marine Protected Areas (HMPAs): Created by the Marine (Scotland) Act 2010 to replace the provisions of the Protection of Wrecks Act 1973. Generally only for territorial waters adjacent to Scotland, but areas above mean high water springs can be included in certain circumstances.

Inshore Waters: Term used generally to describe all waters within 12 nautical miles of the coast.

Intertidal: The coastal area between the mean high water level and the mean low water level.

Intrinsic Value: The value of biodiversity, independent from the benefits it provides to humanity.

Invasive Non-Native Species: Animals or plants that have the ability to spread, causing damage to the environment, the economy, or our health and the way we live. A non-native species is a species, subspecies or lower taxon, introduced outside its natural past or present distribution.

JNCC: Joint Nature Conservation Committee.

KIS-ORCA: Kingfisher Information Service – Offshore Renewables Cable Awareness.

Landscape: The visible features of an area of land, often considered in terms of the aesthetic appeal of the area.

Listed Buildings: Any structure in a planning authority area (above mean low water springs), but are generally those structures which are in use or capable of re-use.

Local Development Plan (LDP): An in-depth land use plan produced by local planning authorities, e.g. Orkney Islands Council and Highland Council.

Local Nature Reserves (LNRs): Protected areas with biological or geological features that are of special local interest.

Marine Licence: A licence for a a 'licensable marine activity' under Part 4 of the Marine (Scotland) Act 2010.

Marine Protected Areas (MPAs): Sites designated in accordance with the Marine (Scotland) Act 2010 and the UK Marine and Coastal Access Act 2009 for the purposes of protecting biodiversity, geodiversity and historical assets. It may also be used in the generic sense as 'marine protected areas' to refer to any designated area that contributes to the MPA network in Scotland's seas.

(UK) Marine Policy Statement: The Marine Policy Statement (MPS) is the framework for preparing marine plans and taking decisions affecting the marine environment.

Marine Spatial Planning: A process to consider multiple users of the sea to minimise conflicts and to ensure that marine ecosystems are adequately protected.

Marine users: The broad range of legitimate users of the marine environment for purposes such as, but not limited to, recreation, fishing, shipping, passenger transport and other economic activities.

Mean High Water Spring: The highest water level that spring tides reach (on average).

Mean Low Water Spring: The lowest water level that the spring tide reaches (on average).

Mitigation: The action of reducing the severity or seriousness of a consequence.

**MOD:** Ministry of Defence.

National Marine Plan: A marine plan that will shape national objectives and policies surrounding Scotland's coastal and marine management.

National Marine Plan interactive (NMPi): An interactive mapping tool produced by Marine Scotland to help with marine planning.

National Scenic Areas (NSAs): Areas of national importance due to their landscape quality.

Natura Sites: An EU-wide network of nature conservation sites (SPAs and SACs) established by EU legislation (EC Directive 92/43/EEC on the Conservation of Natural Habitats and of Wild Flora and Fauna and EC Directive 79/409/EEC on the Conservation of Birds).

Nautical Miles: The unit of length used in marine navigation. One nautical mile is slightly longer than a statute mile, equal to 1.15 statute miles and 1.85 kilometres.

NPF3: National Planning Framework 3.

Ocean Acidification: Ocean acidification refers to a reduction in the pH of the ocean over an extended period of time.

Orkney Local List: Created by Supplementary Guidance: Listed Buildings and the Orkney Local List (Orkney Islands Council, October 2011). Within the Orkney planning authority area (i.e. down to mean low water springs) buildings and structures meeting the criteria set out in this policy are considered to be on the Orkney Local List. This is a non-statutory designation which is a material consideration in the planning process.

OSPAR: The commission which manages work under the OSPAR Convention (Convention for the Protection of the Marine Environment of the North East Atlantic).

Planning Issues and Options Consultation Paper: A document that sets out suggested planning options produced to help support the preparation of the draft pilot Marine Spatial Plan.

Precautionary Principle: An approach to risk management which assumes a given activity is harmful unless there is substantial proof to the contrary.

Priority Marine Features (PMFs): Species and habitats which have been identified as being of conservation importance to Scotland. Most are a subset of species and habitats identified on national, UK or international lists.

Protected Places: Created by the Protection of Military Remains Act 1986 (as amended). Protected places are the sites of all military aircraft which have crashed in service, and certain military vessels named in the Protection of Military Remains Act 1986 (Designation of Vessels and Controlled Sites) Order 2012.

Provisioning Services: Ecosystem services that result in a product used by humans, e.g. food or energy.

Quality of Life: The general well-being of a person or society defined in terms of health and happiness rather than wealth.

Ramsar: Wetlands of international importance designated under the Ramsar convention.

River Basin Management Plans: Plans which set out measures to improve water in rivers, lakes, estuaries, coasts and in groundwater.

Scheduled Ancient Monuments: Currently governed by the Ancient Monuments and Archaeological Areas Act 1979 (as amended) and may be designated at any site of historic or archaeological importance on land or in territorial waters, but are generally archaeological sites which no longer have a practical use.

Seascape: Landscapes with views of the coast or sea and the adjacent marine environment with cultural, historical and archaeological links to each other.

SEPA: Scottish Environmental Protection Agency.

Setting (in relation to historic environment): The way in which the surroundings of a heritage asset contributes to how it is experienced, understood and appreciated.

Significance (in relation to historic environment): The importance of the site in archaeological, architectural, artistic or historic terms.

Sites of Special Scientific Interest (SSSIs): A nationally designated protected area, identified as containing a biological or geological feature of special interest.

**SNH:** Scottish Natural Heritage.

Special Area of Conservation (SACs): Special Areas of Conservation (SACs) are strictly protected sites designated under the EC Habitats Directive (EC Directive 92/43/EEC) designed to help conserve a range of habitats and species.

Special Protection Areas (SPAs): Protected sites classified in accordance with Article 4 of the EC Birds Directive (EC Directive 79/409/EEC) for rare and vulnerable birds.

Strategic Environmental Assessment (SEA): The assessment of plans, programmes and strategies for their environmental impacts, as opposed to assessing individual developments or projects.

Sustainable Development: Development that meets the needs of the current generation without compromising the ability of future generations to meet their needs.

Sustainable Economic Growth: Building a dynamic and growing economy that will provide prosperity and opportunities for all, while respecting the limits of our environment for the sake of future generations.

**Synergies:** The interaction or co-operation of two or more organisations, substances, or other agents to produce a combined effect greater than the sum of their separate effects.

Terrestrial Planning: The term 'terrestrial planning' is used to refer to all elements of the land use planning system and therefore encompasses the National Planning Framework, local development plans, land use plans, and is synonymous with terms such as 'town planning', 'town and country planning', 'land use planning' and 'urban and regional planning'.

UNCLOS: United Nations Convention of the Law of the Sea.

Well-being: The state of being comfortable, healthy and happy.

World Heritage Sites: Created by the UNESCO World Heritage Convention 1972. World Heritage Sites are designated by a committee of UNESCO for their outstanding universal value, as assessed against a range of criteria, both cultural and natural.

## **Annex 1: List of Stakeholders**

This list is updated on a regular basis so the list below may not be exactly the same as the one used at the time of the consultation events. Also, the names of individuals are not listed here. If you wish to be added or removed from the list please send an email to:

PFOWmarinespatialplan@scotland.gsi.gov.uk

#### **Government Bodies**

Civic Aviation Authority

**Defence Estates** 

Defence Infrastructure Organisation

Department of Environment,

Food and Agriculture (Isle of Man)

**Dounreay Site Restoration** 

Health and Safety Executive

Hi Trans

Highlands and Islands Enterprise Orkney

Highlands and Island Enterprise

Highlands and Islands Fire Brigade

Historic Scotland

Joint Nature Conservation Committee

Local Member of Parliament

Marine Scotland

Maritime and Coastguard Agency

Member of Scottish Parliament

National Air Traffic Control (NATS

Safeguarding)

Northern Lighthouse Board

**Nuclear Decommissioning Authority** 

Scotland Transerv

Scottish Water

Scottish Environment Protection Agency

Scottish Natural Heritage

SportScotland

The Crown Estate

The Scottish Government

**Transport Scotland** 

#### **Local Government**

All Elected Members

**Highland Council** 

Orkney Islands Council (Community Council Liaison)

Orkney Islands Council

(including the Harbour Authority)

Shetland Island Council

World Heritage Site Co-ordinator:

Heart of Neolithic Orkney

#### **Business and Industry**

Federation of Small Businesses A & W Sinclair

Fendercare UK Aquamarine Power

Fishermen's Association Limited Aquatera Ltd

Forum Energy Technologies Arch Henderson

**G&A Barnie** Armadale Salmon Fishing

Gills Harbour Ltd Associated Scottish Ports

Gow's Lybster Limited Association of British Ports

**Halton Charters** Association of Salmon Fisheries Board

Hugh Simson (Contractors) Ltd. Association of Scottish Shellfish Growers

International Container Hubs Ltd. (ICHL) Atlantic Salmon Trust

Institute of Fisheries Management Babcock

Institution of Engineers and Shipbuilders Blargoans Ltd

in Scotland **Briggs Marine** 

**Invest Caithness Brimms Tidal Array** 

JGC Engineering & Technical Services Ltd. British Hydropower Association

John O'Groats Ferries **British Ports Association** 

MacRoberts Energy Group **British Trout Association** 

Mainstream Renewable Power Brough Head Wave Farm Ltd

Malakoff Limited C Ris Energy

Marine 5 Caithness and North Sutherland

Marine Current Turbines Regeneration Partnership (CNSRP) Meridian Salmon Farms Ltd

MeyGen Ltd Caithness District Salmon

MM Miller Fisheries Board

Mowat Technical Design Services (MTDS) Caithness Partnership

Narec Caithness Renewables

Caithness Chamber of Commerce

Narec Capital Care Commission

National Grid Chamber of Shipping

Natural Power Cragie Engineering Sales and Services

Navertech **Dunbeath Engineering** NCS Survey Edward Mackay Ltd. (EML)

Ness and Beauly Fisheries Trust

**Energy Hunt** Network Rail **Energy North** 

Newpark Ltd European Marine Energy Centre

Northern District Salmon Fisheries Board **Exodus Group** 

Numax Energy Services Oil and Gas UK

Open Hydro Orcades Marine Orcadian

Wildlife

Orkney Creel Fishermen's Association

Orkney Ferries

Orkney Fisheries Association

Orkney Fishermen's Society

Orkney Renewable Energy Forum

Orkney Renewable Energy Ltd

Orkney Research Centre for Archaeology

(ORCA)

Orkney Shellfish

Orkney Sustainable Fisheries Pager Power

Pelamis Wave Power Pentland Ferries

Pulteneytown People's Project Red7Marine

Res Group/Renewable Energy Systems Ltd

Rivers and Fisheries Trusts of Scotland

(RAFTS)

RWE npower renewables

Salmon and Trout Association

Salmon Net Fishing Association

Scibbilib Consultancy Ltd.

Scotrenewables Tidal Power Ltd

Scottish & Southern Energy Ltd

Scottish Enterprise

Scottish European Green Energy Centre

Scottish Federation of Sea Anglers

Scottish Fishermen's Federation

Scottish Inshore Fisheries Groups

Scottish Pelagic Fishermen's Association

Scottish Power Renewables UK Ltd

Scottish Renewables

Scottish Salmon Producers Organisation

Scottish Sea Angling Conservation Network

Scottish Sea Farms Ltd

Scottish Sea Fisheries

Scottish Surf Federation

Scottish Whitefish Producers Association

Scrabster Harbour Trust

Scrabster Port Services

Sea Generation Ltd

SeaFish

Serco North Link Ferries

SSE Renewables Developments (UK) Ltd

St Margaret's Hope Pier Trust

Subsea 7

Sustainable Inshore Fisheries Trust

Sutherland Partnership

West Sutherland Fisheries Trust

Wind Prospect

Xodus Group

#### **Academic Institutes**

**ICIT Heriot Watt University** 

James Hutton Institute

North Highland College

#### Community, Recreation and **Interest Groups**

All Community Councils (Highland)

All Community Councils (Orkney Islands)

Caithness Archaeological Trust

Caithness Diving Club

Caithness Kayak Club

Clyde Cruising Club

Clyde Forum

**Crofting Commission** 

**Cruising Association** 

**Developing Durness** 

**Environmental Concern Orkney** 

Friends of the Earth (Scotland)

Halladale River Superintendent

Holm Sailing Club

Kirkwall Kayak Club

Moray and North East Inshore

Fisheries Group

National Farmers Union

Orkney Archaeological Trust

Orkney Disability Forum

Orkney Field Club

Orkney Heritage Society

Orkney Islands Sea Angling Association

**Orkney Marinas** 

Orkney Sailing Club

Orkney Sea Kayaking Association

Orkney Skate Trust

Orkney Surf Club

Orkney Tourism Group

Orkney College

Orkney Trout Fishing Association

Pentland Canoe Club

Pentland Firth Yacht Club

Ramblers Scotland

River Naver Superintendent

Royal National Lifeboat Institution Stations

Royal Yachting Association

Royal Yachting Association (Scotland)

Royal Society for the Protection of Birds

Royal Society for the Protection of Birds

(Scotland)

Sail Orkney

Sail Scotland

Scottish Boating Alliance

Scottish Canoe Association

Scottish Environment LINK

Scottish Wildlife Trust

Seakayaking Leisure Group

Stromness Sailing Club

Visit Scotland

Volunteer Action Orkney

Whale and Dolphin Conservation

Wick Harbour Authority

World Wide Fund for Nature (Scotland)

# **Annex 2: Legislation, Policy and Plans**

- The table below sets out the key legislation, policy and plans that have informed the preparation of this Plan. The table does not provide an exhaustive list of all relevant legislation, policies and plans, it aims to identify the key relevant documents.
- 500 The Strategic Environmental Assessment Appendix 1: *Analysis of key environmental objectives* contains an overview of relevant data sources and an analysis of key environmental objectives considered relevant to the Plan.

Table 5: Legislation, Policy and Plans

Legislation/Policy/Plans/ Strategies	Date	Summary
Legislation		
United Nations Convention on the Law of the Sea (UNCLOS)	1973 - 1982	The Law of the Sea Convention defines the rights and responsibilities of nations in their use of the world's oceans, establishing guidelines for businesses, the environment, and the management of marine natural resources.
http://www.un.org/depts/los/convention_agreements/texts/unclos/unclos_e.pdf		
EU Marine Strategy Framework Directive	2008	Sets targets and 11 indicators to achieve Good Environmental Status (GES) of the seas.
http://eur-lex.europa.eu/legal-content/EN/TXT/PDF/?uri=CELEX:32008L0056&from=EN		
EU Marine Spatial Planning Directive	2014	The Directive creates a common framework for marine spatial planning in Europe.
http://eur-lex.europa.eu/le	egal-content/EN/TXT/PDF/?uri=CELI	EX:32014L0089&from=EN
EU Habitats Directive and Habitat Regulations	1992 1994	The Habitats Regulations afford protection to certain habitats and species identified in the Habitats Directive, including those requiring strict protection (European protected species).
http://eur-lex.europa.eu/legal-content/EN/TXT/PDF/?uri=CELEX:01992L0043-20070101&from=EN		
EU Birds Directive	2009	Makes provision for the protection of bird species naturally occurring in the EU.
http://eur-lex.europa.eu/legal-content/EN/TXT/PDF/?uri=CELEX:32009L0147&from=EN		

Water Framework Directive and Water Environment and Water Services (Scotland) Act (WEWS)	2000 2003	The Water Framework Directive was introduced in 2000 to establish systems to manage the water environment, and was		
		transposed into Scots Law in 2003. Implemented through the River Basin Management Plans for Scotland.		
http://eur-lex.europa.eu/resourc	e.html?uri=cellar:5c835afb-2ec6-45 DOC_1&format=PDF	77-bdf8-756d3d694eeb.0004.02/		
http://www.legis	lation.gov.uk/asp/2003/3/pdfs/asp_2	20030003_en.pdf		
Marine & Coastal Access Act	2009	Establishes the requirement for marine policy to be developed at the UK level.		
http://www.legislati	on.gov.uk/ukpga/2009/23/pdfs/ukpg	a_20090023_en.pdf		
Marine (Scotland) Act	2010	Establishes the requirement for a national marine plan and regional marine plans. Makes provision for marine planning partnerships to prepare regional marine plans.		
http://www.legis	lation.gov.uk/asp/2010/5/pdfs/asp_2	20100005_en.pdf		
Scottish Marine Regions Order 2015	2015	This legislation establishes the Scottish Marine Regions boundaries.		
Town and Country Planning (Scotland) Act 1997 as amended by the Planning etc. (Scotland Act 2006)	1997/2006	The main planning law in Scotland is The Town and Country Planning Act (Scotland) 1997 as amended by The Planning etc. (Scotland) Act 2006. From August 3, 2009 the majority of the 2006 Act came into force.		
http://wwv	v.legislation.gov.uk/sdsi/2015/9780	111027004		
http://www.legisl	ation.gov.uk/asp/2006/17/pdfs/asp_	20060017_en.pdf		
Policy/Plans/Strategies				
UK Marine Policy Statement	2011	Framework for preparing marine plans and taking decisions affecting the marine environment.		
https://www.gov.uk/government/uploads/system/uploads/attachment_data/file/69322/pb3654-marine-policy-statement-110316.pdf				
Scotland's National Marine Plan	2015	Sets out national objectives and policies to support the sustainable development of Scotland's seas.		
http://www.gov.scot/Publications/2015/03/6517				
National Planning Framework 3	2014	Scotland's Third National Planning Framework, the spatial expression of the Government Economic Strategy, sets out a long-term vision for development and investment across Scotland over the next 20 to 30 years.		
http://www.gov.scot/Resource/0045/00453683.pdf				

Coefficie Diamina Deliana	2044	Control Diameiro Delino (CDD) in		
Scottish Planning Policy	2014	Scottish Planning Policy (SPP) is a statement of Scottish Government policy on how nationally important land use planning matters should be addressed across the country.		
http://www.gov.scot/Resource/0045/00453827.pdf				
The Government Economic Strategy	2011	The Scottish Government Economic Strategy aims to make Scotland a more successful country, with opportunities for all to flourish, through increasing sustainable economic growth.		
http://wwv	v.gov.scot/Resource/Doc/202993/00	054092.pdf		
Scottish Historic Environment Policy	2011	The Scottish Historic Environment Policy (SHEP) document sets out Scottish Ministers' policies for the historic environment, provides greater policy direction for Historic Scotland and provides a framework that informs the day-to-day work of a range of organisations that have a role and interest in managing the historic environment.		
National Renewables Infrastructure Plan (N-RIP)	2010	The purpose of the National Renewables Infrastructure Plan (N-RIP) is to support the development of a globally competitive offshore renewables industry based in Scotland.		
	e.com/~/media/SE/Resources/Docu orts/National-renewables-infrastru			
Draft Sectoral Marine Plans for Offshore Wind, Wave and Tidal Energy in Scottish Waters	2013	The Draft Sectoral Marine Plans for Offshore Wind, Wave and Tidal Energy in Scottish Waters represent Scottish Ministers' proposed spatial policy for the development of commercial scale offshore renewable energy at a national and regional level.		
http://w	http://www.gov.scot/Resource/0042/00428241.pdf			
Wind, wave and tidal regional locational guidance	Ongoing	Regional Locational Guidance (RLG) for offshore renewable energy has been developed and will sit within the wider marine planning structure being developed by Marine Scotland.  This guidance will contain information in relation to the options for future offshore wind, wave and tidal energy emerging from the Sectoral Marine Planning process.		
http://www.gov.scot/Topics/marine/marineenergy/Planning/windrlg				
http://www.gov.scot/Topics/marine/marineenergy/Planning/waverlg				
http://www.gov.scot/Topics/marine/marineenergy/Planning/tidalrlg				

Pentland Firth and Orkney Waters Marine Spatial Plan Framework and Regional Locational Guidance for Marine Renewable Energy	2011	Sets out a high level framework for taking forward a pilot Marine Spatial Plan for Pentland Firth and Orkney Waters and identifies the categories of information required to underpin the Plan.		
http://wwv	v.gov.scot/Resource/Doc/295194/01	15355.pdf		
Modern Trust Ports for Scotland: Guidance for Good Governance	2012	This guidance seeks to cover issues of importance to Scotland and its trust ports which vary considerably in size and operation both within Scotland and from counterparts in England and Wales.		
http://www.transportgov.scot/s	ites/default/files/documents/rrd_rep j249946.pdf	orts/uploaded_reports/j249946/		
Working together for the Highlands: The Programme of The Highland Council 2012–2017	2012	Programme sets out the Council's priorities for 2012-2017.		
http://www.slcvo.org.	uk/Downloads/News/Programmefor	theCouncil201217.pdf		
Orkney Islands Council, Council Plan 2013–2018	2013	The Council Plan sets out the Council's priorities for 2013-2018.		
http://www.orkney.gov	v.uk/Files/Council/Council-Plans/Ou	ır_Plan_2013-2018.pdf		
Highland-wide Local Development Plan	2012	The Plan sets out the overarching vision statement, spatial strategy and general planning policies for the whole of the Highland Council area, except the area covered by the Cairngorms National Park Local Plan.		
http://www.highland.gov.uk/dov	wnload/downloads/id/1505/highland			
Caithness Local Plan	2002 (As continued in force, April 2012)	The Plans sets out land use planning strategy and policies for Caithness.		
http://www.highland	.gov.uk/downloads/download/262/l	ocal_plan-caithness		
Sutherland Local Plan	2010 (As continued in force, April 2012)	The Plans sets out land use planning strategy and policies for Sutherland.		
http://www.highland.gov.uk/info/178/local_and_statutory_development_plans/400/sutherland_local_plan				
Orkney Local Development Plan (Adopted April 2014)	2014	The Plan sets out the vision statement, spatial strategy and general land use planning policies for Orkney.		
http://www.orkney.gov.uk/Service-Directory/O/Orkney-Local-Development-Plan.htm				
Orkney and Shetland Area Management Plan	2009–15	The plan aims to maintain and improve the ecological status of the rivers, lochs, estuaries, coastal waters and groundwater areas in Orkney and Shetland.		
	r_basin_planning/area_advisory_gr 0-4ba2-988d-d4ca5ba1d164&versio			

North Highland Area Management Plan	2010–15	The plan aims to maintain and improve the ecological status of the rivers, lochs, estuaries, coastal waters and groundwater areas in North Highland.		
	r_basin_planning/area_advisory_gr )4-470f-b2e3-1345e4090f4d&version			
Draft Highland Biodiversity Action Plan	2015–2020	Action plans to support the conservation of biodiversity in across Highland, Caithness and Sutherland.		
Caithness Biodiversity Action Plan	2003	Guillellailu.		
Sutherland Biodiversity Action Plan	2003			
http://www.highlandbiodiversity.c	com/userfiles/file/acion-plans/hbap_ Nov-14.pdf	review/HBAP_consultative-draft-		
http://www.highlandl	biodiversity.com/userfiles/file/acion	-plans/caithness.pdf		
http://www.highlandbiodiversity.com/userfiles/file/acion-plans/sutherland.pdf				
Orkney Local Biodiversity Action Plan	2013-2016	Action plan to support the conservation of biodiversity in Orkney.		
http://www.orkney.gov.uk/F	iles/Planning/Biodiversity/Orkney_	LBAP_with_appendices.pdf		
Highland Local Transport Strategy	2010	The Local Transport Strategy sets the direction for transport in the Highlands at a local level for 2011/12, 2012/13 and 2013/14.		
http://www.highland.gov.uk/dov	vnload/downloads/id/762/highland_ document	local_transport_strategy_draft_		
Orkney Local Transport Strategy	2007	The Local Transport Strategy is a framework for how the Council intends to deliver on its own and national transport objectives at a local level, and it also includes an action plan detailing how the Council's challenges will be met and opportunities achieved.		
http://www.orkney.go	v.uk/Files/Transport/Local%20Trans	sport%20Strategy.pdf		



© Crown copyright 2015

ISBN: 978-1-78544-133-2

This document is also available on The Scottish Government website: www.gov.scot

Produced for The Scottish Government by APS Group Scotland, 21 Tennant Street, Edinburgh EH6 5NA PPDAS45226 (05/15)